

Technical Advisory Committee (TAC) Meeting

Marion County – Green Clover Hall 319 SE 26th Terrace, Ocala, FL 34470

> September 13, 2022 3:30 PM

AGENDA

- 1. CALL TO ORDER AND ROLL CALL
- 2. PROOF OF PUBLICATION
- 3. ACTION ITEMS
 - A. Fiscal Years (FY) 2023 to 2027 Transportation Improvement

 Program (TIP) Amendment (Page 3)

 Staff will present an amendment to the TIP to include two new projects.
- 4. PRESENTATIONS
 - **A.** 2045 Long Range Transportation Plan (LRTP) Update (Page 220) Staff will present an amendment to the 2045 LRTP and public process.
 - **B.** SunTran Transit Development Plan (TDP) Update (Page 271) A presentation by SunTran Management and Staff on the TDP.
- 5. CONSENT AGENDA
 - A. August 9, 2022 Meeting Minutes (Page 299)
- 6. COMMENTS BY FDOT
 - A. Construction Report Update (Page 322)
- 7. COMMENTS BY TPO STAFF
 - A. Commitment to Zero Safety Action Plan Update (Page 325)
- 8. COMMENTS BY TAC MEMBERS
- 9. PUBLIC COMMENT (Limited to 2 minutes)
- 10. ADJOURNMENT

All meetings are open to the public, the TPO does not discriminate on the basis of race, color, national origin, sex, age, religion, disability and family status. Anyone requiring special assistance under the Americans with Disabilities Act (ADA), or requiring language assistance (free of charge) should contact Liz Mitchell, Title VI/Nondiscrimination Coordinator at (352) 438-2634 or liz.mitchell@marioncountyfl.org forty-eight (48) hours in advance, so proper accommodations can be made.

Pursuant to Chapter 286.0105, Florida Statutes, please be advised that if any person wishes to appeal any decision made by the Board with respect to any matter considered at the above meeting, they will need a record of the proceedings, and that, for such purpose, they may need to ensure that a verbatim record of the proceedings is made, which record includes the testimony and evidence upon which the appeal is to be based.

<u>The next regular meeting of the Technical Advisory Committee meeting will be held on November 8, 2022</u>



TO: Committee Members

FROM: Rob Balmes, Director

RE: Amendment #2 of FY 2023 to 2027

Transportation Improvement Program (TIP)

Summary

Per the request of the Florida Department of Transportation (FDOT), two projects are proposed to be amended to the Fiscal Years (FY) 2023 to 2027 Transportation Improvement Program (TIP), pending approval of an amendment to the 2045 Long Range Transportation Plan (LRTP) at the TPO Board meeting on September 27, 2022. The projects may be found on the following pages of this memo.

FM# 435547-3: NW 44th Avenue Extension from SR 40 to NW 11th Street

- Total: \$9,000,000
- Funds to be added to FY 2023
- Construction funds (CST) for roadway extension project

FM# 450918-1: Dunnellon Trail from River View to Rainbow River Bridge

- Total: \$2,537,000
- Funds to be added to FY 2023
- Preliminary Engineering (PE) and CST funds for the trail project

Attachment(s)

- FDOT TIP Amendment Request
- TIP Proposed Amended Project Pages
- FY 2023 to 2027 TIP document

Recommendation(s)

TPO staff is requesting your review and approval. If you have any questions regarding the proposed TIP amendments, please contact me at 438-2631.



RON DESANTIS GOVERNOR 605 Suwannee Street Tallahassee, FL 32399-0450 JARED W. PERDUE, P.E. SECRETARY

August 1, 2022

Mr. Robert Balmes, AICP, CTP, Executive Director Ocala-Marion Transportation Planning Organization (TPO) 2710 E Silver Springs Blvd Ocala, FL 34470

RE: Request to Amend 2045 Long Range Transportation Plan (LRTP)

Dear Mr. Balmes:

The purpose of this letter is to request Ocala Marion TPO amend the 2045 LRTP. Projects #435547-3 and #450918-1 have been programmed in Fiscal Year (FY) 2023 in Florida Department of Transportation (FDOT) District Five's, Five-Year Work Program. These projects received funding through an appropriation of Florida Legislature during the 2022 session and will need to be included in the Cost Feasible Plan (CFP) of the LRTP. Please use the following project information to amend the LRTP:

FM#	Project	Project	Length	Phase	Fund	Amount	Time
	Description	Limits			Source		Band
435547-3	NW 44 th	SR 40 to	.8 miles	CST	GR23	\$8,000,000	2021-
	Avenue	NW 11 th			LF	\$1,000,000	2025
	Extension	Street					
450918-1	Dunnellon	River	.815	PE	GR23	\$ 375,000	2021-
	Trail	View to	miles	CST		\$2,162,000	2025
		Rainbow					
		River					
		Bridge					

As always, feel free to contact the Liaison Group at D5-MPOLiaisons@dot.state.fl.us if you would like to discuss further.

Sincerely,

Anna Taylor

Anna Taylor Government Liaison Administrator

FDOT District Five

c: Kellie Smith, FDOT

Katherine Alexander-Corbin, FDOT

Project: NW 44th Street from SR 40 to NW 11th Street

Project Type: New Road Construction

FM Number: 4355473

Lead Agency: City of Ocala

Length: 0.80 miles

LRTP (Page #): Goal 2, Objective 2.1; Objective

2.3; Goal 3, Objective 3.2 (14);



Description:

Construction of a new four-lane roadway connection from SR 40 to NW 11th Street.

Prior <2023: Future >2027: Total Project Cost:

\$0 \$9,000,000

Phase	Fund Category	Funding Source	2023	2024	2025	2026	2027	Total
CST	GR 23	State	\$8,000,000	\$0	\$0	\$0	\$0	\$8,000,000
CST	LF	Local	\$1,000,000	\$0	\$0	\$0	\$0	\$1,000,000
Total:			\$9,000,000	\$0	\$0	\$0	\$0	\$9,000,000

Project: Dunnellon Trail from River View to Rainbow River Bridge

Project Type: Bike Path/Trail

FM Number: 4509181

Lead Agency: Marion County

Length: 0.82 miles

LRTP (Page #): Goal 1, Objectives 1.2, 1.4 (13);

Goal 3, Objective 3.2 (14)



Description:

Construction of a multi-use trail and safety barrier separation on CR 484 (Pennsylvania Avenue) in the City of Dunnellon.

Prior <2023: Future >2027: Total Project Cost:

\$0 \$0,537,000

Phase	Fund Category	Funding Source	2023	2024	2025	2026	2027	Total
PE	GR23	State	\$375,000	\$0	\$0	\$0	\$0	\$375,000
CST	GR23	State	\$2,162,000	\$0	\$0	\$0	\$0	\$2,162,000
Total:			\$2,537,000	\$0	\$0	\$0	\$0	\$2,537,000



Website: Ocalamariontpo.org

Transportation Improvement Program

Fiscal Years 2023 to 2027



Adopted June 28, 2022

Amendment 1: August 23, 2022 Amendment 2: September 27, 2022















This document was prepared with financial assistance from the Federal Highway Administration and the Federal Transit Administration of the U.S. Department of Transportation through the Florida Department of Transportation.

Resolution No. 22-12

RESOLUTION OF THE OCALA/MARION COUNTY TRANSPORTATION PLANNING ORGANIZATION (TPO) TRANSPORTATION IMPROVEMENTPROGRAM (TIP) FOR FISCAL YEAR 2023 to 2027

WHEREAS, the Ocala/Marion County Transportation Planning Organization, designated by the Governor of the State of Florida as the body responsible for the urban transportation planning process for the Ocala/Marion County area; and

WHEREAS, Title 23 U.S.C 134(j), 23 CFR Section 450.326 and Florida Statute 339.175(8) require each Metropolitan/Transportation Planning Organization to annually submit a Transportation Improvement Program; and

WHEREAS, a Transportation Improvement Program is defined as "a staged, multi-year, intermodal program of transportation projects which is consistent with the metropolitan (long-range) transportation plan [23 CFR 450.104].

WHEREAS the TPO Board has authorized the TPO Director to perform revisions and amendments to plans, programs, and documents approved by the TPO, when such action is needed to obtain state or federal approval within a constrained timeframe. The authorization includes the following tenets:

- (i) The TPO Director shall include any such revision or amendment on the agenda of the next regularly scheduled meeting for ratification by TPO Board;
- (ii) No revision or amendment performed by the TPO Director shall substantially modify any plans, programs, or document approved by the TPO Board or result in the need to conduct a public hearing regarding such revision or amendment.

NOW THEREFORE BE IT RESOLVED that the Ocala/Marion County Transportation Planning Organization endorses the amendment of Transportation Improvement Program for FY 2023 to 2027.

CERTIFICATE

The undersigned duly qualified and acting Chair of the Ocala/Marion County Transportation Planning Organization hereby certifies that the foregoing is a true and correct copy of a Resolution adopted at a legally convened meeting of the Ocala/Marion County Transportation Planning Organization held on this 23rd day of August 2022.

By:

re Bethea Sr., Chair

Attest

Róbert Balmes, TPO Director

Ocala Marion Transportation Planning Organization (TPO)

Governing Board Members

Councilmember Ire Bethea Sr., City of Ocala District 2, Chair Commissioner Craig Curry, Marion County District 1, Vice-Chair

Commissioner Kathy Bryant, Marion County District 2
Councilmember Kristen Dreyer, City of Ocala District 4
Commissioner Jeff Gold, Marion County District 3
Mayor Kent Guinn, City of Ocala
Councilmember James Hilty, City of Ocala District 5
Commissioner Ronald Livsey, City of Belleview Seat 3
Councilmember Barry Mansfield, City of Ocala District 1
Commissioner Michelle Stone, Marion County District 5
Mayor Bill White, City of Dunnellon
Commissioner Carl Zalak III, Marion County District 4
John E. Tyler, P.E., FDOT District Five Secretary, Non-Voting

Mission

To plan for a future transportation system that is safe and accessible for the residents and visitors of our community.

Vision

A transportation system that supports growth, mobility and safety through leadership and planning.

www.ocalamariontpo.org

2710 East Silver Springs Boulevard, Ocala, FL 34470 352-438-2630

The Ocala Marion Transportation Planning Organization (TPO) is committed to ensuring that no person is excluded from the transportation planning process and welcomes input from all interested parties, regardless of background, income level or cultural identity. The TPO does not tolerate discrimination in any of its programs, services, activities or employment practices. Pursuant to Title VI of the Civil Rights Act of 1964, as amended, Section 504 of the Rehabilitation Act of 1973, the Americans with Disabilities Act of 1990 (ADA), the Age Discrimination Act of 1975, Executive Order 13898 (Environmental Justice) and 13166 (Limited English Proficiency), and other federal and state authorities. The TPO will not exclude from participation in, deny the benefits of, or subject to discrimination, anyone on the grounds of race, color, national origin, sex, age, disability, religion, income or family status. The TPO welcomes and actively seeks input from the public, to help guide decisions and establish a vision that encompasses all area communities and ensure that no one person(s) or segment(s) of the population bears a disproportionate share of adverse impacts. Persons wishing to express their may do so by contacting the TPO.

TABLE OF CONTENTS

1. INTRODUCTION	5
Purpose	5
TPO Planning Area	6
Development of the TIP	7
Joint Certification	8
Consistency with Other Plans	8
TIP Revisions	10
Transportation Disadvantaged	11
Efficient Transportation Decision Making	11
2. PERFORMANCE MANAGEMENT	12
Performance Based Planning	12
Performance Measures and Targets	13
3. FINANCIAL PLAN	20
4. PROJECT PRIORITIZATION PROCESS	24
Overview	24
Methodology	24
Project Ranking	24
5. PROJECTS	27
Overview	27
TIP Online Interactive Map	29
Performance Management and TIP Projects	29
TIP Project Summary Pages	31
Interstate 75 (I-75) Projects	32
U.S. Route (U.S.) Projects	38
State and Local Projects	47
Bicycle and Pedestrian Projects	65
Aviation (Airport) Projects	72
Transit, Funding and Grants	82
ITS and Maintenance Projects	89
APPENDIX	
APPENDIX A: List of Figures	A-1
APPENDIX B: List of Federally Obligagted Projects	B-1
APPENDIX C: National Highway System (NHS) and Strategic Intermodal System (SIS)	C-1
APPENDIX D: Transportation Performance Management Fact Sheets	D-1
APPENDIX E: Public Notice Records	E-1
APPENDIX F: Public and Partner Comments	F-1
APPENDIX G: Glossary of Terms and Acronyms	G-1
APPENDIX H: Project Changes from Prior TIP	H-1
APPENDIX I: List of Projects in 2045 LRTP	I-1
APPENDIX J: FDOT TIP Project Detailed Report	J-1
APPENDIX K: Roll Forward Amendment Report	K-1

1. INTRODUCTION

Purpose

The Ocala/Marion County Transportation Planning Organization (Ocala Marion TPO) is the federally designated Metropolitan Planning Organization (MPO) for Marion County, Florida and is responsible for developing the Transportation Improvement Program (TIP). The Fiscal Years (FY) 2023 to 2027 TIP is a five-year schedule of transportation projects to be implemented by government agencies within the Metropolitan Planning Area (MPA) of Marion County. The TIP documents the anticipated timing and cost of transportation improvements funded by federal, state and local sources and is developed on an annual basis (23 C.F.R. 450.326(a)). The types of projects in the TIP include all modes of transportation, such as roadway construction, operations, maintenance, repaving, bicycle and pedestrian, transit and aviation.

As stated in the Federal Highway and Transit Acts of 1962 and 1964, each urbanized area over 50,000 people must have a continuing, cooperative and comprehensive transportation process. This process, also known as the "3C" planning process, is reflected in the TIP, in conjunction with the Long-Range Transportation Plan (LRTP). The 2045 LRTP, which is also developed by the TPO, outlines the Ocala/Marion County transportation vision and goals 20 years into the future. The TIP outlines the short-term "action steps" necessary for achieving the long-term vision by programming specific transportation improvements.

Fiscal Constraint

Transportation projects contained in the TIP are financially feasible and located within the designated planning area. As a condition of receiving federal project funding, the TIP must list all highway and public transportation projects proposed for funding under Title 23 United States Code (23 U.S.C.) (highways) and 49 U.S.C. (transit). The TIP must also contain state and locally funded regionally significant transportation projects regardless of funding source. For a project to be considered financially feasible, the anticipated cost must not exceed anticipated revenue.

Consistency

All projects in the TIP are supported and documented in the 2045 LRTP. The TIP is also used to coordinate transportation projects between local, state and federal agencies, thereby ensuring the efficient use of transportation funding to Marion County. In summary, the TIP serves as the budget for carrying out the LRTP in five-year increments, and must be fully consistent.

A list of the most current Annually Federally Obligated projects is provided in **Appendix B.** The Obligation list is a continuation of projects in the prior TIP, and in some cases started in previous TIPs (23 CFR 450.334). The Obligated list will be updated and amended in September 2022.

TPO Planning Area

The Ocala Marion TPO is a federally-mandated public agency responsible for the planning and implementation of several modes of transportation, including highway, transit, freight, bicycle, pedestrian and paratransit. The TPO serves the cities of Belleview, Dunnellon, Ocala and Marion County. The TPO was established in 1981 after the 1980 Census determined the urbanized area of Ocala exceeded a threshold of 50,000 people. Due to rapid population growth in the 1980s, the planning boundaries of the entire county were added. Figure 1 illustrates TPO planning area which includes all of Marion County and the cities of Belleview, Dunnellon and Ocala.

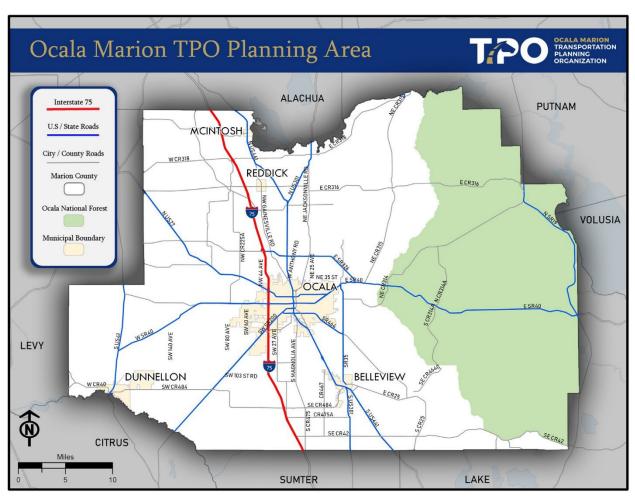


Figure 1: Map of TPO Planning Area

Development of the TIP

Public and local government involvement for the development of the TIP is accomplished through regularly scheduled meetings of the TPO's Technical Advisory Committee (TAC) and Citizens Advisory Committee (CAC) and the TPO Board. The TPO strives to also engage both citizens and stakeholders to assist in the development of the TIP. The TPO seeks public input for a minimum of thirty (30) days once the Draft TIP document is publicly noticed, in accordance with 23 Code of Federal Regulation 23 C.F.R. 450.326(b). A Glossary of Terms and Acronyms used in the TIP and other TPO documents is contained in **Appendix G**.

TPO Boards and Committees

The TPO submits a draft TIP for review and feedback to the TPO's TAC and CAC. These boards/committees are composed of members who represent a variety of government organizations and stakeholders, which include the Cities of Belleview, Dunnellon, and Ocala; the Marion County School Board; the Marion County Engineering, Planning, and Tourism Departments; SunTran; the Florida Department of Transportation (FDOT); the Florida Department of Environmental Protection; and citizens of Marion County, including persons who are considered transportation disadvantaged.

The TPO also submits a draft TIP to the TPO Board for review and to receive feedback. The TPO then addresses the recommendations provided by the Board and Committees, in addition to public input, in developing the final version of the TIP. The final version of the TIP is then presented to the TPO Board for adoption in May or June of each year. In 2022, TPO staff presented the draft TIP to the TAC and CAC on May 10th and June 14th, the TPO Board on May 24th and June 28th.

Public Involvement

In addition to meeting federal regulations, the TIP was developed in accordance with the TPO's Public Participation Plan (PPP) (https://ocalamariontpo.org/plans-and-programs/public-participation-plan-ppp). The public was provided the opportunity to comment on the draft TIP at the aforementioned TAC, CAC and TPO Board meetings. The TAC and CAC meetings were held virtually and in person and therefore were also accessible to those with internet access. The TPO Board meetings were held both virtually and in-person. Advance public notices were provided for all committee and board meetings per Florida Sunshine Law and the TPO's PPP. The TPO sought input from the public and other stakeholders by posting on its website, social media pages (Facebook, Twitter) and sending e-blast notifications. Beginning on May 4th, a legal notice of the draft version of the TIP was advertised in the Ocala Star Banner. The public comment period for the TIP began on May 3, 2022 and concluded on June 28, 2022. A copy of the public notice can be found in **Appendix E** and a list of public comments, including the TPO's response to each

comment, can be found in **Appendix F**. On May 3rd, the TPO sent the Draft TIP for review and comment to the following agencies: Federal Transit Administration, Federal Highway Administration, U.S. Forest Service, Florida Department of Transportation, Department of Economic Opportunity, Florida Commission for the Transportation Disadvantaged and the St. Johns River Water Management District.

Formal responses are provided to each citizen comment submitted to the TPO by email, mail or phone. Citizens are provided a formal response by the TPO and made aware how their public comment is documented, and how it may be addressed if related to a specific project(s) in the current TIP. In cases where further follow up is required, such seeking project background information, additional contact is made with the citizen by the TPO. All citizen, TPO committee, TPO Board and partner agency comments and corresponding TPO responses are summarized in **Appendix F**.

Joint Certification

The most recent joint certification between the Ocala Marion TPO and FDOT was completed on March 22, 2022 through action by the TPO Board. FDOT certified the TPO's transportation planning process for Fiscal Year 2022. The next certification review will occur from February to March of 2023.

Consistency with Other Plans

The projects and project phases listed in the FY 2023 to 2027 TIP are consistent with the local public transit development plan (SunTran), aviation, and the approved local government comprehensive plans for governments within the TPO's MPA [s.339.175(8)(c)(7), F.S.]. The TIP is consistent with the Ocala Marion TPO's 2045 LRTP, Florida Transportation Plan (FTP), Strategic Intermodal System (SIS) Policy Plan, Strategic Highway Safety Plan (SHSP), Freight Mobility and Trade Plan (FMTP), Transportation Asset Management Plan (TAMP), TPO Congestion Management Process (CMP) and SunTran Transportation Development Plan (TDP).

2045 Long Range Transportation Plan (LRTP)

In addition to documenting Marion County's long- term vision and goals for transportation, the 2045 LRTP includes a Needs Assessment and a Cost Feasible Plan. These two sections detail the specific projects to fulfill the County's long-term vision and goals. In order to remain current with the changing needs of Marion County, the Ocala Marion TPO updates the LRTP every five years. The 2045 LRTP was adopted by the TPO Board on November 24, 2020. A list of TIP projects referenced in the 2045 LRTP can be found in **Appendix I**. (https://ocalamariontpo.org/plans-and-programs/long-range-transportation-plan-lrtp).

Florida Transportation Plan (FTP)

The Florida Transportation Plan (FTP) serves as the state's long-range transportation vision and policy plan. The FTP focuses on ways to improve safety, provide a more efficient transportation system, meet the needs of a changing population, create a more competitive economy, enhance the overall quality of life and environment, increase access to transit and address emerging technologies. (http://floridatransportationplan.com)

Strategic Intermodal System (SIS) 2022 Policy Plan

The Strategic Intermodal System (SIS) 2022 Policy Plan establishes the policy framework for planning and managing Florida's Strategic Intermodal System, a network of transportation facilities that serves as the state's highest priority for transportation capacity investments. The Governor and Legislature established the SIS in 2003 to focus state resources on facilities most significant for promoting the state's economic competitiveness, including interregional, interstate and international travel. The SIS is the primary tool for implementing the Florida Transportation Plan (FTP). A map of the SIS can be found in **Appendix C**. Additionally, TIP projects supporting the SIS are noted in the individual project pages (SIS Project).

(https://www.fdot.gov/planning/sis/default.shtm)

Florida's Strategic Highway Safety Plan (SHSP)

The Florida's 2021 to 2025 Strategic Highway Safety Plan (SHSP) was adopted in March 2021. This is an update to the prior plan, and was completed in coordination with all 27 Florida MPO/TPO's. Florida's SHSP outlines a focus on safety programs to reduce crashes, serious injuries and fatalities to achieve zero traffic deaths and serious injuries. A set of 12 emphasis areas organized into three categories (Roadways, Road Users, User Behavior) provide the foundation for improving safety. (https://www.fdot.gov/safety/shsp/shsp.shtm)

Freight Mobility and Trade Plan (FMTP)

FDOT's Freight Mobility and Trade Plan (FMTP) defines policies and investments that will enhance Florida's economic development efforts into the future. The FMTP's Investment Element is specifically intended to identify freight needs, identify criteria for state investments in freight, and prioritize freight investments across modes. FDOT updated the FMTP in spring 2020. (https://www.fdot.gov/rail/plandevel/freight-mobility-and-trade-plan)

Transportation Asset Management Plan (TAMP)

The Transportation Asset Management Plan (TAMP) outlines the process for effectively operating, maintaining, and improving physical transportation assets within Florida. The plan also provides detailed information, such as the department's assets, asset management strategies, and long-term expenditure forecasts to inform decision-making at both the State and Local levels.

Congestion Management Plan (CMP)

Maintenance of a Congestion Management Process (CMP) is required for all TPOs under Florida Statute (F.S.) [339.175 (6)(c)1]. Guidance from the Final Rule on the CMP states the intent of the process is to, "address congestion management through a process that provides for safe and effective integrated management and operation of the multimodal transportation system".

The Ocala Marion TPO has developed the CMP to improve traffic operations and safety through the use of either strategies that reduce travel demand or the implementation of operational improvements. Recommendations in the CMP typically support improved travel conditions through the implementation of low cost improvements or strategies that can be implemented in a relatively short time frame (5-10 years) compared to traditional capacity improvements, such as adding travel lanes, which can be more time- consuming and expensive.

The TPO completed a major update to the CMP in 2021, including policies and procedures and state of system elements. The CMP update serves two purposes: to meet state statutes and help with prioritizing project needs, and to also meet federal requirements if the TPO becomes a Transportation Management Area (TMA) as a result of the 2020 Census. A TPO is considered a TMA when their urbanized area population exceeds 200,000. Completing an update to the CMP will keep the TPO in compliance with both state statute and federal requirements. (https://ocalamariontpo.org/congestion-management-process-cmp)

Transit Development Plan (TDP)

The Transit Development Plan (TDP) represents the vision for public transportation in Marion County for a 10-year horizon. A TDP is updated by SunTran every five years to ensure transit services offered meet the mobility needs of local communities. Specifically, the TDP details SunTran's transit and mobility needs, cost and revenue projections, and community transit goals, objectives, and policies in Marion County. SunTran is completing a major TDP update in 2022.

TIP Revisions

Revisions to the TIP may be required following approval of the document by the TPO Board and State and Federal agencies. Revisions to the TIP are required when projects are changed, added or deleted. TIP Amendments require TPO Board action and opportunity for public comment. TIP modifications to not require TPO Board action or public comment (23 C.F.R. 450.104). As summarized in the FDOT MPO Management Handbook, there are four types of TIP revisions.

TIP Modification

A TIP modification includes minor changes such as to project phase costs, funding sources and project initiation dates. TIP Modifications are less than 20 percent and \$2 million.

TIP Amendment

A TIP amendment involves major changes to project such as a deletion, addition, project cost increase (over 20 percent and \$2 million), design concept or project scope.

Roll Forward Amendment

Projects programmed in the prior TIP that were not authorized by the end of the state fiscal year (June 30) may be authorized between July 1 and September 30, and included in an annual Roll-Forward TIP report to be amended in the new TIP. The Roll Forward amendment process must occur prior to the start of the federal fiscal year, which is October 1. The TPO Board adopts Roll Forward TIP Amendment each year.

Administrative TIP Amendment

Projects that are added to year one of the FDOT Tentative Work Program will not be recognized by FHWA until their fiscal year on October 1. Administrative amendments are permitted between the state fiscal year period of July 1 to September 30 to fill the gap until the federal fiscal year begins on October 1.

Transportation Disadvantaged

The Transportation Disadvantaged (TD) program is a statewide program that provides vital transportation to medical appointments, employment, educational and other life sustaining services. Persons eligible for TD services include those with a mental or physical disability, income level at or below 150% of the Federal Poverty Guideline or age 60+ or <16 years old.

In Marion County, TD transportation services are provided by Marion Transit. As a result of the overlap between the TD service area and the TPO service area, TD projects and funding are included in the TIP. Therefore, the TIP is developed in conjunction with Marion Transit, which also serves as the Community Transportation Coordinator (CTC) for Marion County.

Efficient Transportation Decision Making

Efficient Transportation Decision Making (ETDM) is a process used by FDOT to incorporate environmental, physical, cultural and community resource considerations into transportation planning to inform project delivery. FDOT screens some of the projects in the TIP through the ETDM process. Public information for these projects is available at: https://etdmpub.flaetat.org/est.

2. PERFORMANCE MANAGEMENT

Performance Based Planning

In order to develop a standardized process for monitoring the effectiveness of transportation investments across the country, the Federal government passed the Moving Ahead for Progress in the 21st Century Act (MAP-21). MAP-21 was enacted in 2012 by Congress to establish a framework to link performance management and decision-making for federally-funded transportation investments. MAP-21, which was supplemented by the FAST Act in 2015, requires the State Department of Transportations (DOTs) and TPOs/MPOs to conduct performance-based planning. The objective of performance-based planning is to invest resources in projects that help achieve the following seven national goals (23 CFR 490 or [23 USC 150(b)]):

1- Safety

To achieve a significant reduction in traffic fatalities and serious injuries on all public roads

2- Infrastructure Condition

To maintain the highway infrastructure asset system in a state of good repair

3- Congestion Reduction

To achieve a significant reduction in congestion on the National Highway System

4- System Reliability

To improve the efficiency of the surface transportation system

5- Freight Movement and Economic Vitality

To improve the national freight network, strengthen the ability of rural communities to access national and international trade markets, and support regional economic development

6- Environmental Sustainability

To enhance the performance of the transportation system while protecting and enhancing the natural environment

7- Reduced Project Delivery Delays

To reduce project costs, promote jobs and the economy, and expedite the movement of people and goods by accelerating project completion through eliminating delays in the project development and delivery process, including reducing regulatory burdens and improving agencies' work practices.

Performance-based planning utilizes performance measures and performance targets to ensure the most efficient investment of transportation funds by increasing accountability, providing transparency, and linking investment decisions to key outcomes.

Performance Measures and Targets

The Federal Transit Administration (FTA) and Federal Highway Administration (FHWA) have created highway and transit performance measures and requirements for State DOTs, TPOs/MPOs and transit operators to establish and report performance targets for each performance measure. Performance measures are quantitative criteria used to evaluate progress of the seven national goals. In order to determine the amount of progress made for each performance measure, the aforementioned agencies and organizations must establish baseline data and performance targets; benchmarks used to determine whether transportation investments make progress in achieving national goals and performance measures.

Once each State DOT develops its own performance targets for each performance measure, TPOs/MPOs are provided the option to either adopt state and/or transit agency targets, or develop their own targets. Appendix D provides Transportation Performance Management Fact Sheets published by FDOT in April 2022.



Safety



Pavement and Bridge Condition



System Performance



Transit Asset Management and Transit Safety



Safety

In March 2016, the FHWA published the Highway Safety Improvement Program (HSIP) and Safety Performance Management (Safety PM) Measures Final Rule (PM1), effective April 14, 2016. The Safety PM Final Rule established safety performance measures to assess serious injuries and fatalities on all public roadways and carry out the HSIP. Additionally, the Safety PM Finals Rule established a process for both State DOTs and TPOs to develop and report their safety targets and for FHWA to assess whether State DOTs have met, or are making significant progress toward meeting, their safety targets. The legislation works to improve data; foster transparency and accountability; and allow safety progress to be tracked at the national level. The HSIP annual report documents the statewide performance targets.

As outlined in the Safe System approach promoted by FHWA, the death or serious injury by any person is unacceptable. Consequently, FDOT is fully committed to Vision Zero, and has set a statewide target of "0" for all five safety performance measures. Vision Zero is discussed in greater detail in the HSIP, the Florida Highway Safety Plan, and the Florida Transportation Plan. FDOT set its safety performance targets on August 31, 2017. In addition, FDOT completed a HSIP Implementation Plan in August 2020 to outline an approach toward meeting its safety performance targets in future years. In August of each calendar year, FDOT reports the following year's targets in the HSIP. The TPO is then required to either adopt FDOT's targets or set their own.

On February 27, 2018, the Ocala Marion TPO Board adopted its own safety performance targets to better track progress and reflect greater accountability to the public. The TPO is also developing Commitment to Zero: An Action Plan for Safer Streets in Ocala Marion in 2022. Integrating the adopted targets with Commitment to Zero will be a part of the planning process. By adopting its own safety performance targets, the TPO is required to update targets annually. The TPO updated its annual safety targets on February 22, 2022. Figure 2 displays the safety performance targets in 2022 and 2021 from FDOT and the TPO.

The Ocala Marion TPO is committed to improving safety for all roadway users, which is demonstrated through planning and programming activities. The TIP includes specific investment priorities by using a project-prioritization and project-selection process that is based on the anticipated effect of reducing both fatal and serious injury crashes. The TPO also collects and analyzes crash data and trends, which are addressed in the Commitment to Zero planning project. Additionally, the TPO participates in the Marion County Community Traffic Safety Team (CTST).

Safety Performance Measures	FDOT Targets (2022)	TPO Targets (not to exceed) (2022)	TPO Targets (not to exceed) (2021)	TPO Target Results (2021)
Number of Fatalities	0	98	97	91
Rate of Fatalities per 100 Million Vehicle Miles Traveled (VMT)	0	2.08	1.96	1.98
Number of Serious Injuries	0	378	432	263
Rate of Serious Injuries per 100 Million VMT	0	8.01	8.74	5.71
Number of Non-motorized Fatalities and Non-motorized Serious Injuries	0	57	61	50

Figure 2: Safety Performance Measure Targets and Results



Pavement and Bridge Condition

In January 2017, the FHWA published the Pavement and Bridge Condition Performance Measures Final Rule (PM2). The second FHWA performance measure rule established six performance measures to assess pavement conditions and bridge conditions for the National Highway System (NHS). A map of the NHS in Marion County can be found in **Appendix C**.

The pavement condition measures represent the percentage of lane-miles on the Interstate and non-Interstate NHS that are in good or poor condition. FHWA established five pavement condition metrics: International Roughness Index (IRI); cracking percent; rutting; faulting; and Present Serviceability Rating (PSR). FHWA set a threshold for each metric to establish good, fair, or poor condition. A pavement section is classified as being in good condition if three or more metric ratings are good, and in poor condition if two or more metric ratings are poor. Pavement sections that are not good or poor are classified as fair.

FDOT established its statewide targets for bridge and pavement condition on May 18, 2018. The Ocala Marion TPO and all MPO/TPO's in Florida agreed to support the FDOT statewide targets on in 2018. The two-year and four-year targets represent bridge and pavement conditions at the end of both target years, and are displayed in Figure 3.

The bridge condition measures represent the percentage of bridges, by deck area, on the NHS that are in good condition or poor condition. The condition of each bridge is evaluated by assessing four bridge components: deck, superstructure, substructure, and culverts. The Final Rule created a metric rating threshold for each component to establish good, fair, or poor

condition. If the lowest rating of the four metrics is greater than or equal to seven, the structure is classified as good. If the lowest rating is less than or equal to four, the structure is classified as poor. If the lowest rating is five or six, it is classified as fair.

Pavement and Bridge Condition Performance Measures	FDOT/TPO Target (2-Year)	FDOT/TPO Target (4-Year)	TPO Target Results (2021)						
Pavement Measures									
Percent of Interstate pavements in good condition	Not Required	≥ 60%	66.4%						
Percent of Interstate pavements in poor condition	Not Required	≤ 5%	0%						
Percent of non-Interstate NHS pavements in good condition	≥ 40%	≥ 40%	37.8%						
Percent of non-Interstate NHS pavements in poor condition	≤ 5%	≤ 5%	0%						
Bridge Deck	Area Measures								
Percent of NHS bridges by deck area in good condition	≥ 50%	≥ 50%	59.1%						
Percent of NHS bridges by deck area in poor condition	≤ 10%	≤ 10%	0%						

Figure 3: Performance Measure Targets and Results – Pavement and Bridge Condition



System Performance

In January 2017, FHWA published the System Performance, Freight, and Congestion Mitigation and Air Quality (CMAQ) Performance Measures Final Rule (PM3). The third and final Performance Measures Rule, established six measures to assess the performance of the NHS, freight movement on the Interstate System, and traffic congestion and on-road mobile source emissions for the CMAQ program.

There are two NHS performance measures that represent the reliability of travel times for all vehicles on the Interstate and non-Interstate NHS. FHWA established the Level of Travel Time Reliability (LOTTR) metric to calculate reliability on both the Interstate and non-Interstate NHS.

LOTTR is defined as the ratio of longer travel times (80th percentile) to a normal travel time (50th percentile) during four time periods from the hours of 6 AM to 8 PM each day (AM peak, midday, and PM peak on Mondays through Fridays and weekends). The LOTTR ratio is calculated for each segment of applicable roadway. A segment is reliable if its LOTTR is less than 1.5 during all time periods. If one or more time periods has a LOTTR of 1.5 or above, that segment is unreliable. The measures are expressed as the percentage of person- miles traveled on the Interstate and non-Interstate NHS that are reliable.

The single freight movement performance measure represents the reliability of travel times for trucks on the Interstate System. FHWA established the Truck Travel Time Reliability (TTTR) Index, which is defined as the ratio of longer truck travel times (95th percentile) to a normal truck travel time (50th percentile). The TTTR is generated by dividing the longer truck travel time by a normal travel time for each segment of the Interstate system over five time periods from all hours of each day (AM peak, midday, and PM peak on Mondays through Fridays, overnights for all days, and weekends). This is averaged across the length of all Interstate segments in the state or MPO planning area to determine the TTTR index.

There are three traffic congestion and on-road mobile source emissions performance measures that represent peak hour excessive delay per capita (PHED), non- single occupancy vehicle (SOV) travel, and total on- road mobile source emissions reductions. The Ocala Marion TPO meets all current air quality standards and is not subject to establishing targets for these performance measures.

FDOT established its statewide targets for system performance on May 18, 2018. The Ocala Marion TPO and all MPO/TPO's in Florida agreed to support the FDOT statewide targets in October 2018. Figure 4 displays the most current System Performance measure targets and results.

System Performance Measures	FDOT/TPO Target (2-Year)	FDOT/TPO Target (4-Year)	TPO Target Results (2021)
Percent of person-miles on the Interstate system that are reliable (Interstate LOTTR)	≥ 75%	≥ 70 %	100%
Percent of person-miles on the non-Interstate NHS that are reliable (Non-Interstate NHS LOTTR)	Not Required	≥ 50 %	95.9%
Truck Travel Time Reliability (TTTR)	1.75	2.00	1.74

Figure 4: Performance Measure Targets and Results - System Performance



Transit Asset Management and Safety

On July 26, 2016, the FTA published the final Transit Asset Management rule, which requires that public transportation providers develop and implement transit asset management (TAM) plans, establish "state of good repair" standards and establish performance measures for four asset categories; rolling stock, equipment, transit infrastructure and facilities.

On July 1, 2019, SunTran, the public transit agency that operates primarily in the city of Ocala and in parts of unincorporated Marion County, moved from the oversight by the TPO to the City of Ocala. The SunTran system includes seven fixed bus routes contracted through a third-party company. As the administrative body to SunTran, the City of Ocala is responsible for setting performance targets for Transit Asset Management. In July 2019, the City of Ocala set the transit asset targets in Figure 5, thereby agreeing to plan and program projects in the TIP that, once implemented, will make progress toward achieving the transit asset targets. SunTran coordinates with FDOT on reporting targets to FTA through the National Transit Database (NTD). SunTran also coordinates with the TPO on a continuous basis and participates as a member of the Technical Advisory Committee (TAC).

Figure 5 displays the percentage of SunTran's assets that have met or exceeded their Useful Life Benchmark (ULB) for each asset class in 2019 and their performance targets for the next four years. FTA defines ULBs as "... the expected lifecycle or the acceptable period of use in service for a capital asset, as determined by a transit provider, or the default benchmark provided by the FTA." The performance targets assume the assets are replaced as they reach their ULB.

Asset Class	2019 Performance	2020 Target	2021 Target	2022 Target	2023 Target
	Rolling S	tock			
Buses	69%	0%	0%	0%	0%
Cutaways	0%	0%	0%	0%	100%
	Equipm	ent			
Non-Revenue Vehicles	80%	0%	0%	0%	20%
	es				
Maintenance Facility	0%	0%	0%	0%	0%

Figure 5: Performance Measure Targets and Results - Transit Asset Management

On July 19, 2018, the FTA published the Public Transportation Agency Safety Action Plan (PTASP) regulation, 49CFR Part 673, as required by 49 U.S.C. 5329(d). The effective date of the regulation was July 19, 2019, but was extended to December 31, 2020 due to the global pandemic. The PTASP regulation implements a risk-based Safety Management System approach and requires all recipients and sub-recipients of federal transit financial assistance to establish and certify an Agency Safety Plan and corresponding safety performance targets. MPO/TPO's then have 180 days from the adoption of the PTASP targets set by the public transit agency (SunTran) to adopt or develop their own independent targets.

On December 1, 2020, SunTran submitted their PTASP and corresponding safety targets to the TPO, as adopted by City of Ocala City Council on November 30, 2020. On April 27, 2021, the TPO Board adopted the SunTran PTASP safety targets. Figure 6 displays the adopted SunTran PTASP targets.

SunTran Safety Performance Targets Performance Targets based on collected data from the previous three years									
Mode of Transit Service	Fatalities Total	Fatalities (per 100k vehicle revenue miles) VRM)	Injuries Total	Injuries (per 100k vehicle revenue miles VRM)	Total	Safety Events (per 100k vehicle revenue miles VRM)	(VRM/ failures)		
Fixed Route Bus	0	0	1	.20	5	1.03	7,492		
ADA Paratransit	0	0	0	0	0	0	0		

Figure 6: Performance Measure Targets and Results - Transit Safety Targets

3. FINANCIAL PLAN

The TIP shall include a financial element that demonstrates how the approved projects can be implemented, indicates the sources of funding that are reasonably expected to be made available, and recommends any additional financing strategies for needed projects and programs (23 CFR 350.326).

The FY 2023 to 2027 is financially constrained for each year, meaning projects must be implemented using reasonably expected revenue sources. Projects in the TIP must use Year of Expenditure (YOE) dollars, which are dollars adjusted for inflation from the present time to the expected year of construction. The TIP includes the public and private financial resources that are reasonably expected to be available in order to accomplish the program. The TIP has been developed in cooperation with Marion County, the Cities of Belleview, Dunnellon, and Ocala, FDOT, SunTran and Marion Transit. A summary of funding categories, distribution of funding by category and funding sources are summarized in Figures 7 to 9.

All projects in the TIP are designated for funding from Title 23 and 49 of U.S.C funding sources and all regional transportation projects requiring federal action. Projects in the TIP are also derived from the FDOT Work Program and must include a balanced 36-month forecast of revenue and expenditures and a five-year finance plan supporting the FDOT Work Program (339.135, Florida Statute, F.S.). Additionally, only projects that are reasonably expected to be funded may be included in the TIP.

Acronym	Funding Category	Funding Source
ACFP	Advanced Construction Freight Program	Federal
ACNP	Advanced Construction NHPP	Federal
ACNR	Advanced Construction National Highway Resurfacing	Federal
ACSS	Advanced Construction (SS)	Federal
ART	Arterial Highways Program	State
BRRP	Bridge Repair/Rehabilitation	State
CIGP	County Incentive Grant Program	State
D	Unrestricted State Primary	State
DDR	District Dedicated Revenue	State
DIH	District In-House	State
DPTO	Public Transportation Office, State	State
DRA	Rest Areas	State
DS	State Primary Highways & Public Transportation Office	State
DU	State Primary, Federal Reimbursement Funds	Federal
DWS	Weigh Stations	State
FAA	Federal Aviation Administration	Federal
FCO	Fixed Capital Outlay	State
FTA	Federal Transit Administration	Federal
GFSL	General Fund Surface Transportation Block (small urban)	Federal
LF	Local Funds	Local
PL	Metropolitan Planning	Federal
RHH	Rail Highway Safety	Federal
SA	Surface Transportation Program, Any Area	Federal
SL	Surface Transportation Program, Population <=200K	Federal
SN	Surface Transportation Program, Population <=5K	Federal
TALL	Transportation Alternative Program, Population <=200K	Federal
TALN	Transportation Alternative Program, Population <=5K	Federal
TALT	Transportation Alternative Program, Any Area	Federal
TRIP	Transportation Regional Incentive Program	State
TRWR	Wheels on the Road, TRIP	State

Figure 7: List of Funding Categories and Associated Funding Sources

Funding Category	2023	2024	2025	2026	2027	Total
ACFP	\$969,054	\$47,520	\$0	\$0	\$0	\$1,016,574
ACNP	\$1,626,564	\$0	\$15,977,866	\$0	\$0	\$17,604,430
ACNR	\$8,852,307	\$0	\$9,576,547	\$0	\$0	\$18,428,854
ACSS	\$1,704,105	\$65,228	\$0	\$0	\$0	\$1,769,333
ART	\$6,000,000	\$0	\$0	\$0	\$0	\$6,000,000
BRRP	\$387,195	\$0	\$0	\$0	\$0	\$387,195
CIGP	\$4,695,763	\$0	\$7,995,735	\$0	\$0	\$12,691,498
D	\$6,667,809	\$5,555,789	\$5,419,026	\$5,432,657	\$5,502,186	\$28,577,467
DDR	\$24,476,574	\$9,313,066	\$17,559,946	\$3,586,244	\$823,080	\$55,758,910
DIH	\$1,374,387	\$26,400	\$41,720	\$27,975	\$0	\$1,470,482
DPTO	\$733,602	\$755,610	\$1,740,682	\$801,626	\$825,675	\$4,857,195
DRA	\$27,434,141	\$0	\$0	\$0	\$0	\$27,434,141
DS	\$7,774,011	\$0	\$400,424	\$0	\$0	\$8,174,435
DU	\$0	\$909,849	\$937,146	\$965,259	\$993,939	\$3,806,193
DWS	\$0	\$0	\$0	\$532,902	\$0	\$532,902
FAA	\$0	\$0	\$2,250,000	\$5,850,000	\$0	\$8,100,000
FCO	\$5,615,100	\$0	\$0	\$0	\$0	\$5,615,100
FTA	\$20,677,587	\$2,541,196	\$2,617,431	\$2,617,431	\$2,617,431	\$31,071,076
GFSL	\$28,528	\$0	\$0	\$0	\$0	\$28,528
GR23	\$10,537,000	\$0	\$0	\$0	\$0	\$10,537,000
LF	\$12,856,345	\$2,892,498	\$11,166,558	\$2,551,283	\$2,674,012	\$32,140,696
PL	\$898,984	\$669,715	\$676,473	\$683,366	\$683,366	\$3,611,904
RHH	\$0	\$0	\$0	\$0	\$0	\$0
SL	\$6,462,629	\$2,647,750	\$9,213,782	\$460,700	\$4,452,800	\$23,237,661
SN	\$391,725	\$1,069,388	\$3,005,068	\$561,853	\$0	\$5,028,034
TALL	\$20,988	\$11,289	\$253,001	\$622,203	\$0	\$907,481
TALN	\$0	\$166,133	\$0	\$0	\$0	\$166,133
TALT	\$83,855	\$1,610,141	\$0	\$513,244	\$0	\$2,207,240
TRIP	\$0	\$0	\$5,703,448	\$0	\$0	\$5,703,448
TRWR	\$0	\$0	\$3,418,567	\$0	\$0	\$3,418,567
Total:	\$161,329,074	\$28,281,572	\$97,954,050	\$25,206,743	\$18,572,489	\$331,343,928

Figure 8: 5-Year Summary of Total Funding by Category and Fiscal Year

Funding Source	2023	2024	2025	2026	2027	Total
Federal	\$52,777,147	\$9,738,209	\$44,507,944	\$12,274,056	\$8,747,536	\$128,044,892
State	\$95,695,582	\$15,650,865	\$42,279,548	\$10,381,404	\$7,150,941	\$171,158,340
Local	\$12,856,345	\$2,892,498	\$11,166,558	\$2,551,283	\$2,674,012	\$32,140,696
Total	\$161,329,074	\$28,281,572	\$97,954,050	\$25,206,743	\$18,572,489	\$331,343,928

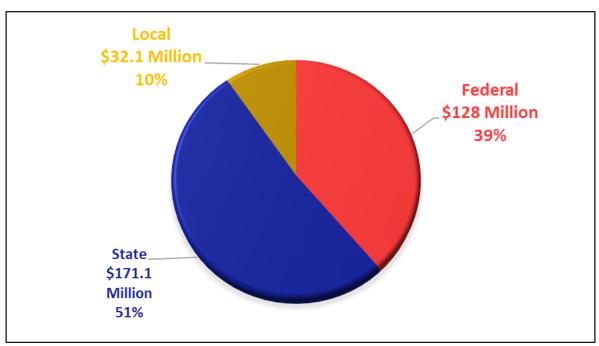


Figure 9: 5-Year Funding Summary by Source

4. PROJECT PRIORITIZATION PROCESS

Overview

The project prioritization process of the TPO is undertaken during the development of the LRTP and annual List of Priority Projects (LOPP). During the development of the LRTP, once the identified projects have been determined as "needs", TPO committees, TPO staff and the TPO Board prioritizes the projects based on cost feasibility, using revenue forecasting from local, state and federally published sources. The result is the 'Cost Feasible Plan' of the LRTP, which then becomes a prioritized project list. This list becomes part of the TPO's annual List of Priority Projects (LOPP) process. On an annual basis, a revised LOPP is developed collaboratively by the TPO with local partners, committee input and TPO Board approval. The LOPP is submitted to FDOT annually for projects to be considered in the next Tentative Work Program for funding. FDOT will decide which projects from the LOPP can be reasonably funded with the cost/funding projections. The LOPP is a process undertaken to identify the highest priority projects in Marion County to receive consideration for federal and state funding. For further information about the LOPP process, please access the TPO website at: https://ocalamariontpo.org/priority-project-list.

Methodology

In 2022, the TPO modified its annual LOPP prioritization process. The revised process continues to place an emphasis on prioritizing projects based on criteria score. This includes an emphasis on projects closest to receiving construction funding; meet federal performance measures; are multimodal; improve safety and resilience; programmed funding; and/or include local funding and partnerships. A strategic refinement methodology is also applied to include necessary adjustments to address partner feedback. Overall, this approach involves collaboration with the cities of Belleview, Dunnellon, Ocala, Marion County and FDOT to develop an annual LOPP. The end-results of the process are a set of nine project lists, including an overall Highest Priority Project List.

The TPO's project prioritization process is consistent with state statute (F.S. 339.1758b), federal law (23 C.F.R 450.332b), the 2045 LRTP, and with local aviation master plans, public transit development plans, and the approved local government comprehensive plans within the TPO planning area, to the maximum extent feasible [339.175(8)(c)(7), F.S.].

Project Ranking

The priority projects ranking criteria is tied directly to the adopted 2045 LRTP Goals and Objectives, federally required performance measures and local priorities. The goals from the

2045 LRTP that are used in this prioritization and selection process include:

- Optimization and Preserve Existing Infrastructure
- Focus on Improving Safety and Security of the Transportation System
- Provide Efficient Transportation that Promotes Economic Development
- Promote Travel Choices that are Multimodal and Accessible
- Protect Natural Resources and Create Quality Places
- Ensure the Transportation System Meets the Needs of the Community.

The ranking criteria are grouped into the following ten categories and are summarized as follows:

- 1. **Prior Year Rank**: An emphasis on prior project ranking to help support program stability and advancement toward implementation.
- 2. **Project Cycle:** The status of projects in their development phase with an emphasis on the most weight given to projects that are ready for construction.
- 3. **Local Funding Commitment**: Projects receive points for including a local match commitment.
- 4. **Regional Connectivity and Partnerships**: Projects that involve a formal partnership between two or more jurisdictions and coordination between two or more jurisdictions.
- 5. **Safety**: Points given for being located on a roadway segment with a five-year history of serious injury and fatality crashes. Additional points for projects located on the Commitment to Zero High Injury Network.
- 6. **Congestion Management**: Points given for being located on the most up to date Congestion Management Plan Congested Corridors.
- 7. **Multimodal**: A sidewalk, trail and/or bicycle facility are given points and also receive additional points for connecting to existing multimodal facilities in Marion County.
- 8. **Transportation Resilience**: Points given for being located on an existing Florida Evacuation Route or connection to an Evacuation Route.
- 9. **Economic Development and Logistics**: Points given for connecting to or serving employment growth areas of Marion County, along with connecting to or being located on a facility that supports freight activity centers.
- 10. **Equity**: Projects that are located in one of three disadvantaged areas of Marion County as identified and mapped in the 2045 LRTP.

A complete summary of the LOPP ranking and scoring methodology and most up to date project lists are available on the TPO website.

The **2022** List of Priority Projects (LOPP), Top Priorities is provided in Figure 10 on the next page. The remaining six lists may be found on the TPO's website: https://ocalamariontpo.org/priority-project-list/.

Figure 10: 2022 List of Priority Projects (LOPP), Top Priorities

Rank	FDOT Project Number	Project List	Project Name/Limits	Description	FY 23 to 27 TIP Programmed Phase(s)	FY 23 to 27 TIP Programmed Funding	Proposed Phase(s)	Funding Requested
1	435209-1	Top Priorities	I-75 at NW 49th Street Interchange	Construction of a new interchange and roadway extension of NW 49th from NW 44th to NW 35th	CST	\$42,379,864		
2	433652-1	Top Priorities	SR 40 Intersections at SW 40th Avenue and SW 27th Avenue	Traffic operations, turn lanes at I-75 interchange and SW 40th and SW 27th intersections	ROW	\$1,399,654	CST	\$5,500,000
3		Top Priorities	NW 44th Avenue, SR 40 to NW 11th St	Construction of four new roadway lanes			CST	\$14,000,000
4		Top Priorities	NW 80th/70th from N/O SR 40 to S/O US 27	Widening to four lanes			CST	\$30,000,000
5		Top Priorities	SW 44th Avenue from SR 200 to SW 20th	Four-Lane roadway construction	*CST	\$9,000,000		
6		Top Priorities	SW 44th Avenue from SW 20th to SR 40	Addition of two lanes to complete four lane roadway			CST	\$5,000,000
7		Top Priorities	CR 484 Penn Avenue Multimodal	Roadway reconstruction, shared use path connection from downtown Dunnellon to Blue Run Park	*CST	\$2,537,000		
8		Top Priorities	US 27/I-75 Interchange Operations, NW 44th to NW 35th	Safety and operational improvements at interchange area			PE, CST	\$29,341,000
9	450340-1	Top Priorities	Emerald Road Extension	92nd Loop to FN Railroad Connection	ROW, CST	\$9,650,000	CST	\$4,700,000
10	237988-1	Top Priorities	SR 40 at SR 35 intersection	Construction of a roundabout at the intersection			PE, ROW, CST	\$6,000,000
11		Top Priorities	SW 49th from Marion Oaks Trail to SW 95th	Construction of a four lane divided roadway			CST	\$18,000,000
12	238651-1	Top Priorities	SR 200 from Citrus County to CR 484	Widening to four lanes and pedestrian/wildlife underpass connecting greenway			CST	\$37,800,000
13	433660-1	Top Priorities	US 441 (Pine Avenue) at SR 464 (SE 17th)	Intersection/Turn lane improvements	PE, CST	\$3,277,299		
14	238648-1	Top Priorities	US 41 from SW 110th to North of SR 40	Widening to four lanes, sidewalks/path, shoulders			CST	\$38,100,000
15	410674-2	Top Priorities	SR 40 from End of four lanes to CR 314	Reconstruction, widening to four lanes, new bridges, medians			CST	\$110,100,000
16		Top Priorities	CR 484 from SW 49th Ave to CR 475A	Widening to six lanes, bridge replacement at I-75			PD&E, DES, ROW, CST	\$55,000,000
17	449443-1	Top Priorities	NE 8th Avenue from SR 40 to SR 492	Construction of roundabouts on NE 8th Avenue	CST	\$4,452,800		
18		Top Priorities	CR 484 from Marion Oaks Pass to SR 200	Widening to six lanes			DES, ROW, CST	\$35,000,000
19		Top Priorities	I-75 at SR 326 Interchange	Interchange operational improvements			PE, DES, ROW, CST	TBD
20		Top Priorities	SW 80th Avenue from north of 38th Street to SR 40	Widening of roadway to four lanes			PE, DES, ROW, CST	\$25,000,000
21		Top Priorities	SR 35 and SR 464 Intersection Flyover	Flyover of SR 35 at SR 464			PE, DES, CST	\$35,000,000

5. PROJECTS

Overview

The FY 2023 to 2027 TIP projects are grouped into seven categories. All projects are also summarized in individual project pages by category to support a more accessible and user-friendly format for the citizens of Marion County.

Seven TIP Project Categories:

- Interstate: I-75
- U.S. Routes: US 27, US 41, US 301, US 441
- State and Local Routes: City and County Roads, State Roads (e.g., SR 200)
- Bicycle and Pedestrian: Park Trails, Sidewalks and Trails on City, County and State Roads
- Aviation (Airport): Ocala International Airport, Marion County Airport
- Transit, Funding and Grants: Marion Transit, SunTran, TPO, Others
- ITS and Maintenance: Operations, Aesthetics, Asset Management (repaying, rehabilitation, shoulders, bridges, lighting), ongoing Maintenance

Appendix H contains a summary of changes to major regional transportation projects from the previous Fiscal Years 2022 to 2026 TIP. **Appendix J** contains a companion "snapshot" listing of the TIP projects as submitted to the TPO by FDOT in April 2022.

Appendix K contains a summary report and listing of transportation projects included with the annual Roll Forward TIP Amendment process (Amendment #1). The project funding amounts are part of the year one (Fiscal Year 2023) summary totals as displayed in **Figures 8** and **9**.

Figure 11 provides a summary chart of the acronyms used for various project phases/activities and the terms associated with the projects displayed in the TIP summary pages. This chart may be used as a reference when reviewing the project summary pages in this section.

Acronym	Project Phase and Information
ADM	Administration
CST	Construction (includes Construction, Engineering and Inspection)
CAP	Capital Grant
CEI	Construction, Engineering and Inspection
DES	Design
ENG	Engineering
ENV CON	Environmental/Conservation
FM	FDOT Financial Management Number
INC	Construction Incentive/Bonus
MNT	Maintenance
MSC	Miscellaneous Construction
OPS	Operations
PD&E	Project Development and Environment Study
PE	Preliminary Engineering
PLEMO	Planning and Environmental Offices Study
PLN	In House Planning
PST DES	Post Design
R/R CST	Railroad Construction
RELOC	Relocation
ROW	Right-of-Way Support & Acquisition
RRU	Railroad and Utilities
RT MNT	Routine Maintenance
SEG	Project Segment Number
UTIL	Utilities Construction

Figure 11: Project Phase/Activity and Information Acronym List

TIP Online Interactive Map

The FY 2023 to 2027 TIP online map provides specific project locations and general information including funding and total project cost. Projects without a specific location (e.g. TPO grants, Marion Transit, SunTran grants) are not included in the interactive map. The map may be accessed through the TPO website or directly at the following link:

https://marioncountyfl.maps.arcgis.com/apps/webappviewer/index.html?id=81b909295c9447d7adf4b38bc232adcf

Performance Management and TIP Projects

The following provides a summary of the projects and SunTran transit program funding in the TIP that support meeting federally required performance measures specifically on the NHS and local transit system, including: safety; bridge and pavement condition; system performance; and transit asset management and safety. Safety projects include the entire federal aid transportation system. In some cases, a project may support meeting more than one federal performance measure.

Safety (PM1) (10 projects)

FM Number	Project	Limits	TIP Funding
4348441	CR 482 at 182nd Avenue (1)	at 182nd Avenue	\$350,000
4348442	CR 482 at 182nd Avenue (2)	at 182nd Avenue	\$67,980
4493171	CR 484 at SW 135th Street	at SW 135th Street	\$458,310
4492771	CR 484 at Marion Oaks Blvd	at Marion Oaks Boulevard	\$536,625
4494431	NE 8th Avenue	SR 40 to SR 492	\$4,452,800
4492611	SW 60th Avenue	SW 54th Street to SECO Energy Driveway	\$247,061
4336601	U.S. 441	at SR 464 (SE 17th Street)	\$3,277,299
4336511	CR 484 (at I-75)	Southwest 20th Avenue to CR 475A	\$47,520
4375962	SR 40/Silver Springs Boulevard	NW 27th Avenue to SW 7th Avenue	\$909,279
4392382	SR 25/U.S. 441/301	SR 25 to SR 200/SW 10th Street	\$2,975,178
	1	Total:	\$13,322,052

Pavement and Bridge Condition (PM2) (7 projects)

FM Number	Project	Limits	TIP Funding
4483761	SR 93 (I-75)	SR 200 to N. of U.S. 27	\$17,416,866
4486351	SR 25 (U.S. 441)	CR 25A to Avenue I	\$7,571,976
4452181	SR 25 (U.S. 441)	Avenue I to Alachua County Line	\$7,095,081
4485261	SR 45 (U.S. 41)	N/O Citrus County Line to SW 110th	\$4,937,992
4452121	SR 200 (U.S. 301)	South of NE 175th to Alachua County	\$4,729,689
4453021	SR 35/U.S. 301	North of CR 42 to North of SE 144th Place	\$3,054,497
4452171	SR 326	NW 12th Avenue to SR 40	\$11,875,930
		Total:	\$56,682,031

System Performance (PM3) (7 projects)

FM Number	Project	Limits	TIP Funding
4352091	I-75 (SR 93) at NW 49th Street	NW 49th Street to end of NW 35th Street	\$42,379,864
4336601	U.S. 441	at SR 464 (SE 17th Street)	\$3,277,299
4336611	U.S. 441	SR 40 to SR 40A (SW Broadway)	\$17,767
4336511	CR 484 (at I-75)	Southwest 20th Avenue to CR 475A	\$47,520
4336521	SR 40 Intersections	at SW 40th Avenue, at SW 27th Avenue	\$1,398,654
4456881	U.S. 27/U.S. 441/Abshiver	at County Road 42	\$1,099,429
4497641	I-75 ITS Communications	I-75 Corridor, 24 miles in Marion County	\$954,356
		Total:	\$49,174,889

Transit Asset Management (TAM) and Transit Safety

FM Number	Grant	TIP Funding
4271882	Small Urban Capital Fixed Route	\$16,075,958
4424551	Block Grant Operating Assistance	\$7,790,583
	Total:	\$23,866,541

TIP Project Summary Pages

Summary pages are provided in the following pages for all programmed projects and are organized by the seven project categories.

Summary Page Definitions

Project: Includes the project name, project limits and location.

Project Type: Identifies the type of project improvement(s).

FM Number: References the financial management number in FDOT's project tracking system.

Lead Agency: Identifies the agency with project management oversight.

LRTP (Page #): References how the project reflects the 2045 LRTP goals and planning consistency.

SIS: Denotes if a project is on the state's Strategic Intermodal System (SIS) network.

Description: Summarizes the project and highlights major improvements to be implemented.

Prior <Year: Identifies the amount of funding programmed in years prior to the current five-year TIP period.

Future >Year: Identifies the amount of funding programmed in years beyond the current five-year TIP period.

Total Project Cost: Lists the total project cost programmed for the project, including prior year, current five-year and future year funding.

Phase: Identifies the stage in project development for which funding is programmed.

Fund Category: Identifies the type of funding programmed by phase for the project.

Funding Source: Identifies the source of funding by phase for the project (Federal, State and/or Local).

Fiscal Year: Identifies the federal fiscal year(s) when funding is programmed for the project.

Interstate 75 (I-75) Projects



Project: I-75 (SR 93) at NW 49th Street from end of NW 49th Street to end of NW 35th Street

Project Type: Interchange

FM Number: 4352091

Lead Agency: FDOT

Length: 0.1 miles

LRTP (Page #): Goal 1, Objective 1.2 (14); Goal 2,

Objective 2.1, 2.2, 2.3 (14); Goal 3,

Objective 3.2 (14)

SIS Project



Description:

Construction of a new I-75 interchange at NW 49th Street to facilitate projected increases in freight traffic and regional economic development. This project also includes extending NW 49th Street from NW 44th Avenue to NW 35th Avenue.

Prior <2023: Future >2027: Total Project Cost:

\$18,087,376 \$0 \$60,467,240

Phase	Fund Category	Funding Source	2023	2024	2025	2026	2027	Total
CST	CIGP	State	\$0	\$0	\$7,995,735	\$0	\$0	\$7,995,735
CST	DDR	State	\$0	\$0	\$5,046,899	\$0	\$0	\$5,046,899
CST	LF	Local	\$0	\$0	\$7,995,735	\$0	\$0	\$7,995,735
CST	SA	Federal	\$0	\$0	\$630	\$0	\$0	\$630
CST	SL	Federal	\$0	\$0	\$9,213,782	\$0	\$0	\$9,213,782
CST	SN	Federal	\$0	\$0	\$3,005,068	\$0	\$0	\$3,005,068
CST	TRIP	State	\$0	\$0	\$5,703,448	\$0	\$0	\$5,703,448
CST	TRWR	State	\$0	\$0	\$3,418,567	\$0	\$0	\$3,418,567
Total:			\$0	\$0	\$42,379,864	\$0	\$0	\$42,379,864

Project: SR 93 (I-75) from SR 200 to North of SR 500 (U.S. 27)

Project Type: Resurfacing

FM Number: 4483761

Lead Agency: FDOT

Length: 4.47 miles

LRTP (Page #): Goal 6, Objectives 6.2, 6.3 (15)

SIS Project



Description:

Resurfacing of I-75 from SR 200 to north of the U.S. 27 interchange.

Prior <2023: Future >2027: Total Project Cost:

\$0 \$17,416,866

Phase	Fund Category	Funding Source	2023	2024	2025	2026	2027	Total
PE	ACNP	Federal	\$1,439,000	\$0	\$0	\$0	\$0	\$1,439,000
CST	ACNP	Federal	\$0	\$0	\$15,977,866	\$0	\$0	\$15,977,866
Total:			\$1,439,000	\$0	\$15,977,866	\$0	\$0	\$17,416,866

Project: I-75 Marion County Rest Areas Landscaping

Project Type: Landscaping

FM Number: 4378261

Lead Agency: FDOT

Length: 0.5 miles

LRTP (Page #): Goal 6, Objective 6.3 (15)



Description:

Landscaping and maintenance at the northbound rest area on I-75 in Marion County.

Prior <2023: Future >2027: Total Project Cost:

\$0 \$0 \$411,284

Phase	Fund Category	Funding Source	2023	2024	2025	2026	2027	Total
CST	DIH	State	\$0	\$0	\$10,860	\$0	\$0	\$10,860
CST	DS	State	\$0	\$0	\$400,424	\$0	\$0	\$400,424
Total:			\$0	\$0	\$411,284	\$0	\$0	\$411,284

Project: I-75 (SR 93) Rest Area Marion County from North of CR 484 to South of SR 200

Project Type: Rest Area Maintenance

FM Number: 4385621

Lead Agency: FDOT

Length: 0.5 miles

LRTP (Page #): Goal 6, Objectives 6.2, 6.3 (15)

SIS Project



Description:

Complete reconstruction of all facilities for the northbound rest area on I-75. This includes a reconstructed rest area building, picnic shelters, maintenance facility and increases in parking capacity.

Prior <2023: Future >2027: Total Project Cost:

\$3,364,206 \$0 \$33,306,199

Phase	Fund Category	Funding Source	2023	2024	2025	2026	2027	Total
CST	DDR	State	\$2,456,502	\$0	\$0	\$0	\$0	\$2,456,502
CST	DIH	State	\$51,350	\$0	\$0	\$0	\$0	\$51,350
CST	DRA	State	\$27,434,141	\$0	\$0	\$0	\$0	\$27,434,141
Total:			\$29,941,993	\$0	\$0	\$0	\$0	\$29,941,993

Project: I-75 Wildwood Weigh Station Inspection Barn Upgrades

Project Type: Weigh Station

FM Number: 4478611

Lead Agency: FDOT

Length: 1.13

LRTP (Page #): Goal 6: Objective 6.2 (15)



SIS Project

Description:

Inspection of barn upgrades at weigh-in-motion facility.

Prior <2023: Future >2027: Total Project Cost:

\$0 \$0 \$532,902

Phase	Fund Category	Funding Source	2023	2024	2025	2026	2027	Total
CST	DWS	State	\$0	\$0	\$0	\$532,902	\$0	\$532,902
Total:			\$0	\$0	\$0	\$532,902	\$0	\$532,902



Project: SR 25 (U.S. 441) from Avenue I to the Alachua County Line

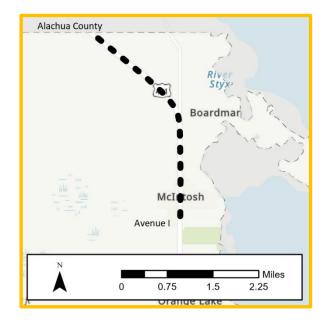
Project Type: Resurfacing

FM Number: 4452181

Lead Agency: FDOT

Length: 3.15 miles

LRTP (Page #): Goal 6, Objectives 6.2, 6.3 (15)



Description:

Resurfacing of U.S. 441 from Avenue I in the Town of McIntosh to the Alachua County Line.

Prior <2023: Future >2027: Total Project Cost:

\$0 \$7,095,081

Phase	Fund Category	Funding Source	2023	2024	2025	2026	2027	Total
PE	DDR	State	\$917,369	\$0	\$0	\$0	\$0	\$917,369
PE	DIH	State	\$10,000	\$0	\$0	\$0	\$0	\$10,000
CST	DDR	State	\$0	\$0	\$6,156,852	\$0	\$0	\$6,156,852
CST	DIH	State	\$0	\$0	\$10,860	\$0	\$0	\$10,860
Total:			\$927,369	\$0	\$6,167,712	\$0	\$0	\$7,095,081

Project: SR 25 (U.S. 441) from County Road 25A to Avenue I

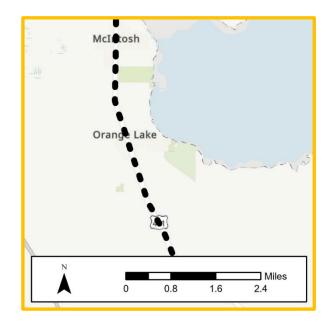
Project Type: Resurfacing

FM Number: 4486351

Lead Agency: FDOT

Length: 3.17 miles

LRTP (Page #): Goal 6, Objectives 6.2, 6.3 (15)



Description:

Resurfacing of U.S. 441 from County Road 25A to Avenue I in the Town of McIntosh.

Prior <2023: Future >2027: Total Project Cost:

\$0 \$0,571,976

Phase	Fund Category	Funding Source	2023	2024	2025	2026	2027	Total
PE	DDR	State	\$1,032,000	\$0	\$0	\$0	\$0	\$1,032,000
PE	DIH	State	\$10,000	\$0	\$0	\$0	\$0	\$10,000
CST	ACNR	Federal	\$0	\$0	\$5,923,545	\$0	\$0	\$5,923,545
CST	DDR	State	\$0	\$0	\$596,431	\$0	\$0	\$596,431
CST	DIH	State	\$0	\$0	\$10,000	\$0	\$0	\$10,000
Total:			\$1,042,000	\$0	\$6,529,976	\$0	\$0	\$7,571,976

Project: SR 35/U.S. 301 from North of CR 42 to North of SE 144th Place Road

Project Type: Resurfacing

FM Number: 4453021

Lead Agency: FDOT

Length: 2.2 miles

LRTP (Page #): Goal 6: Objectives 6.2, 6.3 (15)



Description:

Resurfacing of U.S. 301 in southern Marion County.

Prior <2023: Future >2027: Total Project Cost:

\$758,364 \$0 \$3,812,861

Phase	Fund Category	Funding Source	2023	2024	2025	2026	2027	Total
CST	DDR	State	\$0	\$3,043,937	\$0	\$0	\$0	\$3,043,937
CST	DIH	State	\$0	\$10,560	\$0	\$0	\$0	\$10,560
Total:			\$0	\$3,054,497	\$0	\$0	\$0	\$3,054,497

Project: SR 45 (U.S. 41)/Williams Street from North of Citrus County Line to SW 110th Street

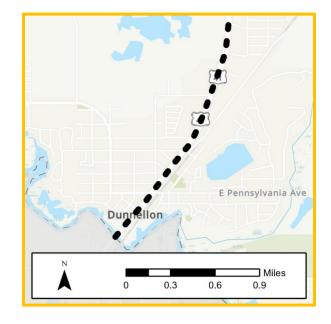
Project Type: Resurfacing

FM Number: 4485261

Lead Agency: FDOT

Length: 1.41 miles

LRTP (Page #): Goal 6, Objectives 6.2, 6.3 (15)



Description:

Resurfacing of U.S. 41 from north of the Citrus County Line to SW 110th Street in the City of Dunnellon.

Prior <2023: Future >2027: Total Project Cost:

\$0 \$0 \$4,937,992

Phase	Fund Category	Funding Source	2023	2024	2025	2026	2027	Total
PE	DDR	State	\$878,000	\$0	\$0	\$0	\$0	\$878,000
PE	DIH	State	\$10,000	\$0	\$0	\$0	\$0	\$10,000
CST	ACNR	Federal	\$0	\$0	\$3,653,002	\$0	\$0	\$3,653,002
CST	DDR	State	\$0	\$0	\$386,990	\$0	\$0	\$386,990
CST	DIH	State	\$0	\$0	\$10,000	\$0	\$0	\$10,000
Total:			\$888,000	\$0	\$4,049,992	\$0	\$0	\$4,937,992

Project: SR 200 (U.S. 301) from South of NE 175th Street to the Alachua County Line

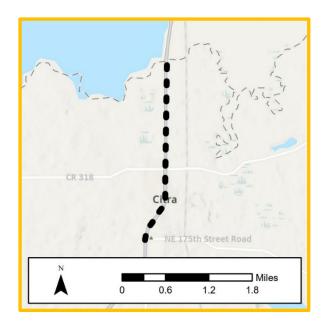
Project Type: Resurfacing

FM Number: 4452121

Lead Agency: FDOT

Length: 2.4 miles

LRTP (Page #): Goal 6: Objectives 6.2, 6.3 (15)



Description:

Resurfacing of U.S. 301 in northern Marion County.

Prior <2023: Future >2027: Total Project Cost:

\$954,950 \$0 \$5,684,639

Phase	Fund Category	Funding Source	2023	2024	2025	2026	2027	Total
CST	DDR	State	\$0	\$4,719,129	\$0	\$0	\$0	\$4,719,129
CST	DIH	State	\$0	\$10,560	\$0	\$0	\$0	\$10,560
Total:			\$0	\$4,729,689	\$0	\$0	\$0	\$4,729,689

Project: U.S. 27/U.S. 441/Abshiver Boulevard at CR 42

Project Type: Intersection

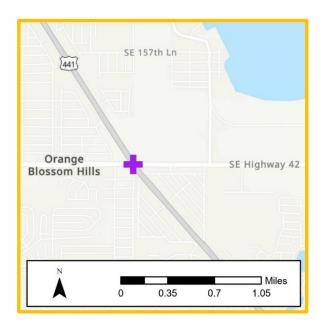
FM Number: 4456881

Lead Agency: FDOT

Length: 0.1 miles

LRTP (Page #): Goal 3, Objective 3.2 (14); Goal 6:

Objectives 6.5 (15)



Description:

Traffic signals and operational improvements at the intersection.

Prior <2023: Future >2027: Total Project Cost:

\$241,913 \$0 \$1,341,342

Phase	Fund Category	Funding Source	2023	2024	2025	2026	2027	Total
CST	ACSS	Federal	\$1,094,294	\$0	\$0	\$0	\$0	\$1,094,294
CST	DIH	State	\$5,135	\$0	\$0	\$0	\$0	\$5,135
Total:			\$1,099,429	\$0	\$0	\$0	\$0	\$1,099,429

Project: U.S. 441 at SR 464

Project Type: Intersection/Turn Lane

FM Number: 4336601

Lead Agency: FDOT

Length: 0.4 miles

LRTP (Page #): Goal 3, Objective 3.2 (14); Goal 6:

Objectives 6.1, 6.5 (15)



Description:

Traffic operational improvements at the Pine Avenue/SE 17th Street intersection, including the addition of a northbound left turn lane and a modified right turn lane.

Prior <2023: Future >2027: Total Project Cost:

\$1,506,337 \$0 \$4,783,636

Phase	Fund Category	Funding Source	2023	2024	2025	2026	2027	Total
CST	DDR	State	\$0	\$0	\$0	\$3,066,244	\$23,080	\$3,089,324
PE	DDR	State	\$0	\$0	\$160,000	\$0	\$0	\$160,000
CST	DIH	State	\$0	\$0	\$0	\$27,975	\$0	\$27,975
Total:			\$0	\$0	\$160,000	\$3,094,219	\$23,080	\$3,277,299

Project: U.S. 441 from SR 40 to SR 40A (Broadway)

Project Type: Intersection/Turn Lane

FM Number: 4336611

Lead Agency: FDOT

Length: 0.4 miles

LRTP (Page #): Goal 6: Objectives 6.1, 6.5 (15)



Description:

Extension of the northbound left-turn queue south to Broadway Street to increase storage capacity of the intersection.

Prior <2023: Future >2027: Total Project Cost:

\$6,398,450 \$0 \$6,416,217

Phase	Fund Category	Funding Source	2023	2024	2025	2026	2027	Total
CST	DDR	State	\$17,767	\$0	\$0	\$0	\$0	\$17,767
Total:			\$17,767	\$0	\$0	\$0	\$0	\$17,767



Project: CR 42 at SE 182nd Avenue Road

Project Type: Intersection/Turn Lane

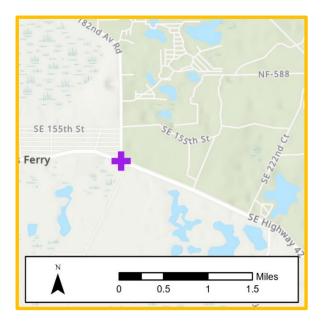
FM Number: 4348441

Lead Agency: Marion County

Length: 0.3 miles

LRTP (Page #): Goal 3, Objective 3.4 (14); Goal 6,

Objectives 6.1, 6.5 (15)



Description:

Construction of the eastbound left turn lane on CR 42 at the intersection with 182nd Avenue Road.

Prior <2023: Future >2027: Total Project Cost:

\$46,012 \$0 \$396,012

Phase	Fund Category	Funding Source	2023	2024	2025	2026	2027	Total
CST	ACSS	Federal	\$350,000	\$0	\$0	\$0	\$0	\$350,000
Total:			\$350,000	\$0	\$0	\$0	\$0	\$350,000

Project: CR 42 at SE 182nd Avenue Road

Project Type: Intersection/Turn Lane

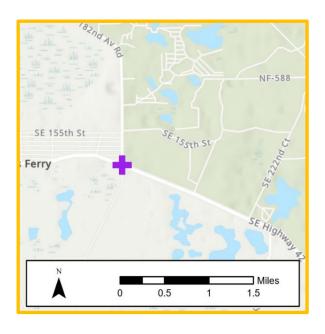
FM Number: 4348442

Lead Agency: FDOT

Length: 0.3 miles

LRTP (Page #): Goal 3, Objective 3.4 (14); Goal 6,

Objectives 6.1, 6.5 (15)



Description:

Construction of the eastbound left turn lane on CR 42 at the intersection with 182nd Avenue Road.

Prior <2023: Future >2027: Total Project Cost:

\$0 \$67,980

Phase	Fund Category	Funding Source	2023	2024	2025	2026	2027	Total
CST	ACSS	Federal	\$67,980	\$0	\$0	\$0	\$0	\$67,980
Total:			\$67,980	\$0	\$0	\$0	\$0	\$67,980

Project: CR 484 from SW 20th Avenue to CR 475A

Project Type: Interchange/Intersection

FM Number: 4336511

Lead Agency: FDOT

Length: 0.7 miles

LRTP (Page #): Goal 1, Objectives 1.2, 1.4 (14);

Goal 2, Objectives 2.1, 2.3 (14); Goal 3, Objectives 3.2, 3.4 (14); Goal 6, Objectives 6.1, 6.3, 6.5

(15)

SIS Project



Description:

Addition of turn lanes and turn lane extensions at the CR 484 interchange with I-75 and the CR 484/CR 475A intersection. Reconstruct westbound through lanes and modify the I-75 bridge to accommodate the widening. Bicycle and pedestrian facilities also part of project. Project will improve traffic flow and safety.

Prior <2023: Future >2027: Total Project Cost:

\$18,596,665 \$0 \$18,644,185

Phase	Fund Category	Funding Source	2023	2024	2025	2026	2027	Total
CST	ACFP	Federal	\$0	\$47,520	\$0	\$0	\$0	\$47,520
Total:			\$0	\$47,520	\$0	\$0	\$0	\$47,520

Project: CR 484 from SW 20th Avenue to CR 475A

Project Type: Interchange/Intersection

FM Number: 4336514

Lead Agency: FDOT

Length: 0.7 miles

LRTP (Page #): Goal 1, Objectives 1.2, 1.4 (14);

Goal 2, Objectives 2.1, 2.3 (14); Goal 3, Objectives 3.2, 3.4 (14); Goal 6, Objectives 6.1, 6.3, 6.5

(15)



Description:

Landscaping in support of project 4336511.

Prior <2023: Future >2027: Total Project Cost:

\$61,067 \$0 \$245,792

Phase	Fund Category	Funding Source	2023	2024	2025	2026	2027	Total
CST	SN	Federal	\$179,725	\$0	\$0	\$0	\$0	\$179,725
PE	SN	Federal	\$5,000	\$0	\$0	\$0	\$0	\$5,000
Total:			\$184,725	\$0	\$0	\$0	\$0	\$184,725

Project: CR 484 at the intersection of Marion Oaks Boulevard

Project Type: Intersection

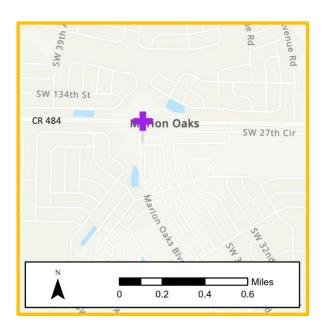
FM Number: 4492771

Lead Agency: Marion County

Length: 0.02 miles

LRTP (Page #): Goal 3, Objective 3.4 (14); Goal 6,

Objective 6.5 (15)



Description:

Improvements to the intersection of CR 484 at Marion Oaks Boulevard in unincorporated Marion County.

Prior <2023: Future >2027: Total Project Cost:

\$0 \$0 \$536,625

Phase	Fund Category	Funding Source	2023	2024	2025	2026	2027	Total
PE	LF	Local	\$60,795	\$0	\$0	\$0	\$0	\$60,795
CST	LF	Local	\$0	\$30,000	\$0	\$0	\$0	\$30,000
CST	SN	Federal	\$0	\$445,830	\$0	\$0	\$0	\$445,830
Total:			\$60,795	\$475,830	\$0	\$0	\$0	\$536,625

Project: CR 484 at SW 135th Street Road

Project Type: Intersection

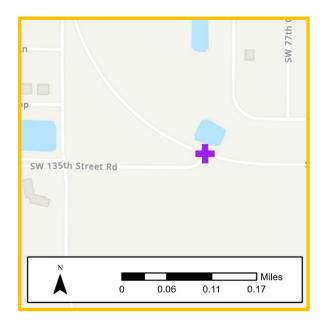
FM Number: 4493171

Lead Agency: Marion County

Length: 0.24 miles

LRTP (Page #): Goal 3, Objective 3.4 (14); Goal 6,

Objective 6.5 (15)



Description:

Improvements to the intersection of CR 484 at Marion Oaks Boulevard in unincorporated Marion County.

Prior <2023: Future >2027: Total Project Cost:

\$0 \$0 \$458,310

Phase	Fund Category	Funding Source	2023	2024	2025	2026	2027	Total
PE	LF	Local	\$88,705	\$0	\$0	\$0	\$0	\$88,705
CST	SN	Federal	\$0	\$369,605	\$0	\$0	\$0	\$369,605
Total:			\$88,705	\$369,605	\$0	\$0	\$0	\$458,310

Project: NE 8th Avenue from SR 40 to SR 492

Project Type: Roundabout

FM Number: 4494431

Lead Agency: City of Ocala

Length: 0.9 miles

LRTP (Page #): Goal 3, Objectives 3.2, 3.4 (14);



Description:

Construction of a roundabout on NE 8th Avenue in the City of Ocala.

Prior <2023: Future >2027: Total Project Cost:

\$0 \$0,4,452,800

Phase	Fund Category	Funding Source	2023	2024	2025	2026	2027	Total
CST	SL	Federal	\$0	\$0	\$0	\$0	\$4,452,800	\$4,452,800
Total:			\$0	\$0	\$0	\$0	\$4,452,800	\$4,452,800

Project: Emerald Road Extension from 92nd Loop to CR 424

Project Type: New Road Construction

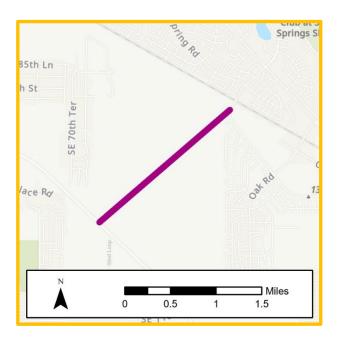
FM Number: 4503401

Lead Agency: Marion County

Length: 1.6 miles

LRTP (Page #): Goal 2, Objective 2.1; Goal 3,

Objective 3.2 (14);



Description:

Construction of a new roadway connection between 92nd Loop and CR 424 in unincorporated Marion County.

Prior <2023: Future >2027: Total Project Cost:

\$0 \$9,650,000

Phase	Fund Category	Funding Source	2023	2024	2025	2026	2027	Total
ROW	CIGP	State	\$325,000	\$0	\$0	\$0	\$0	\$325,000
ROW	LF	Local	\$325,000	\$0	\$0	\$0	\$0	\$325,000
CST	CIGP	State	\$4,370,763	\$0	\$0	\$0	\$0	\$4,370,763
CST	LF	Local	\$4,629,237	\$0	\$0	\$0	\$0	\$4,629,237
Total:			\$9,650,000	\$0	\$0	\$0	\$0	\$9,650,000

Project: NW 10th/NE 14th Street (SR 492) to NE 25th Avenue

Project Type: Traffic Signals

FM Number: 4476031

Lead Agency: FDOT

Length: 0.2 miles

LRTP (Page #): Goal 6, Objective 6.5 (15)



Description:

Replacement of traffic signals.

Prior <2023: Future >2027: Total Project Cost:

\$525,130 \$0 \$1,347,308

Phase	Fund Category	Funding Source	2023	2024	2025	2026	2027	Total
CST	ACSS	Federal	\$0	\$65,228	\$0	\$0	\$0	\$65,228
CST	LF	Local	\$0	\$174,240	\$0	\$0	\$0	\$174,240
CST	SL	Federal	\$0	\$528,000	\$0	\$0	\$0	\$528,000
CST	SN	Federal	\$0	\$54,710	\$0	\$0	\$0	\$54,710
Total:			\$0	\$822,178	\$0	\$0	\$0	\$822,178

Project: SE Abshier Boulevard from SE Hames Road to North of SE Agnew Road

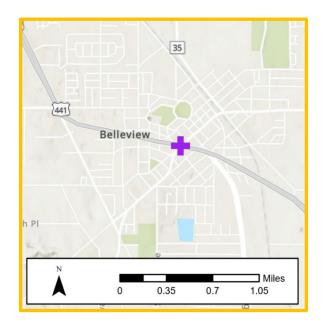
Project Type: Intersection

FM Number: 4457011

Lead Agency: FDOT

Length: 0.18 miles

LRTP (Page #): Goal 6, Objective 6.5 (15)



Description:

Traffic signal replacement and maintenance at the intersection.

Prior <2023: Future >2027: Total Project Cost:

\$471,378 \$0 \$2,533,518

Phase	Fund Category	Funding Source	2023	2024	2025	2026	2027	Total
CST	ACSS	Federal	\$151,868	\$0	\$0	\$0	\$0	\$151,868
CST	DDR	State	\$1,900,002	\$0	\$0	\$0	\$0	\$1,900,002
CST	DIH	State	\$10,270	\$0	\$0	\$0	\$0	\$10,270
Total:			\$2,062,140	\$0	\$0	\$0	\$0	\$2,062,140

Project: SW 60th Avenue from SW 54th Street to SECO Energy Driveway

Project Type: Intersection

FM Number: 4492611

Lead Agency: Marion County

Length: 0.44 miles

LRTP (Page #): Goal 3, Objective 3.4 (14); Goal 6,

Objective 6.5 (15)



Description:

Improvements to the intersection of CR 484 at Marion Oaks Boulevard in unincorporated Marion County.

Prior <2023: Future >2027: Total Project Cost:

\$0 \$0 \$247,061

Phase	Fund Category	Funding Source	2023	2024	2025	2026	2027	Total
PE	LF	Local	\$47,818	\$0	\$0	\$0	\$0	\$47,818
CST	SN	Federal	\$0	\$199,243	\$0	\$0	\$0	\$199,243
Total:			\$47,818	\$199,243	\$0	\$0	\$0	\$247,061

Project: SR 40 intersections at SW 40th Avenue and SW 27th Avenue

Project Type: Intersection/Turn Lane

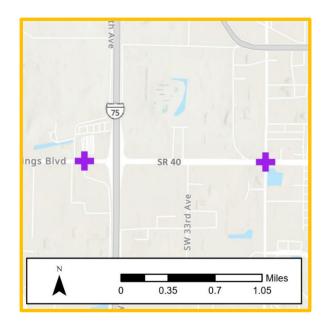
FM Number: 4336521

Lead Agency: FDOT

Length: 1.3 miles

LRTP (Page #): Goal 3, Objective 3.4(14); Goal 6,

Objectives 6.1, 6.5 (15)



Description:

Improvement of traffic operations at the intersections by extending left turn lanes along both directions at the I-75 interchange; dual left-turn lanes and a right turn lane for the northbound and southbound I-75 ramps; create dual left turn lanes to all approaches at the SW 27th Avenue intersection and an exclusive right turn lane for eastbound SR 40 onto southbound SW 27th Avenue.

Prior <2023: Future >2027: Total Project Cost:

\$5,146,723 \$0 *\$6,546,377

Phase	Fund Category	Funding Source	2023	2024	2025	2026	2027	Total
ROW	DIH	State	\$30,000	\$0	\$0	\$0	\$0	\$30,000
ROW	SL	Federal	\$1,122,500	\$247,154	\$0	\$0	\$0	\$1,369,654
Total:			\$1,152,500	\$247,154	\$0	\$0	\$0	\$1,399,654

^{*}Total project cost estimate: \$10.1 million

Project: SR 200 from I-75 to U.S. 301

Project Type: Resurfacing

FM Number: 4392341

Lead Agency: FDOT

Length: 3.2 miles

LRTP (Page #): Goal 6, Objectives 6.2, 6.3 (15)



Description:

Resurfacing of SR 200 (College Road) from I-75 to U.S. 301 (Pine Avenue).

Prior <2023: Future >2027: Total Project Cost:

\$826,412 \$0 \$14,171,399

Phase	Fund Category	Funding Source	2023	2024	2025	2026	2027	Total
CST	DDR	State	\$6,438,783	\$0	\$0	\$0	\$0	\$6,438,783
CST	DIH	State	\$10,270	\$0	\$0	\$0	\$0	\$10,270
CST	DS	State	\$2,292,309	\$0	\$0	\$0	\$0	\$2,292,309
CST	SA	Federal	\$3,712,443	\$0	\$0	\$0	\$0	\$3,712,443
CST	SL	Federal	\$891,182	\$0	\$0	\$0	\$0	\$891,182
Total:			\$13,344,987	\$0	\$0	\$0	\$0	\$13,344,987

Project: SR 326 from NW 12th Avenue to SR 40

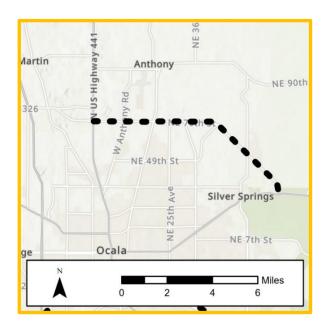
Project Type: Resurfacing

FM Number: 4452171

Lead Agency: FDOT

Length: 8.4 miles

LRTP (Page #): Goal 6, Objectives 6.2, 6.3 (15)



Description:

Resurfacing of SR 326 from east of US 441/301 to SR 40.

Prior <2023: Future >2027: Total Project Cost:

\$1,185,308 \$0 \$13,061,238

Phase	Fund Category	Funding Source	2023	2024	2025	2026	2027	Total
CST	ACNR	Federal	\$8,852,307	\$0	\$0	\$0	\$0	\$8,852,307
CST	DDR	State	\$1,412,976	\$0	\$0	\$0	\$0	\$1,412,976
CST	DIH	State	\$10,270	\$0	\$0	\$0	\$0	\$10,270
CST	DS	State	\$402,640	\$0	\$0	\$0	\$0	\$402,640
CST	SL	Federal	\$1,197,737	\$0	\$0	\$0	\$0	\$1,197,737
Total:			\$11,875,930	\$0	\$0	\$0	\$0	\$11,875,930

Project: SR 464 from SR 500 (U.S. 27/U.S. 301) to SR 35

Project Type: Resurfacing

FM Number: 4411411

Lead Agency: FDOT

Length: 5.9 miles

LRTP (Page #): Goal 1, Objectives 1.2, 1.4 (14);

Goal 3, Objective 3.4(14); Goal 6,

Objectives 6.2, 6.3 (15)



Description:

Resurfacing of SR 464 (SE 17th Avenue, SE Maricamp Road), including traffic signal upgrades, Americans with Disability Act (ADA) improvements, intersection street lighting, bus stop improvements, sidewalk installation and addition of bike lanes and paved shoulders.

Prior <2023: Future >2027: Total Project Cost:

\$2,880,151 \$0 \$24,525,123

Phase	Fund Category	Funding Source	2023	2024	2025	2026	2027	Total
CST	DDR	State	\$7,623,175	\$0	\$0	\$0	\$0	\$7,623,175
CST	DS	State	\$4,480,227	\$0	\$0	\$0	\$0	\$4,480,227
CST	SA	Federal	\$7,235,763	\$0	\$0	\$0	\$0	\$7,235,763
CST	SL	Federal	\$2,305,807	\$0	\$0	\$0	\$0	\$2,305,807
Total:			\$21,644,972	\$0	\$0	\$0	\$0	\$21,644,972

Project: SR 492 over CSX Railroad Line

Project Type: Bridge Repair/Rehabilitation

FM Number: 4489241

Lead Agency: FDOT

Length: 0.10 miles

LRTP (Page #): Goal 6, Objective 6.3 (15)



Description:

Bridge and bridge deck repair and rehabilitation on SR 492/Bonnie Heath Boulevard over the CSX Railroad Line in the City of Ocala.

Prior <2023: Future >2027: Total Project Cost:

\$45,595 \$0 \$436,844

Phase	Fund Category	Funding Source	2023	2024	2025	2026	2027	Total
CST	BRRP	State	\$387,195	\$0	\$0	\$0	\$0	\$387,195
CST	DIH	State	\$2,054	\$0	\$0	\$0	\$0	\$2,054
PE	DIH	State	\$2,000	\$0	\$0	\$0	\$0	\$2,000
Total:			\$391,249	\$0	\$0	\$0	\$0	\$391,249

Project: NW 44th Street from SR 40 to NW 11th Street

Project Type: New Road Construction

FM Number: 4355473

Lead Agency: City of Ocala

Length: 0.80 miles

LRTP (Page #): Goal 2, Objective 2.1; Objective

2.3; Goal 3, Objective 3.2 (14);



Description:

Construction of a new four-lane roadway connection from SR 40 to NW 11th Street.

Prior <2023: Future >2027: Total Project Cost:

\$0 \$9,000,000

Phase	Fund Category	Funding Source	2023	2024	2025	2026	2027	Total
CST	GR 23	State	\$8,000,000	\$0	\$0	\$0	\$0	\$8,000,000
CST	LF	Local	\$1,000,000	\$0	\$0	\$0	\$0	\$1,000,000
Total:			\$9,000,000	\$0	\$0	\$0	\$0	\$9,000,000



Project: Downtown Ocala Trail from SE Osceola Avenue to Silver Springs State Park

Project Type: Bike Path/Trail

FM Number: 4367561

Lead Agency: City of Ocala

Length: 7 miles

LRTP (Page #): Goal 1, Objectives 1.2, 1.4 (14);

Goal 3, Objective 3.2 (14); Goal 5,

Objective 5.4 (15)



Description:

Designate and construct an 8-foot to 12-foot multi-use trail from downtown Ocala to Silver Springs State Park. Sections of the trail may be combined with existing roadways used by vehicular traffic.

Prior <2023: Future >2027: Total Project Cost:

\$0 \$0 \$253,001

Phase	Fund Category	Funding Source	2023	2024	2025	2026	2027	Total
PE	TALL	Federal	\$0	\$0	\$253,001	\$0	\$0	\$253,001
Total:			\$0	\$0	\$253,001	\$0	\$0	\$253,001

^{*}Total project cost estimate: \$1.25 million

Project: Pruitt Trail from SR 200 to Pruitt Trailhead

Project Type: Bike Path and Trail

FM Number: 4354842

Lead Agency: Marion County

Length: 5.5 miles

LRTP (Page #): Goal 1, Objectives 1.2, 1.4 (14);

Goal 5, Objective 5.4 (15)



Description:

Construct 12-foot wide multi-use trail from SR 200 to the Pruitt Trailhead, south of CR 484.

Prior <2023: Future >2027: Total Project Cost:

\$0 \$0,158,000

Phase	Fund Category	Funding Source	2023	2024	2025	2026	2027	Total
CST	SL	Federal	\$0	\$0	\$0	\$460,700	\$0	\$460,700
CST	SN	Federal	\$0	\$0	\$0	\$561,853	\$0	\$561,853
CST	TALL	Federal	\$0	\$0	\$0	\$622,203	\$0	\$622,203
CST	TALT	Federal	\$0	\$0	\$0	\$513,244	\$0	\$513,244
Total:			\$0	\$0	\$0	\$2,158,000	\$0	\$2,158,000

Project: Silver Springs State Park Pedestrian Bridges

Project Type: Pedestrian Bridges

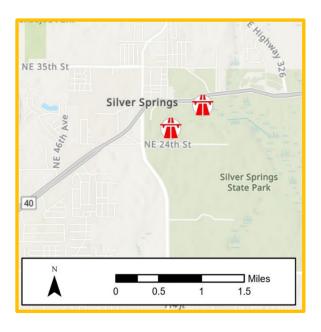
FM Number: 4261791

Lead Agency: FDOT

Length: N/A

LRTP (Page #): Goal 1, Objectives 1.2, 1.4 (14);

Goal 5, Objective 5.4 (15)



Description:

Construction of two eight-foot wide pedestrian bridges and boardwalks along the tributaries of the Silver River within Silver Springs State Park.

Prior <2023: Future >2027: Total Project Cost:

\$1,484,867 \$0 \$5,150,306

Phase	Fund Category	Funding Source	2023	2024	2025	2026	2027	Total
CST	DIH	State	\$0	\$5,280	\$0	\$0	\$0	\$5,280
CST	SL	Federal	\$0	\$1,872,596	\$0	\$0	\$0	\$1,872,596
CST	TALL	Federal	\$0	\$11,289	\$0	\$0	\$0	\$11,289
CST	TALN	Federal	\$0	\$166,133	\$0	\$0	\$0	\$166,133
CST	TALT	Federal	\$0	\$1,610,141	\$0	\$0	\$0	\$1,610,141
Total:			\$0	\$3,665,439	\$0	\$0	\$0	\$3,665,439

Project: SR 40/Silver Springs Boulevard from NW 27th Avenue to SW 7th Avenue

Project Type: Sidewalk

FM Number: 4375962

Lead Agency: FDOT

Length: N/A

LRTP (Page #): Goal 1, Objectives 1.2, 1.4 (14);

Goal 3, Objective 3.2 (14)



Description:

Construction of new sidewalks on SR 40 (Silver Springs Boulevard).

Prior <2023: Future >2027: Total Project Cost:

\$434,029 \$0 \$1,343,308

Phase	Fund Category	Funding Source	2023	2024	2025	2026	2027	Total
CST	DIH	State	\$10,270	\$0	\$0	\$0	\$0	\$10,270
CST	SL	Federal	\$899,009	\$0	\$0	\$0	\$0	\$899,009
Total:			\$909,279	\$0	\$0	\$0	\$0	\$909,279

Project: SR 25/U.S. 441/SR 500 from SR 35/SE Baseline Road to SR 200/SW 10th Street

Project Type: Sidewalks/Bike

FM Number: 4392382

Lead Agency: FDOT

Length: 10.6 miles

LRTP (Page #): Goal 1, Objectives 1.2; Goal 3,

Objective 3.2 (14)



Description:

Addition of bike lanes and sidewalks to the resurfacing project on US 441/301.

Prior <2023: Future >2027: Total Project Cost:

\$1,697,850 \$0 \$4,673,028

Phase	Fund Category	Funding Source	2023	2024	2025	2026	2027	Total
CST	DDR	State	\$0	\$0	\$2,975,178	\$0	\$0	\$2,975,178
Total:			\$0	\$0	\$2,975,178	\$0	\$0	\$2,975,178

Project: Dunnellon Trail from River View to Rainbow River Bridge

Project Type: Bike Path/Trail

FM Number: 4509181

Lead Agency: Marion County

Length: 0.82 miles

LRTP (Page #): Goal 1, Objectives 1.2, 1.4 (13);

Goal 3, Objective 3.2 (14)



Description:

Construction of a multi-use trail and safety barrier separation on CR 484 (Pennsylvania Avenue) in the City of Dunnellon.

Prior <2023: Future >2027: Total Project Cost:

\$0 \$0,537,000

Phase	Fund Category	Funding Source	2023	2024	2025	2026	2027	Total
PE	GR23	State	\$375,000	\$0	\$0	\$0	\$0	\$375,000
CST	GR23	State	\$2,162,000	\$0	\$0	\$0	\$0	\$2,162,000
Total:			\$2,537,000	\$0	\$0	\$0	\$0	\$2,537,000



Project: Marion County Airport Runway Improvements

Project Type: Airport

FM Number: 4384171

Lead Agency: Marion County

Length: N/A

LRTP (Page #): Goal 6, Objective 6.2 (15)



Description:

Runway improvements to the Marion County Airport at Dunnellon Field.

Prior <2023: Future >2027: Total Project Cost:

\$0 \$0 \$437,500

Phase	Fund Category	Funding Source	2023	2024	2025	2026	2027	Total
CAP	DDR	State	\$0	\$350,000	\$0	\$0	\$0	\$350,000
CAP	LF	Local	\$0	\$87,500	\$0	\$0	\$0	\$87,500
Total:			\$0	\$437,500	\$0	\$0	\$0	\$437,500

Project: Marion County Airport Airfield Pavement Improvements

Project Type: Airport

FM Number: 4384271

Lead Agency: Marion County

Length: N/A

LRTP (Page #): Goal 6, Objective 6.2 (15)



Description:

Airport pavement improvements.

Prior <2023: Future >2027: Total Project Cost:

\$0 \$2,500,000

Phase	Fund Category	Funding Source	2023	2024	2025	2026	2027	Total
CAP	DPTO	State	\$0	\$0	\$200,000	\$0	\$0	\$200,000
CAP	FAA	Federal	\$0	\$0	\$2,250,000	\$0	\$0	\$2,250,000
CAP	LF	Local	\$0	\$0	\$50,000	\$0	\$0	\$50,000
Total:			\$0	\$0	\$2,500,000	\$0	\$0	\$2,500,000

Project: Marion County Airport Fuel System

Project Type: Airport

FM Number: 4497601

Lead Agency: Marion County

Length: N/A

LRTP (Page #): Goal 6, Objective 6.2 (15)



Description:

Airport improvements to the fuel system.

Prior <2023: Future >2027: Total Project Cost:

\$0 \$0 \$312,500

Phase	Fund Category	Funding Source	2023	2024	2025	2026	2027	Total
CAP	DDR	State	\$250,000	\$0	\$0	\$0	\$0	\$250,000
CAP	LF	Local	\$62,500	\$0	\$0	\$0	\$0	\$62,500
Total:			\$312,500	\$0	\$0	\$0	\$0	\$312,500

Project: Marion County Airport Hangar

Project Type: Airport

FM Number: 4497741

Lead Agency: Marion County

Length: N/A

LRTP (Page #): Goal 6, Objective 6.2 (15)



Description:

Improvements to the airport hangar.

Prior <2023: Future >2027: Total Project Cost:

\$0 \$2,500,000

Phase	Fund Category	Funding Source	2023	2024	2025	2026	2027	Total
CAP	DDR	State	\$0	\$0	\$1,237,596	\$0	\$0	\$1,237,596
CAP	DPTO	State	\$0	\$0	\$762,404	\$0	\$0	\$762,404
CAP	LF	Local	\$0	\$0	\$500,000	\$0	\$0	\$500,000
Total:			\$0	\$0	\$2,500,000	\$0	\$0	\$2,500,000

Project: Ocala International Airport Pavement Rehabilitation

Project Type: Airport

FM Number: 4407801

Lead Agency: City of Ocala

Length: N/A

LRTP (Page #): Goal 6, Objective 6.2 (15)



Description:

Airfield pavement rehabilitation project.

Prior <2023: Future >2027: Total Project Cost:

\$0 \$1,500,000

Phase	Fund Category	Funding Source	2023	2024	2025	2026	2027	Total
CAP	DDR	State	\$0	\$1,200,000	\$0	\$0	\$0	\$1,200,000
CAP	LF	Local	\$0	\$300,000	\$0	\$0	\$0	\$300,000
Total:			\$0	\$1,500,000	\$0	\$0	\$0	\$1,500,000

Project: Ocala International Airport ARFF Building

Project Type: Airport

FM Number: 4485751

Lead Agency: City of Ocala

Length: N/A

LRTP (Page #): Goal 6, Objective 6.2 (15)



Description:

Airport Rescue and Fire Fighting (ARFF) Building.

Prior <2023: Future >2027: Total Project Cost:

\$0 \$1,000,000

Phase	Fund Category	Funding Source	2023	2024	2025	2026	2027	Total
CAP	DDR	State	\$0	\$0	\$0	\$0	\$800,000	\$800,000
CAP	LF	Local	\$0	\$0	\$0	\$0	\$200,000	\$200,000
Total:			\$0	\$0	\$0	\$0	\$1,000,000	\$1,000,000

Project: Ocala International Airport Hanger Development

Project Type: Airport

FM Number: 4498581

Lead Agency: City of Ocala

Length: N/A

LRTP (Page #): Goal 6, Objective 6.2 (15)



Description:

Airport hangar improvements.

Prior <2023: Future >2027: Total Project Cost:

\$0 \$1,875,000

Phase	Fund Category	Funding Source	2023	2024	2025	2026	2027	Total
CAP	DDR	State	\$1,500,000	\$0	\$0	\$0	\$0	\$1,500,000
CAP	LF	Local	\$375,000	\$0	\$0	\$0	\$0	\$375,000
Total:			\$1,875,000	\$0	\$0	\$0	\$0	\$1,875,000

Project: Ocala International Airport Hangar

Project Type: Airport

FM Number: 4448771

Lead Agency: City of Ocala

Length: N/A

LRTP (Page #): Goal 6, Objective 6.2 (15)



Description:

Airport hangar improvements.

Prior <2023: Future >2027: Total Project Cost:

\$0 \$1,250,000

Phase	Fund Category	Funding Source	2023	2024	2025	2026	2027	Total
CAP	DDR	State	\$0	\$0	\$1,000,000	\$0	\$0	\$1,000,000
CAP	LF	Local	\$0	\$0	\$250,000	\$0	\$0	\$250,000
Total:			\$0	\$0	\$1,250,000	\$0	\$0	\$1,250,000

Project: Ocala International Airport Taxiway Improvements

Project Type: Airport

FM Number: 4384771

Lead Agency: City of Ocala

Length: N/A

LRTP (Page #): Goal 6, Objective 6.2 (15)



Description:

Airport taxiway improvements.

Prior <2023: Future >2027: Total Project Cost:

\$0 \$6,500,000

Phase	Fund Category	Funding Source	2023	2024	2025	2026	2027	Total
CAP	DDR	State	\$0	\$0	\$0	\$520,000	\$0	\$520,000
CAP	FAA	Federal	\$0	\$0	\$0	\$5,850,000	\$0	\$5,850,000
CAP	LF	Local	\$0	\$0	\$0	\$130,000	\$0	\$130,000
Total:			\$0	\$0	\$0	\$6,500,000	\$0	\$6,500,000



Project: Marion-SunTran Block Grant Operating Assistance

Project Type: Transit

FM Number: 4424551

Lead Agency: City of Ocala

Length: N/A

LRTP (Page #): Goal 1, Objectives 1.1, 1.3, 1.4

(14)



Description:

Grant for SunTran operating assistance in support of fixed route service.

Prior <2023: Future >2027: Total Project Cost:

\$0 \$0,7790,538

Phase	Fund Category	Funding Source	2023	2024	2025	2026	2027	Total
OPS	DPTO	State	\$733,602	\$755,610	\$778,278	\$801,626	\$825,675	\$3,894,791
OPS	LF	Local	\$733,602	\$755,610	\$779,279	\$801,626	\$825,675	\$3,895,792
Total:			\$1,467,204	\$1,511,220	\$1,557,557	\$1,603,252	\$1,651,350	\$7,790,583

Project: SunTran/Ocala/Marion Urban Capital/Urban Fixed Route FTA Section 5307-2009

Project Type: Transit

FM Number: 4271882

Lead Agency: City of Ocala

Length: N/A

LRTP (Page #): Goal 1, Objectives 1.1, 1.3, 1.4

(14)



Description:

Grant for SunTran fixed route operational and capital.

Prior <2023: Future >2027: Total Project Cost:

\$20,277,171 \$0 \$56,630,300

Phase	Fund Category	Funding Source	2023	2024	2025	2026	2027	Total
CAP	FTA	Federal	\$18,688,918	\$2,541,196	\$2,617,431	\$2,617,431	\$2,617,431	\$29,082,407
CAP	LF	Local	\$4,672,229	\$635,299	\$654,398	\$654,398	\$654,398	\$7,270,722
Total:			\$23,361,147	\$3,176,495	\$3,271,829	\$3,271,829	\$3,271,829	\$36,353,129

Project: Marion Senior Services Section 5311 Rural Transportation

Project Type: Transit

FM Number: 4424601

Lead Agency: Marion Transit

Length: N/A

LRTP (Page #): Goal 1, Objectives 1.1, 1.3. 1.4

(14)



Description:

Section 5311 operating and administrative grant assistance.

Prior <2023: Future >2027: Total Project Cost:

\$0 \$7,612,386

Phase	Fund Category	Funding Source	2023	2024	2025	2026	2027	Total
OPS	DU	Federal	\$0	\$909,849	\$937,146	\$965,259	\$993,939	\$3,806,193
OPS	LF	Local	\$0	\$909,849	\$937,146	\$965,259	\$993,939	\$3,806,193
Total:			\$0	\$1,819,698	\$1,874,292	\$1,930,518	\$1,987,878	\$7,612,386

Project: Ocala/Marion Urban Area FY 2022/2023 to 2023/2024 UPWP

Project Type: Transportation Planning

FM Number: 4393314

Lead Agency: Ocala/Marion TPO

Length: N/A

LRTP (Page #): N/A



Description:

TPO Unified Planning Work Program (UPWP) Consolidated Planning Grant (CPG), including Federal Highway Administration Planning (PL-112) and Federal Transit Administration (FTA) grant funding for FY 2022/23 and FY 2023/24.

Prior <2023: Future >2027: Total Project Cost:

\$0 \$1,568,699

Phase	Fund Category	Funding Source	2023	2024	2025	2026	2027	Total
PLN	PL	Federal	\$898,984	\$669,715	\$0	\$0	\$0	\$1,568,699
Total:			\$898,984	\$669,715	\$0	\$0	\$0	\$1,568,699

Project: Ocala/Marion Urban Area FY 2024/2025 to 2025/2026 UPWP

Project Type: Transportation Planning

FM Number: 4393315

Lead Agency: Ocala/Marion TPO

Length: N/A

LRTP (Page #): N/A



Description:

TPO Unified Planning Work Program (UPWP) Consolidated Planning Grant (CPG), including Federal Highway Administration Planning (PL-112) and Federal Transit Administration (FTA) grant funding for FY 2024/25 and FY 2025/26.

Prior <2023: Future >2027: Total Project Cost:

\$0 \$1,359,839

Pha	ase	Fund Category	Funding Source	2023	2024	2025	2026	2027	Total
PL	.N	PL	Federal	\$0	\$0	\$676,473	\$683,366	\$0	\$1,359,839
Tot	al:			\$0	\$0	\$676,473	\$683,366	\$0	\$1,359,839

Project: Ocala/Marion Urban Area FY 2026/2027 to 2027/2028 UPWP

Project Type: Transportation Planning

FM Number: 4393316

Lead Agency: Ocala/Marion TPO

Length: N/A

LRTP (Page #): N/A




Description:

TPO Unified Planning Work Program (UPWP) Consolidated Planning Grant (CPG), including Federal Highway Administration Planning (PL-112) and Federal Transit Administration (FTA) grant funding for FY 2026/27 and FY 2027/28.

Prior <2023: Future >2027: Total Project Cost:

\$0 \$0\$\$683,366

Ph	ase	Fund Category	Funding Source	2023	2024	2025	2026	2027	Total
Pl	_N	PL	Federal	\$0	\$0	\$0	\$0	\$683,366	\$683,366
To	tal:			\$0	\$0	\$0	\$0	\$683,366	\$683,366



Project: Aesthetics Area Wide

Project Type: Routine Maintenance

FM Number: 4466911

Lead Agency: FDOT

Length: N/A

LRTP (Page #): Goal 6, Objective 6.3 (15)



Description:

Routine aesthetic maintenance.

Prior <2023: Future >2027: Total Project Cost:

\$1,721,305 \$0 \$2,571,305

Phase	Fund Category	Funding Source	2023	2024	2025	2026	2027	Total
MNT	D	State	\$850,000	\$0	\$0	\$0	\$0	\$850,000
Total:			\$850,000	\$0	\$0	\$0	\$0	\$850,000

Project: Asphalt Resurfacing Various Locations

Project Type: Routine Maintenance

FM Number: 4233912

Lead Agency: FDOT

Length: N/A

LRTP (Page #): Goal 6, Objective 6.3 (15)



Description:

Routine resurfacing maintenance.

Prior <2023: Future >2027: Total Project Cost:

\$4,542,202 \$0 \$4,742,202

Phase	Fund Category	Funding Source	2023	2024	2025	2026	2027	Total
MNT	D	State	\$200,000	\$0	\$0	\$0	\$0	\$200,000
Total:			\$200,000	\$0	\$0	\$0	\$0	\$200,000

Project: Asset Maintenance Marion County

Project Type: Routine Maintenance

FM Number: 4469101

Lead Agency: FDOT

Length: N/A

LRTP (Page #): Goal 6, Objective 6.3 (15)



Description:

Ongoing asset management.

Prior <2023: Future >2027: Total Project Cost:

\$3,964,905 \$0 \$19,627,885

Phase	Fund Category	Funding Source	2023	2024	2025	2026	2027	Total
MNT	D	State	\$3,132,596	\$3,132,596	\$3,132,596	\$3,132,596	\$3,132,596	\$15,662,980
Total:			\$3,132,596	\$3,132,596	\$3,132,596	\$3,132,596	\$3,132,596	\$15,662,980

Project: Unpaved Shoulder Repair

Project Type: Routine Maintenance

FM Number: 4291781

Lead Agency: FDOT

Length: N/A

LRTP (Page #): Goal 6, Objective 6.3 (15)



Description:

Routine maintenance to unpaved shoulders.

Prior <2023: Future >2027: Total Project Cost:

\$1,564,038 \$0 \$1,784,038

Phase	Fund Category	Funding Source	2023	2024	2025	2026	2027	Total
MNT	D	State	\$220,000	\$0	\$0	\$0	\$0	\$220,000
Total:			\$220,000	\$0	\$0	\$0	\$0	\$220,000

Project: City of Ocala MOA

Project Type: Routine Maintenance

FM Number: 4427381

Lead Agency: City of Ocala

Length: N/A

LRTP (Page #): Goal 6, Objective 6.3 (15)



Description:

Routine maintenance.

Prior <2023: Future >2027: Total Project Cost:

\$92,850 \$0 \$192,850

Phase	Fund Category	Funding Source	2023	2024	2025	2026	2027	Total
MNT	D	State	\$0	\$50,000	\$0	\$0	\$50,000	\$100,000
Total:			\$0	\$50,000	\$0	\$0	\$50,000	\$100,000

Project: Lighting Agreements

Project Type: Routine Maintenance

FM Number: 4136153

Lead Agency: FDOT

Length: N/A

LRTP (Page #): Goal 6, Objective 6.3 (15)



Description:

Routine and ongoing lighting maintenance.

Prior <2023: Future >2027: Total Project Cost:

\$5,424,277 \$0 \$7,708,899

Phase	Fund Category	Funding Source	2023	2024	2025	2026	2027	Total
MNT	D	State	\$433,240	\$441,220	\$454,457	\$468,088	\$487,617	\$2,284,622
Total:			\$433,240	\$441,220	\$454,457	\$468,088	\$487,617	\$2,284,622

Project: Marion Primary In-House

Project Type: Routine Maintenance

FM Number: 4181071

Lead Agency: FDOT

Length: N/A

LRTP (Page #): Goal 6, Objective 6.3 (15)



Description:

Routine maintenance.

Prior <2023: Future >2027: Total Project Cost:

\$40,439,904 \$0 \$49,599,769

Phase	Fund Category	Funding Source	2023	2024	2025	2026	2027	Total
MNT	D	State	\$1,831,973	\$1,831,973	\$1,831,973	\$1,831,973	\$1,831,973	\$9,159,865
Total:			\$1,831,973	\$1,831,973	\$1,831,973	\$1,831,973	\$1,831,973	\$9,159,865

Project: I-75 ITS Communication

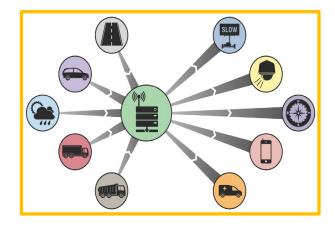
Project Type: ITS Communication System

FM Number: 4497641

Lead Agency: FDOT

Length: 24.1 miles

LRTP (Page #): Goal 6, Objective 6.1 (15)



SIS Project

Description:

Intelligent Transportation System (ITS) communication system installation on 24.1 miles of I-75 in Marion County from Mile Marker 325 to 349.

Prior <2023: Future >2027: Total Project Cost:

\$185,856 \$0 \$1,140,212

Phase	Fund Category	Funding Source	2023	2024	2025	2026	2027	Total
CST	ACFP	Federal	\$949,221	\$0	\$0	\$0	\$0	\$949,221
CST	DIH	State	\$5,135	\$0	\$0	\$0	\$0	\$5,135
Total:			\$954,356	\$0	\$0	\$0	\$0	\$954,356

Project: Ocala Operations Center Demo of Old Buildings

Project Type: Fixed Capital Outlay

FM Number: 4501651

Lead Agency: FDOT

Length: N/A

LRTP (Page #): N/A



Description:

Fixed capital outlay for demolition of old buildings.

Prior <2023: Future >2027: Total Project Cost:

\$0 \$100,000

Phase	Fund Category	Funding Source	2023	2024	2025	2026	2027	Total
MNT	D	State	\$0	\$100,000	\$0	\$0	\$0	\$100,000
Total:			\$0	\$100,000	\$0	\$0	\$0	\$100,000

Project: Ocala Operations Center Construction Renovation

Project Type: Fixed Capital Outlay

FM Number: 4501251

Lead Agency: FDOT

Length: N/A

LRTP (Page #): N/A



Description:

Fixed capital outlay for Operations Center Construction Renovation project.

Prior <2023: Future >2027: Total Project Cost:

\$0 \$5,536,100

Phase	Fund Category	Funding Source	2023	2024	2025	2026	2027	Total
PE	FCO	State	\$534,900	\$0	\$0	\$0	\$0	\$534,900
CST	FCO	State	\$5,001,200	\$0	\$0	\$0	\$0	\$5,001,200
Total:			\$5,536,100	\$0	\$0	\$0	\$0	\$5,536,100

Project: Ocala Operations Center Security – Integrated Electronic Security Systems on Gate

Project Type: Fixed Capital Outlay

FM Number: 4501681

Lead Agency: FDOT

Length: N/A

LRTP (Page #): N/A



Description:

Fixed capital outlay for Ocala Operations building security.

Prior <2023: Future >2027: Total Project Cost:

\$0 \$9,000

Phase	Fund Category	Funding Source	2023	2024	2025	2026	2027	Total
CST	FCO	State	\$9,000	\$0	\$0	\$0	\$0	\$9,000
Total:			\$9,000	\$0	\$0	\$0	\$0	\$9,000

Project: Ocala Operations Center Security – Fencing/Gate Updates

Project Type: Fixed Capital Outlay

FM Number: 4501691

Lead Agency: FDOT

Length: N/A

LRTP (Page #): N/A



Description:

Fixed capital outlay for Ocala Operations building fencing/gate security updates.

Prior <2023: Future >2027: Total Project Cost:

\$0 \$0,000

Phase	Fund Category	Funding Source	2023	2024	2025	2026	2027	Total
CST	FCO	State	\$70,000	\$0	\$0	\$0	\$0	\$70,000
Total:			\$70,000	\$0	\$0	\$0	\$0	\$70,000

APPENDIX

APPENDIX A: List of Figures

Figure 1: Map of TPO Planning Area	Page 6
Figure 2: Safety Performance Measure Targets and Results	Page 15
Figure 3: Performance Measure Targets and Results – Pavement and Bridge Condition	Page 16
Figure 4: Performance Measure Targets and Results – System Performance	Page 17
Figure 5: Performance Measure Targets and Results – Transit Asset Management	Page 18
Figure 6: Performance Measure Targets and Results – Transit Safety Targets	Page 19
Figure 7: List of Funding Categories and Associated Funding Sources	Page 21
Figure 8: 5-Year Summary of Total Funding by Category and Fiscal Year	Page 22
Figure 9: 5-Year Funding Summary by Source	Page 23
Figure 10: 2022 List of Priority Projects (LOPP), Top 20 Priorities	Page 26
Figure 11: Project Phase/Activity and Information Acronym List	Page 28

APPENDIX B: List of Federally Obligagted Projects	



Website: Ocalamariontpo.org

Transportation Improvement Program

Fiscal Years 2021/2022 to 2025/2026

Federal Obligations Report

October 1, 2020 to September 30, 2021



Annual Listing of Federally Obligated Projects

Summary

On an annual basis, per Title 23, United States Code (USC) 450.334, the Ocala Marion Transportation Planning Organization (TPO) is required to provide a summary listing of projects for which federal funds have been *obligated in the preceding federal fiscal year (FFY) from October 1 to September 30. The Florida Department of Transportation (FDOT) assists the TPO in complying with this federal requirement by providing a detailed report of federal project obligations for Marion County. The report is included each year as an amendment to the current Transportation Improvement Program (TIP).

A net total of \$26,342,420 of federal funds were obligated in FFY 2021 on 30 transportation projects and programs in Marion County. The following summary report and detailed obligation document provide a listing of the federally obligated projects by phases and funding sources.

*Obligation is the legal commitment by the Federal government to pay or reimburse a State or other entity for the Federal share of a project's eligible cost. Obligated projects have been authorized by the federal government and funds have been approved for reimbursement. Funding for projects can in some cases also be de-obligated. Funding previously obligated is removed from a project due to changes such as cost, delay or cancellation.

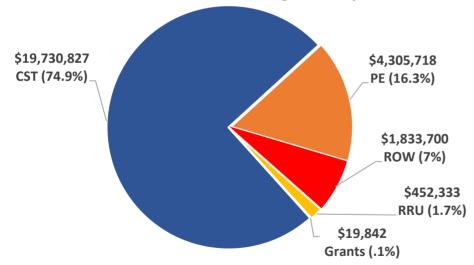
Annual Listing of Federally Obligated Projects - Marion County Federal Fiscal Year (FFY) 2021 October 1, 2020 - September 30, 2021

FM NUMBER	PROJECT AND DESCRIPTION	PHASE	LENGTH	FFY 2021 TOTAL
238648 1	SR 45 (US 41) FROM SW 110TH ST TO NORTH OF SR 40 WIDENING	PE	4.1	\$500,000
410674 2	SR 40 FROM END OF 4 LANES TO EAST OF CR 314 WIDENING	ROW	5.3	\$1,815,764
		PE	5.3	\$20,000
426179 1	SILVER SPRINGS STATE PARK PEDESTRIAN BRIDGES	PE	0.0	\$638,457
431797 1	NE 25TH AVENUE FROM NE 14TH STREET (SR492) TO NE 35TH STREET	RRU	1.6	-\$9,531
431798 1	NE 36TH AVENUE FROM SR 492 (NE 14TH ST) TO NE 35TH STREET	RRU	1.5	\$384,067
431798 1	NE 36TH AVENUE FROM SR 492 (NE 14TH ST) TO NE 35TH STREET	PE	1.5	-\$8,237
433651 1	CR 484 FROM SW 20TH AVENUE TO CR 475A OPERATIONS	PE	0.7	\$411,863
433651 1	CR 484 FROM SW 20TH AVENUE TO CR 475A OPERATIONS	ROW	0.7	\$16,347
433651 4	CR 484 FROM SW 20TH AVENUE TO CR 475A LANDSCAPING	PE	0.7	\$60,000
435659 2	SR 200 @ I-75/W OF I-75 TO E OF I-75 ADDING LEFT & RIGHT TURN LANES	CST	0.4	-\$268
435660 2	SR 326 FROM SR 326 RXR CROSS 627142B TO E OF CR 25A (NW GAINESVILE RD)	CST	0.2	\$579,508
435660 2	SR 326 FROM SR 326 RXR CROSS 627142B TO E OF CR 25A (NW GAINESVILE RD)	RRU	0.2	\$92,262
435660 2	SR 326 FROM SR 326 RXR CROSS 627142B TO E OF CR 25A (NW GAINESVILE RD)	PE	0.2	\$27,039
435660 2	SR 326 FROM SR 326 RXR CROSS 627142B TO E OF CR 25A (NW GAINESVILE RD)	ROW	0.2	\$1,589
436361 1	ITS OPERATIONAL SUPPORT- MARION COUNTY CMGC CONTRACT	PE	N/A	\$160,000
436361 2	ITS OPERATIONAL SUPPORT- CITY OF OCALA	PE	N/A	\$110,000
436879 1	SR 200 FROM S OF CR 484 TO S OF SW 60TH AVE.	CST	6.2	-\$140
439310 1	OSCEOLA AVENUE TRAIL FROM SE 3RD STREET TO NE 5TH STREET	CST	0.0	-\$6,083
439331 2	OCALA/MARION URBAN AREA FY 2018/2019-2019/2020 UPWP	PE	N/A	-\$107,327
439331 3	OCALA/MARION URBAN AREA FY 2020/2021-2021/2022 UPWP	PE	N/A	\$687,026
439887 1	MARION COUNTY PEDESTRIAN LIGHTING BUNDLE A	PE	1.2	-\$9,085
439887 1	MARION COUNTY PEDESTRIAN LIGHTING BUNDLE A	CST	1.2	-\$139,164
440880 1	MAR OAKS-SUNRISE/HORIZON-MAR OAKS GOLF WAY TO MAR OAKS MANOR	PE	0.8	\$99,659
440900 2	I-75 FRAME - ARTERIALS	CST	0.0	\$285,450
440900 2	I-75 FRAME - ARTERIALS	PE	0.0	\$43,012
441136 1	SR25/SR200/US301/US441 FROM CR 25A TO US 301/US441 INTERCHANGE	CST	8.8	\$19,011,524
441366 1	SR 40 FROM SW 27TH AVE TO MLK JR. AVE	PE	0.8	\$272,546
442203 4	SIGNAL REPAIR AND GENERATOR - MARION COUNTY - HURRICANE IRMA	GRANTS	N/A	\$7,651

Annual Listing of Federally Obligated Projects - Marion County Federal Fiscal Year (FFY) 2021 October 1, 2020 - September 30, 2021

FM NUMBER	PROJECT AND DESCRIPTION	PHASE	LENGTH	FFY 2021 TOTAL
442211 4	MAINTENANCE OF TRAFFIC - MARION COUNTY - HURRICANE IRMA	GRANTS	N/A	\$12,191
443170 1	SR 93 (I-75) FROM SUMTER COUNTY TO SR 200 RESURFACING	PE	14.0	\$574,435
444382 1	CR 484 / PENNSYLVANIA AVE @ CROSSING # 622599-D	RRU	0.0	-\$51,130
445687 1	US 41 N / S WILLIAMS ST FROM BRITTAN ALEXANDER BRIDGE TO RIVER RD	PE	0.1	\$363,000
445688 1	US 27 / US 441 / ABSHIVER BLVD. @ CR 42	PE	0.1	\$79,788
445701 1	SE ABSHIER BLVD FROM SE HAMES RD TO N OF SE AGNEW RD	PE	0.2	\$113,542
445800 1	E SR 40 @ SR 492	PE	0.1	\$270,000
446791 1	LED EQUIPMENT UPGRADES FOR 14 CROSSINGS IN MARION COUNTY	RRU	0.0	\$33,077
448854 1	NE 40TH ST AT RR CROSSING #627890X	RRU	0.0	\$3,588
	30 PROJECTS/PROGRAMS		TOTAL:	\$26,342,420





Phase Code:

CST - Construction

PE - Preliminary Engineering

ROW - Right-of-Way

RRU - Railroad Utilities

OCALA-MARION TPO

FLORIDA DEPARTMENT OF TRANSPORTATION OFFICE OF WORK PROGRAM ANNUAL OBLIGATIONS REPORT

DATE RUN: 10/01/2021 TIME RUN: 07.35.46

MBROBLTP

HIGHWAYS

ITEM NUMBER: 238648 1 PROJECT DESCRIPTION: SR 45 (US 41) FROM SW 110TH ST TO NORTH OF SR 40 *NON-SIS* COUNTY: MARION DISTRICT:05 TYPE OF WORK: ADD LANES & RECONSTRUCT ROADWAY ID:36060000 PROJECT LENGTH: 4.146MI LANES EXIST/IMPROVED/ADDED: 4/ 2/ 2 FUND CODE 2021 PHASE: PRELIMINARY ENGINEERING / RESPONSIBLE AGENCY: MANAGED BY FDOT 205,655 GFSN 30,330 SN 264,015 500,000 TOTAL 238648 1 500,000 TOTAL 238648 1 ITEM NUMBER: 410674 2 PROJECT DESCRIPTION: SR 40 FROM END OF 4 LANES TO EAST OF CR 314 *STS* DISTRICT:05 COUNTY: MARION TYPE OF WORK: ADD LANES & RECONSTRUCT ROADWAY ID:36080000 PROJECT LENGTH: 5.327MI LANES EXIST/IMPROVED/ADDED: 2/ 2/ 2 FUND CODE 2021 PHASE: PRELIMINARY ENGINEERING / RESPONSIBLE AGENCY: MANAGED BY FDOT 20,000 PHASE: RIGHT OF WAY / RESPONSIBLE AGENCY: MANAGED BY FDOT 434,400 SA SN 1,381,364 TOTAL 410674 2 1,835,764 TOTAL 410674 2 1,835,764 PROJECT DESCRIPTION:NE 25TH AVENUE FROM NE 14TH STREET (SR492) TO NE 35TH STREET ITEM NUMBER: 431797 1 *NON-STS* DISTRICT:05 COUNTY: MARION TYPE OF WORK: ADD LANES & RECONSTRUCT ROADWAY ID:36000041 PROJECT LENGTH: 1.597MI LANES EXIST/IMPROVED/ADDED: 3/ 3/ 2 FUND CODE 2021 PHASE: RAILROAD AND UTILITIES / RESPONSIBLE AGENCY: MANAGED BY FDOT -9,531 SL TOTAL 431797 1 -9,531 TOTAL 431797 1 -9,531 ITEM NUMBER: 431798 1 PROJECT DESCRIPTION:NE 36TH AVENUE FROM SR 492 (NE 14TH ST) TO NE 35TH STREET DISTRICT:05 COUNTY: MARION TYPE OF WORK: ADD LANES & RECONSTRUCT ROADWAY ID:36000042 PROJECT LENGTH: 1.517MI LANES EXIST/IMPROVED/ADDED: 2/ 2/ 4 FUND CODE 2021 PHASE: PRELIMINARY ENGINEERING / RESPONSIBLE AGENCY: MANAGED BY FDOT -8,237 PHASE: RAILROAD AND UTILITIES / RESPONSIBLE AGENCY: MANAGED BY FDOT SA 364,067 SN 20,000 TOTAL 431798 1 375,830 TOTAL 431798 1 375,830

PAGE 2 FLORIDA DEPARTMENT OF TRANSPORTATION OFFICE OF WORK PROGRAM OCALA-MARION TPO ANNUAL OBLIGATIONS REPORT

======== HIGHWAYS

==========

DATE RUN: 10/01/2021

TIME RUN: 07.35.46 MBROBLTP

ITEM NUMBER:433651 1 DISTRICT:05 ROADWAY ID:36570000	PROJECT DESCRIPTION:CR 484 FROM SW 2 COUNTY:			*SIS* TYPE OF WORK:INTERCHANGE IMPROVEMENT LANES EXIST/IMPROVED/ADDED: 4/ 0/ 0
FUND CODE			2021	
PHASE: PRELIMINARY ENGINEE SA SN	RRING / RESPONSIBLE AGENCY: MANAGED BY FDOT		107,314 304,549	
PHASE: RIGHT OF WAY / RESE GFSL SL TOTAL 433651 1 TOTAL 433651 1	ONSIBLE AGENCY: MANAGED BY FDOT		34,783 -18,436 428,210 428,210	
ITEM NUMBER:433651 4 DISTRICT:05 ROADWAY ID:36570000		20TH AVENUE TO CR 475A :MARION PROJECT LENGTH: .414MI		*NON-SIS* TYPE OF WORK:LANDSCAPING LANES EXIST/IMPROVED/ADDED: 4/ 2/ 0
FUND CODE ——			2021	
PHASE: PRELIMINARY ENGINEE SN TOTAL 433651 4 TOTAL 433651 4	RRING / RESPONSIBLE AGENCY: MANAGED BY FDOT		60,000 60,000 60,000	
ITEM NUMBER:435659 2 DISTRICT:05 ROADWAY ID:36100000		OF I-75 TO E OF I-75 ADI MARION PROJECT LENGTH: .364MI	DING LEFT & RIGHT	TURN LANES TYPE OF WORK:ADD TURN LANE(S) LANES EXIST/IMPROVED/ADDED: 6/ 0/ 4
FUND CODE			2021	
PHASE: CONSTRUCTION / RESENTED NHPP TOTAL 435659 2 TOTAL 435659 2	ONSIBLE AGENCY: MANAGED BY FDOT		-268 -268 -268	
ITEM NUMBER:435660 2 DISTRICT:05 ROADWAY ID:36180000		326 RXR CROSS 627142B TO :MARION PROJECT LENGTH: .216MI	E OF CR 25A (NW C	GAINESVILE RD) *SIS* TYPE OF WORK:ADD TURN LANE(S) LANES EXIST/IMPROVED/ADDED: 3/ 0/ 1
FUND CODE			2021	
PHASE: PRELIMINARY ENGINEE SA	RRING / RESPONSIBLE AGENCY: MANAGED BY FDOT		27,039	
PHASE: RIGHT OF WAY / RESENTED	ONSIBLE AGENCY: MANAGED BY FDOT		1,589	
PHASE: RAILROAD AND UTILIT NHPP	TIES / RESPONSIBLE AGENCY: MANAGED BY FDOT		92,262	

PAGE 3 FLORIDA DEPARTMENT OF TRANSPORTATION DATE RUN: 10/01/2021 OFFICE OF WORK PROGRAM TIME RUN: 07.35.46 OCALA-MARION TPO ANNUAL OBLIGATIONS REPORT MBROBLTP

===========

HIGHWAYS

==========

PHASE: CONSTRUCTION / RESPONSIBLE AGENCY: MANAGED BY FDOT	
NHPP	579,508
TOTAL 435660 2	700,398
TOTAL 435660 2	700,398

ITEM NUMBER: 436879 1 PROJECT DESCRIPTION: SR 200 FROM S OF CR 484 TO S OF SW 60TH AVE.

NON-SIS
DISTRICT: 05
TYPE OF WORK: RESURFACING

LANES EXIST/IMPROVED/ADDED: 6/ 4/ 0

ROADWAY ID:36100000 PROJECT LENGTH: 6.168MI

PHASE: CONSTRUCTION / RESPONSIBLE AGENCY: MANAGED BY FDOT
NHRE -140

TOTAL 436879 1 -140
TOTAL 436879 1 -140

ITEM NUMBER: 439887 1 PROJECT DESCRIPTION: MARION COUNTY PEDESTRIAN LIGHTING BUNDLE A *SIS*
DISTRICT: 05 COUNTY: MARION TYPE OF WORK: LIGHTING

ROADWAY ID:36004000 PROJECT LENGTH: 1.234MI LANES EXIST/IMPROVED/ADDED: 4/ 0/ 0

FUND CODE 2021

PHASE: PRELIMINARY ENGINEERING / RESPONSIBLE AGENCY: MANAGED BY FDOT
HSP
-9,085

PHASE: CONSTRUCTION / RESPONSIBLE AGENCY: MANAGED BY FDOT

HSP -139,164
TOTAL 439887 1 -148,249
TOTAL 439887 1 -148,249

ITEM NUMBER: 440880 1 PROJECT DESCRIPTION: MARION OAKS-SUNRISE/HORIZON-MARION OAKS GOLF WAY TO MARION OAKS MANOR *NON-SIS*

DISTRICT: 05 COUNTY: MARION TYPE OF WORK: SIDEWALK

ROADWAY ID:36000173 PROJECT LENGTH: .840MI LANES EXIST/IMPROVED/ADDED: 2/ 0/ 0

FUND CODE 2021

PHASE: PRELIMINARY ENGINEERING / RESPONSIBLE AGENCY: MANAGED BY FDOT

SA 63,449
TALL 35,605
TALT 605

TOTAL 440880 1 99,659
TOTAL 440880 1 99,659

ITEM NUMBER: 441136 1 PROJECT DESCRIPTION: SR25/SR200/US301/US441 FROM CR 25A TO US 301/US441 INTERCHANGE *SIS*
DISTRICT: 05 COUNTY: MARION TYPE OF WORK: RESURFACING

ROADWAY ID:36001000 PROJECT LENGTH: 8.846MI LANES EXIST/IMPROVED/ADDED: 4/ 4/ 0

FUND CODE 2021

PHASE: CONSTRUCTION / RESPONSIBLE AGENCY: MANAGED BY FDOT

GFSL 4,198

SA 17,573,871 SL 1,433,455 TOTAL 441136 1 19,011,524

TOTAL 441136 1 19,011,524

PAGE 4

OCALA-MARION TPO

SA

TOTAL 445687 1

TOTAL 445687 1

FLORIDA DEPARTMENT OF TRANSPORTATION OFFICE OF WORK PROGRAM ANNUAL OBLIGATIONS REPORT

DATE RUN: 10/01/2021

TIME RUN: 07.35.46

MBROBLTP

===========

HIGHWAYS

ITEM NUMBER: 441366 1 PROJECT DESCRIPTION: SR 40 FROM SW 27TH AVE TO MLK JR. AVE *NON-SIS* DISTRICT:05 COUNTY: MARION TYPE OF WORK: SAFETY PROJECT ROADWAY ID:36110000 PROJECT LENGTH: .790MI LANES EXIST/IMPROVED/ADDED: 4/ 0/ 0 FUND CODE 2021 PHASE: PRELIMINARY ENGINEERING / RESPONSIBLE AGENCY: MANAGED BY FDOT 272,546 272,546 TOTAL 441366 1 272,546 TOTAL 441366 1 ITEM NUMBER: 443170 1 PROJECT DESCRIPTION: SR 93 (I-75) FROM SUMTER COUNTY TO SR 200 *SIS* DISTRICT:05 COUNTY: MARION TYPE OF WORK: RESURFACING ROADWAY ID:36210000 PROJECT LENGTH: 13.993MI LANES EXIST/IMPROVED/ADDED: 3/ 3/ 0 FUND CODE 2021 PHASE: PRELIMINARY ENGINEERING / RESPONSIBLE AGENCY: MANAGED BY FDOT NHPP 574,435 TOTAL 443170 1 574,435 TOTAL 443170 1 574,435 ITEM NUMBER: 444382 1 PROJECT DESCRIPTION:CR 484 / PENNSYLVANIA AVE @ CROSSING # 622599-D *NON-SIS* DISTRICT:05 COUNTY: MARION TYPE OF WORK: RAIL SAFETY PROJECT ROADWAY ID:36150000 PROJECT LENGTH: .014MI LANES EXIST/IMPROVED/ADDED: 2/ 0/ 0 FUND CODE 2021 PHASE: RAILROAD AND UTILITIES / RESPONSIBLE AGENCY: MANAGED BY FDOT -51,130 TOTAL 444382 1 -51,130 TOTAL 444382 1 -51,130 ITEM NUMBER: 445687 1 PROJECT DESCRIPTION:US 41 N / S WILLIAMS ST FROM BRITTAN ALEXANDER BRIDGE TO RIVER RD *NON-SIS* DISTRICT:05 COUNTY: MARION TYPE OF WORK: SAFETY PROJECT ROADWAY ID: 36060000 PROJECT LENGTH: .100MI LANES EXIST/IMPROVED/ADDED: 2/ 2/ 0 FUND 2021 CODE PHASE: PRELIMINARY ENGINEERING / RESPONSIBLE AGENCY: MANAGED BY FDOT HSP 1,000

362,000

363,000

363,000

PAGE OCALA-MARION TPO

FUND

FLORIDA DEPARTMENT OF TRANSPORTATION OFFICE OF WORK PROGRAM ANNUAL OBLIGATIONS REPORT

2021

5,000

74,788

HIGHWAYS ______

ITEM NUMBER: 445688 1 PROJECT DESCRIPTION:US 27 / US 441 / ABSHIVER BLVD. @ CR 42

COUNTY: MARION DISTRICT:05

ROADWAY ID:36220000 PROJECT LENGTH: .065MI

CODE

PHASE: PRELIMINARY ENGINEERING / RESPONSIBLE AGENCY: MANAGED BY FDOT

HSP SA

TOTAL 445688 1 79,788 TOTAL 445688 1 79,788

ITEM NUMBER: 445701 1 PROJECT DESCRIPTION: SE ABSHIER BLVD FROM SE HAMES RD TO N OF SE AGNEW RD

DISTRICT: 05 COUNTY: MARION

ROADWAY ID:36010000 PROJECT LENGTH: .180MI

> FUND CODE 2021

PHASE: PRELIMINARY ENGINEERING / RESPONSIBLE AGENCY: MANAGED BY FDOT HSP

67,175 SA 46,367 TOTAL 445701 1 113,542 TOTAL 445701 1 113,542

ITEM NUMBER:445800 1 PROJECT DESCRIPTION: E SR 40 @ SR 492

DISTRICT:05 COUNTY: MARION

ROADWAY ID:36080000 PROJECT LENGTH: .116MI

FUND

CODE 2021

PHASE: PRELIMINARY ENGINEERING / RESPONSIBLE AGENCY: MANAGED BY FDOT

SA 270,000 TOTAL 445800 1 270,000 TOTAL 445800 1 270,000

ITEM NUMBER: 446791 1 PROJECT DESCRIPTION: LED EQUIPMENT UPGRADES FOR 14 CROSSINGS IN MARION COUNTY DISTRICT:05 COUNTY: MARION

ROADWAY ID: PROJECT LENGTH: .000

FUND CODE 2021

PHASE: RAILROAD AND UTILITIES / RESPONSIBLE AGENCY: MANAGED BY FDOT

33,077 TOTAL 446791 1 33,077 TOTAL 446791 1 33,077 *NON-SIS*

MBROBLTP

DATE RUN: 10/01/2021

TIME RUN: 07.35.46

TYPE OF WORK: TRAFFIC SIGNALS LANES EXIST/IMPROVED/ADDED: 2/ 0/ 0

NON-SIS

TYPE OF WORK: TRAFFIC SIGNALS LANES EXIST/IMPROVED/ADDED: 2/ 2/ 0

NON-SIS

TYPE OF WORK: TRAFFIC SIGNALS LANES EXIST/IMPROVED/ADDED: 2/ 2/ 0

NON-SIS

TYPE OF WORK: RAIL SAFETY PROJECT LANES EXIST/IMPROVED/ADDED: 0/ 0/ 0

PAGE 6 FLORIDA DEPARTMENT OF TRANSPORTATION
OFFICE OF WORK PROGRAM
OCALA-MARION TPO ANNUAL OBLIGATIONS REPORT

======== HIGHWAYS

2021

ITEM NUMBER:448854 1 PROJECT DESCRIPTION:NE 40TH ST AT RR CROSSING #627890X DISTRICT:05 COUNTY:MARION

ROADWAY ID: PROJECT LENGTH: .00

PHASE: RAILROAD AND UTILITIES / RESPONSIBLE AGENCY: MANAGED BY FDOT

FUND CODE

RHP 3,588
TOTAL 448854 1 3,588
TOTAL 448854 1 3,588
TOTAL DIST: 05
TOTAL DIST: 05
TOTAL HIGHWAYS 24,512,043

NON-SIS

DATE RUN: 10/01/2021

TIME RUN: 07.35.46

MBROBLTP

TYPE OF WORK: RAIL SAFETY PROJECT LANES EXIST/IMPROVED/ADDED: 0/ 0/ 0

PAGE OCALA-MARION TPO

FLORIDA DEPARTMENT OF TRANSPORTATION OFFICE OF WORK PROGRAM ANNUAL OBLIGATIONS REPORT

-107,327

687,026

=========== -----

PLANNING

ITEM NUMBER: 439331 2 PROJECT DESCRIPTION:OCALA/MARION URBAN AREA FY 2018/2019-2019/2020 UPWP

DISTRICT:05 COUNTY: MARION

ROADWAY ID: PROJECT LENGTH: .000

FUND

CODE 2021

PHASE: PRELIMINARY ENGINEERING / RESPONSIBLE AGENCY: MANAGED BY MARION COUNTY BOCC

TOTAL 439331 2 -107,327 TOTAL 439331 2 -107,327

ITEM NUMBER: 439331 3 PROJECT DESCRIPTION:OCALA/MARION URBAN AREA FY 2020/2021-2021/2022 UPWP

DISTRICT:05 COUNTY: MARION

ROADWAY ID: PROJECT LENGTH: .000

FUND CODE 2021

PHASE: PRELIMINARY ENGINEERING / RESPONSIBLE AGENCY: MANAGED BY MARION COUNTY BOCC

PT.

TOTAL 439331 3 687,026 TOTAL 439331 3 687,026

TOTAL DIST: 05 579,699 TOTAL PLANNING 579,699 *NON-SIS*

DATE RUN: 10/01/2021

TIME RUN: 07.35.46

MBROBLTP

TYPE OF WORK: TRANSPORTATION PLANNING LANES EXIST/IMPROVED/ADDED: 0/ 0/ 0

NON-SIS

TYPE OF WORK: TRANSPORTATION PLANNING LANES EXIST/IMPROVED/ADDED: 0/ 0/ 0

PAGE 8

OCALA-MARION TPO

TOTAL 439310 1

TOTAL 439310 1

PHASE: CONSTRUCTION / RESPONSIBLE AGENCY: MANAGED BY FDOT

FLORIDA DEPARTMENT OF TRANSPORTATION OFFICE OF WORK PROGRAM ANNUAL OBLIGATIONS REPORT

ANNOAD OBLIGATIONS I

DATE RUN: 10/01/2021

TIME RUN: 07.35.46

MBROBLTP

MISCELLANEOUS

ITEM NUMBER: 426179 1 PROJECT DESCRIPTION:SILVER SPRINGS STATE PARK PEDESTRIAN BRIDGES DISTRICT:05 COUNTY: MARION TYPE OF WORK: MISCELLANEOUS CONSTRUCTION ROADWAY ID: PROJECT LENGTH: LANES EXIST/IMPROVED/ADDED: 0/ 0/ 0 FUND CODE 2021 PHASE: PRELIMINARY ENGINEERING / RESPONSIBLE AGENCY: MANAGED BY FDOT 600,000 TALT 38,457 TOTAL 426179 1 638,457 TOTAL 426179 1 638,457 ITEM NUMBER: 436361 1 PROJECT DESCRIPTION: ITS OPERATIONAL SUPPORT- MARION COUNTY CMGC CONTRACT *NON-SIS* DISTRICT:05 COUNTY: MARION TYPE OF WORK: ITS COMMUNICATION SYSTEM ROADWAY ID: PROJECT LENGTH: .000 LANES EXIST/IMPROVED/ADDED: 0/ 0/ 0 FUND CODE 2021 PHASE: PRELIMINARY ENGINEERING / RESPONSIBLE AGENCY: MANAGED BY FDOT 160,000 TOTAL 436361 1 160,000 160,000 TOTAL 436361 1 ITEM NUMBER: 436361 2 PROJECT DESCRIPTION: ITS OPERATIONAL SUPPORT- CITY OF OCALA *NON-SIS* TYPE OF WORK: ITS COMMUNICATION SYSTEM DISTRICT:05 COUNTY: MARION ROADWAY ID: PROJECT LENGTH: LANES EXIST/IMPROVED/ADDED: 0/ 0/ 0 FUND CODE 2021 PHASE: PRELIMINARY ENGINEERING / RESPONSIBLE AGENCY: MANAGED BY FDOT 110,000 SL TOTAL 436361 2 110,000 TOTAL 436361 2 110,000 ITEM NUMBER: 439310 1 PROJECT DESCRIPTION: OSCEOLA AVENUE TRAIL FROM SE 3RD STREET TO NE 5TH STREET *NON-SIS* DISTRICT:05 COUNTY: MARION TYPE OF WORK: BIKE PATH/TRAIL ROADWAY ID: PROJECT LENGTH: .000 LANES EXIST/IMPROVED/ADDED: 0/ 0/ 0 FUND CODE 2021

-6,083

-6,083

-6,083

PAGE 9 OCALA-MARION TPO

GRAND TOTAL

FLORIDA DEPARTMENT OF TRANSPORTATION OFFICE OF WORK PROGRAM ANNUAL OBLIGATIONS REPORT

DATE RUN: 10/01/2021

TIME RUN: 07.35.46

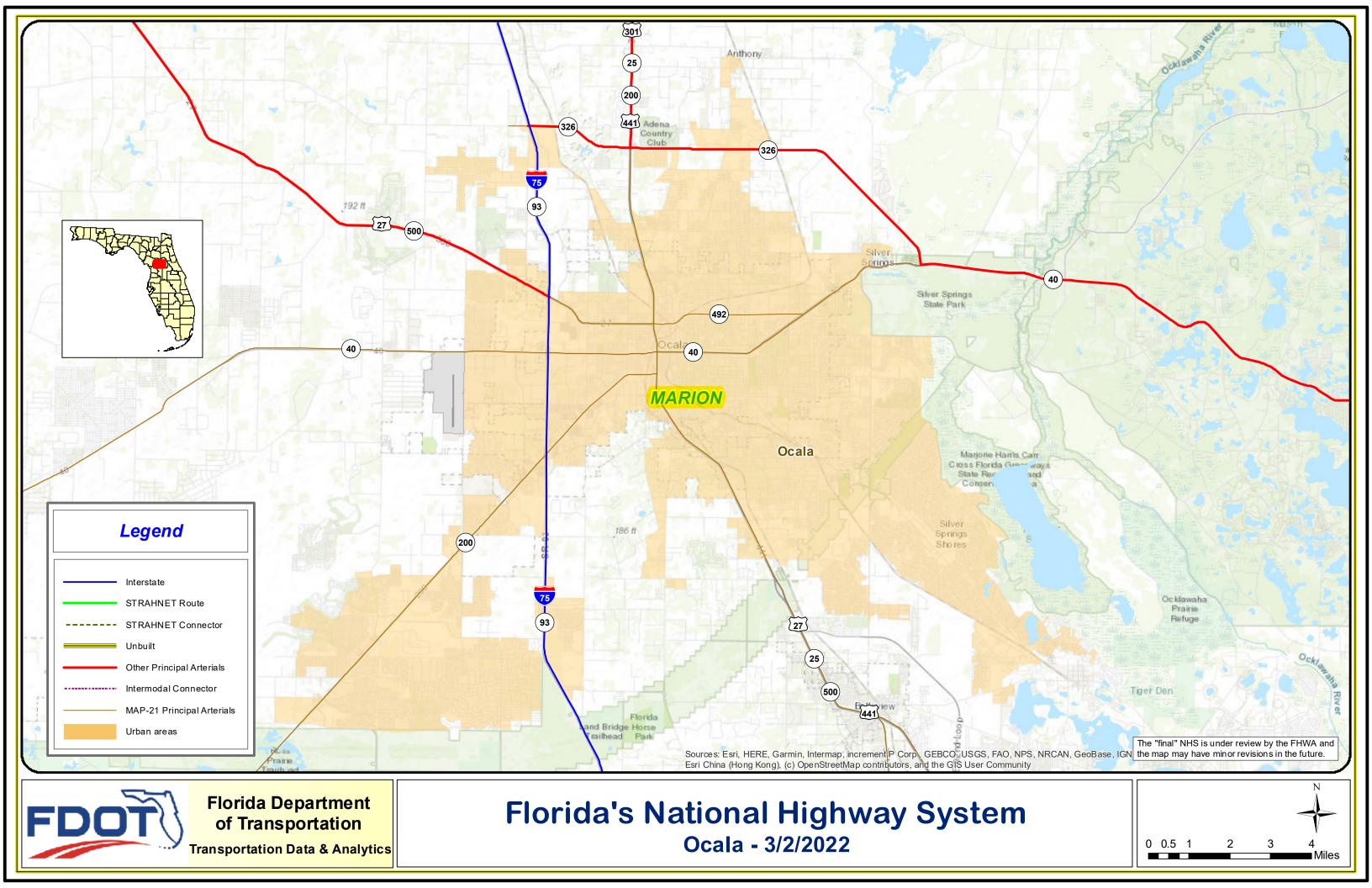
MBROBLTP

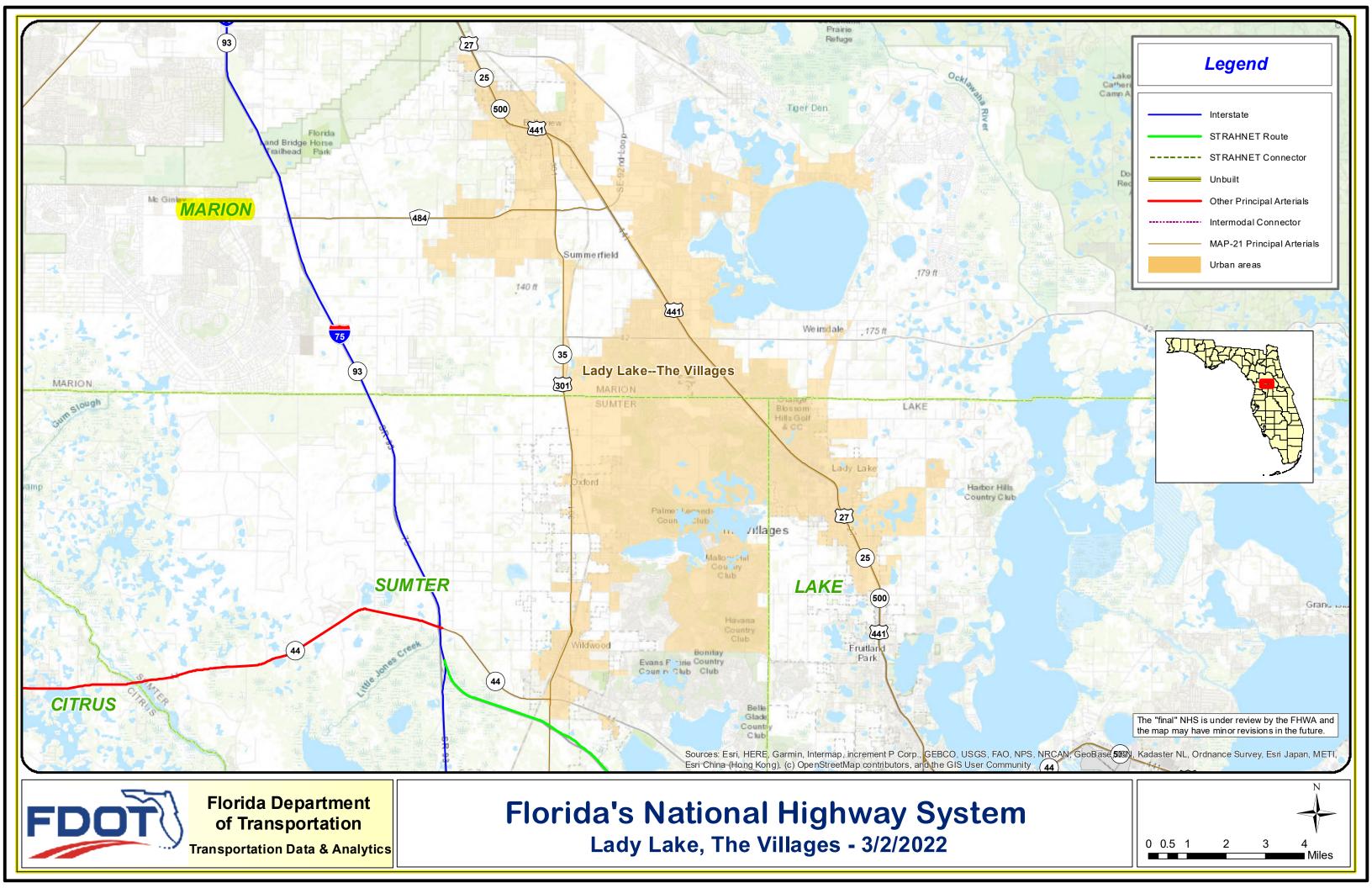
MISCELLANEOUS

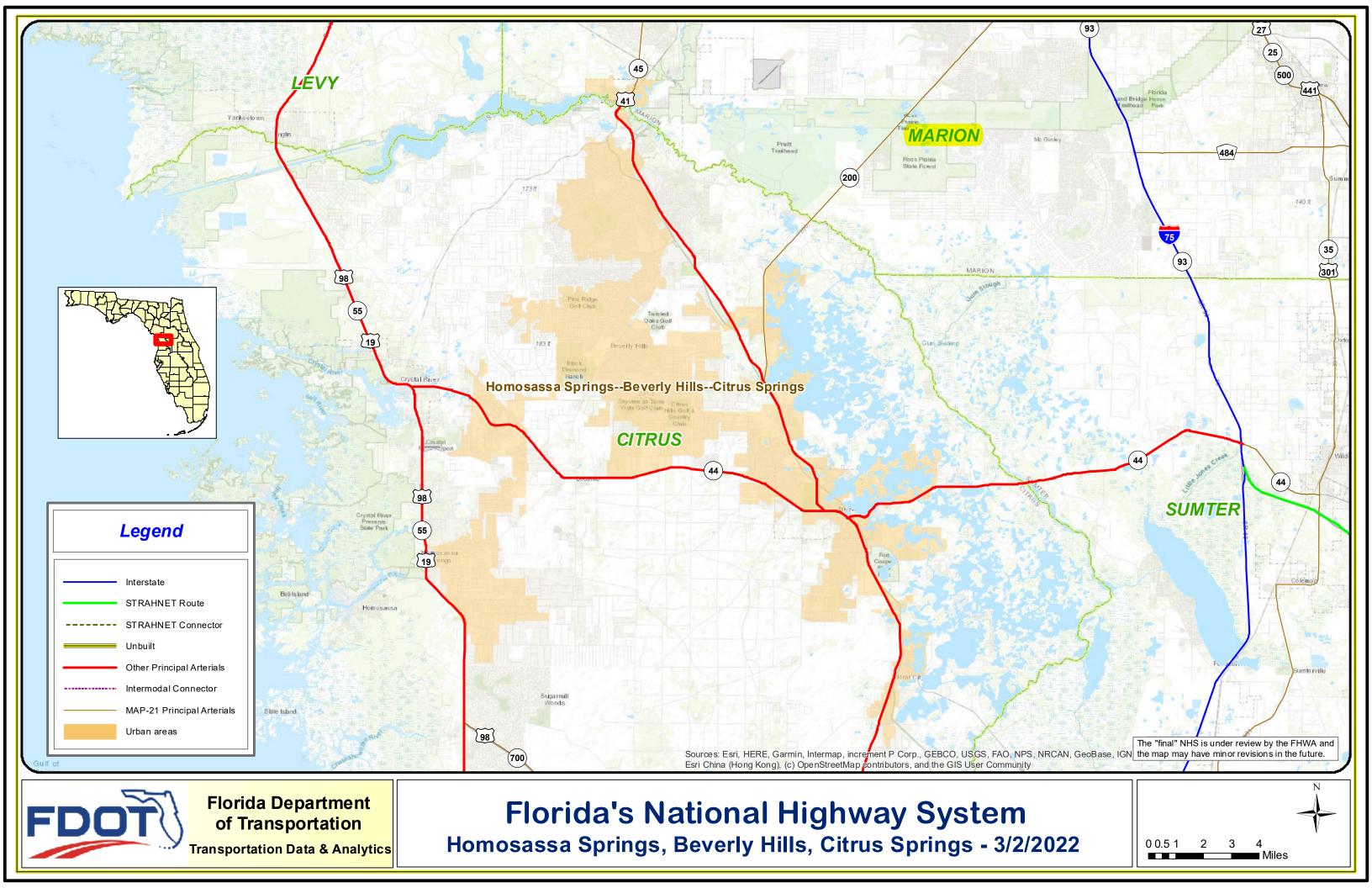
ITEM NUMBER: 440900 2 PROJECT DESCRIPTION: I-75 FRAME - ARTERIALS DISTRICT:05 COUNTY: MARION TYPE OF WORK: ITS COMMUNICATION SYSTEM ROADWAY ID: PROJECT LENGTH: .000 LANES EXIST/IMPROVED/ADDED: 0/ 0/ 0 FUND CODE 2021 PHASE: PRELIMINARY ENGINEERING / RESPONSIBLE AGENCY: MANAGED BY FDOT 43,012 PHASE: CONSTRUCTION / RESPONSIBLE AGENCY: MANAGED BY FDOT 285,450 NFP TOTAL 440900 2 328,462 TOTAL 440900 2 328,462 PROJECT DESCRIPTION:SIGNAL REPAIR AND GENERATOR - MARION COUNTY - HURRICANE IRMA ITEM NUMBER: 442203 4 *NON-SIS* TYPE OF WORK: EMERGENCY OPERATIONS DISTRICT:05 COUNTY: MARION LANES EXIST/IMPROVED/ADDED: 0/ 0/ 0 ROADWAY ID: PROJECT LENGTH: .000 FUND CODE 2021 PHASE: GRANTS AND MISCELLANEOUS / RESPONSIBLE AGENCY: MANAGED BY FDOT ER17 7,651 TOTAL 442203 4 7,651 TOTAL 442203 4 7,651 ITEM NUMBER: 442211 4 PROJECT DESCRIPTION: MAINTENANCE OF TRAFFIC - MARION COUNTY - HURRICANE IRMA *NON-SIS* DISTRICT:05 COUNTY: MARION TYPE OF WORK: EMERGENCY OPERATIONS ROADWAY ID: PROJECT LENGTH: .000 LANES EXIST/IMPROVED/ADDED: 0/ 0/ 0 FUND CODE 2021 PHASE: GRANTS AND MISCELLANEOUS / RESPONSIBLE AGENCY: MANAGED BY FDOT 12,191 TOTAL 442211 4 12,191 TOTAL 442211 4 12,191 TOTAL DIST: 05 1,250,678 TOTAL MISCELLANEOUS 1,250,678

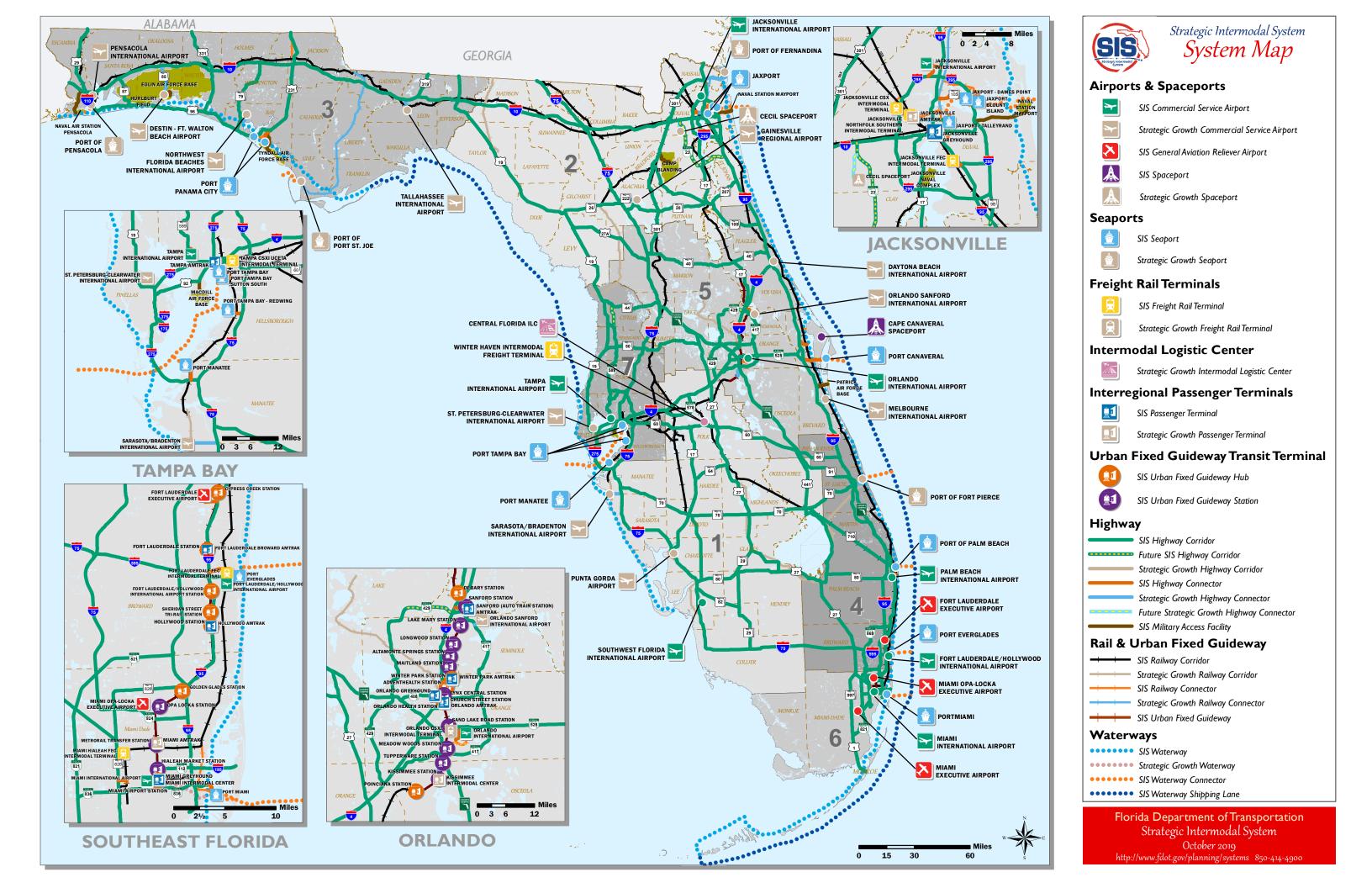
26,342,420

APPENDIX C: National Highway System (NHS) and Strategic Intermodal System (SIS)

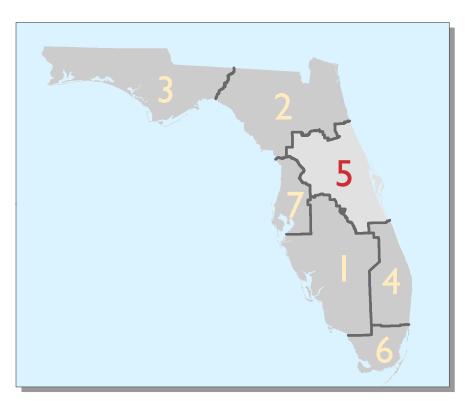




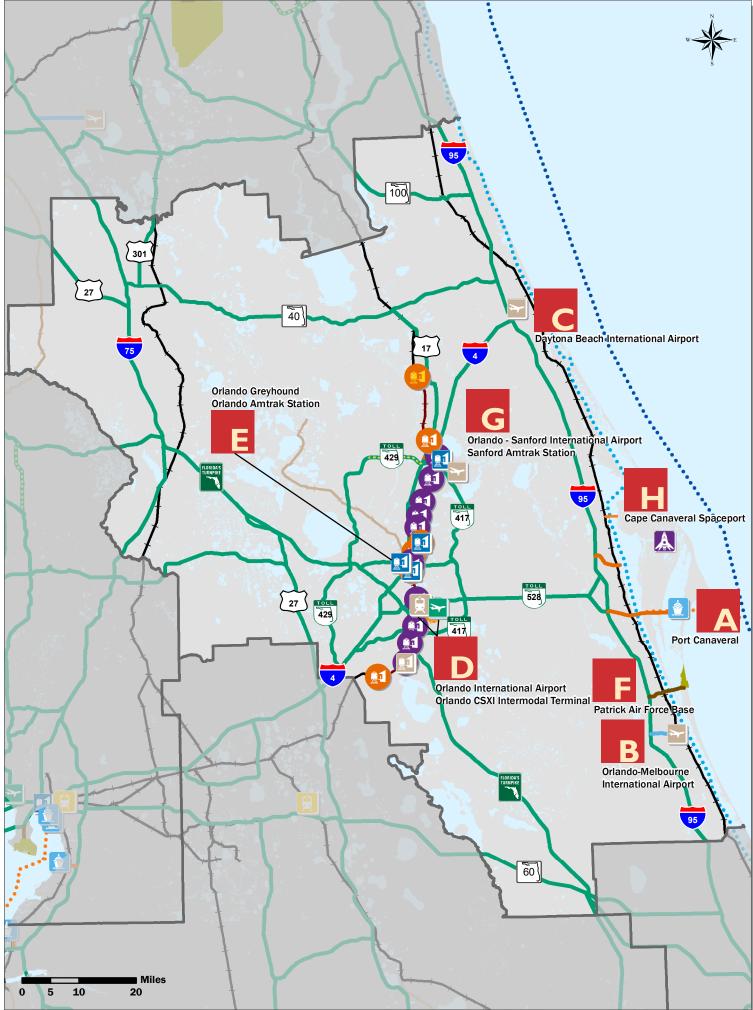




DISTRICT. 5 overview



Active and Planned Drop Facilities						
Facility Type	Corrid	or / Hub	Connector		Military	Future
. domey type	SIS	Strategic Growth	SIS	Strategic Growth	Access Facility	Facility
Airports	1	3	-	-	-	-
Spaceports	1					
Seaports	1	-	-	-	-	-
Freight Terminals	-	1	-	-	-	-
Passenger Terminals	4	1	-	-	-	-
UFG Hubs / Stations	5 / 11	-	-	-	-	1/0
Rail Miles	301	54	2	3	-	6
Urban Fixed Guideway	52	-	-	-	-	12
Highway Miles (Centerline)	796	-	28	17	6	13
Highway Miles (Lane)	3717	-	110	71	26	11





Airports and Spaceports



SIS Airport



Strategic Growth Airport



SIS Spaceport

Seaports



SIS Seaport

Freight Rail Terminals



Strategic Growth Freight Rail Terminal

Passenger Terminals



SIS Passenger Terminal



Strategic Growth Passenger Terminal

UFG Transit Terminals



SIS Urban Fixed Guideway Hub



Future SIS Urban Fixed Guideway Hub



SIS Urban Fixed Guideway Station

Highway

SIS Highway Corridor

Future SIS Highway Corridor

SIS Highway Connector

Strategic Growth Highway Connector

Military Access Facility

Rail

SIS Railway Corridor

Strategic Growth Railway Corridor

SIS Railway Connector **Urban Fixed Guideway (UFG)**

SIS Urban Fixed Guideway Corridor

Waterways

••••• SIS Waterway

••••• SIS Waterway Connector

••••• SIS Waterway Shipping Lane

Connector Map Insets



Florida Department of Transportation Strategic Intermodal System

APPENDIX D: Transportation Performance Management Fact She	eets
023 to 2027 Transportation Improvement Program	D-1

MPORequirements



Florida Department of Transportation Office of Policy Planning

Transportation Performance Management

April 2022

OVERVIEW

This document highlights key provisions of Federal Highway Administration (FHWA) and Federal Transit Administration (FTA) performance management requirements for state Departments of Transportation, Metropolitan Planning Organizations, and transit providers, including target setting, performance reporting, and deadlines.

PLANNING RULE FRAMEWORK

FHWA and FTA jointly issued a Planning Rule in 2016 to document changes in the statewide and metropolitan planning processes consistent with the Moving Ahead for Progress in the 21st Century (MAP-21) Act and the Fixing America's Surface Transporta-





PM3

SYSTEM
PERFORMANCE
AND FREIGHT
MOVEMENT

TRANSIT ASSET MANAGEMENT



tion (FAST) Act. Among other changes, this rule specifies the requirements for state DOTs and MPOs to implement a performance-based approach to planning and programming. Under this framework, the three FHWA performance measures (PM) rules and the FTA transit asset management and transit safety rules established various performance measures to assess roadway safety (PM1), pavement and bridge condition (PM2), system performance and freight movement (PM3), transit asset management (TAM), and transit safety. The Planning Rule and the performance measures rules also specify how MPOs should set targets, report performance, and integrate performance management into their Long-Range Transportation Plans (LRTP) and Transportation Improvement Programs (TIP). FHWA and FTA are expected to issue an updated planning rule in 2022 to incorporate changes introduced in the Bipartisan Infrastructure Law passed in November 2021.

Long-Range Transportation Plans

The Planning Rule specifies how performance management is incorporated into the MPO's LRTP. The LRTP must:

- » Describe the federal performance measures and performance targets used in assessing the performance of the transportation system.
- » Include a System Performance Report that:
 - Evaluates the condition and performance of the transportation system with respect to performance targets.
 - Documents the progress achieved by the MPO in meeting the targets in comparison to performance recorded in past reports.
- » Integrate the goals, objectives, performance measures, and targets described in all the plans and processes required as part of a performance-based program.

Transportation Improvement Programs

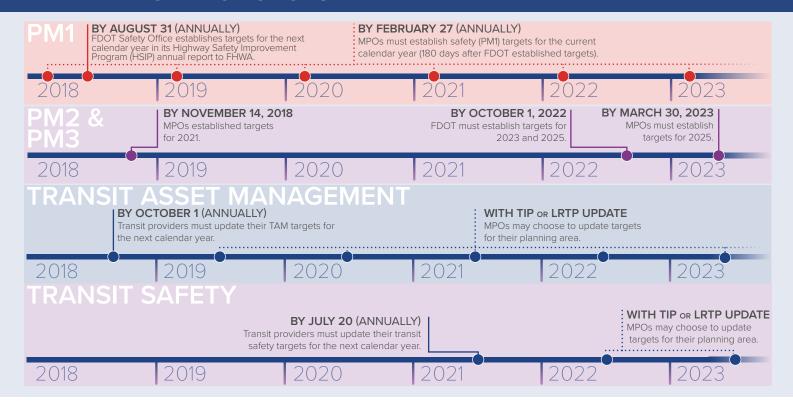
The TIP must:

- » Reflect the investment priorities established in the current long-range transportation plan.
- Be designed such that once implemented, it makes progress toward achieving the performance targets established.
- » Include, to the maximum extent practicable, a description of the anticipated effect of the TIP toward achieving the performance targets identified in the LRTP, linking investment priorities to those performance targets.

FDOT and the
Metropolitan Planning
Organization Advisory
Council (MPOAC) have
developed model
language for inclusion
of performance
measures and targets
in the LRTPs and TIPs

^{*}Please refer to the five accompanying fact sheets to obtain key information for the three FHWA performance measures rules and FTA transit rules.

TIMELINE FOR MPO ACTIONS



TARGET SETTING OPTIONS

The Florida Department of Transportation (FDOT), the MPOs, and providers of public transportation set their respective performance targets in coordination with one another. Each MPO establishes a target for each applicable performance measure. For the **PM1**, **PM2**, and **PM3** measures, each MPO establishes targets by one of two options:

Support the statewide target established by FDOT.

If the MPO chooses to support the statewide target, the MPO provides documentation to FDOT stating that the MPO agrees to plan and program projects so that they contribute toward the accomplishment of FDOT's statewide target for that performance measure.

OR

Establish own target.

If the MPO chooses to establish its own target, the MPO coordinates with FDOT regarding the approach used to develop the target and the proposed target prior to establishing a final target. The MPO provides documentation to FDOT that includes the final target and the date the MPO established the target.

MPOs must establish their targets no later than 180 days after FDOT sets its target.

For the **transit asset management and safety measures**, MPOs may support the targets established by transit providers or establish their own targets. Initial action by the MPO must take place within 180 days of the transit provider action to establish targets. Subsequent MPO transit targets must be established when the MPO updates the LRTP. MPOs will reflect current provider targets in the updated TIP.

ASSESSMENT OF SIGNIFICANT PROGRESS

FHWA will not assess MPO target achievement. However, FHWA and FTA will review MPO adherence to performance management requirements as part of periodic transportation planning process reviews, including the Transportation Management Area (TMA) MPO certification reviews, reviews of adopted and amended LRTPs, and approval of MPO TIPs.





Florida Department of Transportation Office of Policy Planning

MAP-21 Performance Management

April 2022

OVERVIEW

The first of the performance measures rules issued by Federal Highway Administration (FHWA) became effective on April 14, 2016, establishing measures to assess the condition of road safety. This fact sheet summarizes the requirements of this rule, the targets that the Florida Department of Transportation (FDOT) selected to meet them, and the role of the Metropolitan Planning Organizations (MPO) under this rule.*

PERFORMANCE MEASURES - APPLICABLE TO ALL PUBLIC ROADS

The total number of persons suffering fatal **NUMBER OF FATALITIES** injuries in a motor vehicle crash during a calendar year. The total number of fatalities per 100 million RATE OF FATALITIES vehicle miles traveled (VMT) in a calendar year. The total number of persons suffering at least NUMBER OF SERIOUS INJURIES one serious injury in a motor vehicle crash during a calendar year. The total number of serious injuries per 100 RATE OF SERIOUS INJURIES million VMT in a calendar year. NUMBER OF NON-MOTORIZED The combined total number of non-motorized FATALITIES AND NON-MOTORIZED fatalities and non-motorized serious injuries

COORDINATION WITH OTHER PLANS

Updates to FDOT's Florida Transportation Plan (FTP) and MPO's Long-Range Transportation Plans (LRTP) must include most recently reported safety performance data and targets.

Updates to the Statewide Transportation Improvement Program (STIP) and Transportation Improvement Programs (TIP) must include a description of how the STIP/TIP contributes to achieving safety performance targets in the FTP/LRTP.

TIMELINE

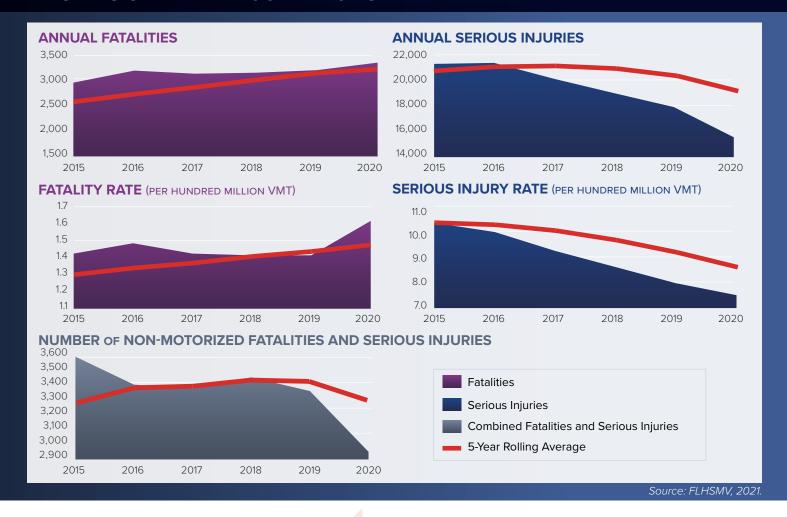
SERIOUS INJURIES



involving a motor vehicle during a calendar year.

^{*} Please refer to the fact sheet addressing MPO Requirements for information about MPO targets and planning processes.

EXISTING STATEWIDE CONDITIONS



STATEWIDE TARGETS

- » FDOT annually establishes statewide safety targets for the following calendar year as part of the HSIP Annual Report, which must be submitted by August 31 each year.
- » Targets are applicable to all public roads regardless of functional classification or ownership.

Given FDOT's firm belief that every life counts, the target set for all safety performance measures is ZERO.

MPO TARGETS

MPOs have the option of supporting the statewide targets or establishing their own targets for the MPO planning area. MPOs must set their targets within 180 days after FDOT sets the statewide targets. MPOs must annually update their targets by February 27 of each year.

ASSESSMENT OF SIGNIFICANT PROGRESS

FHWA considers a state to have met or made significant progress when at least four out of the five safety performance targets are met or the actual outcome for the safety performance target is better than baseline performance.

Based on FHWA's review, Florida is making progress towards achieving the targets established for serious injuries but not yet for fatalities or non-motorized users. As requested by FHWA, FDOT has developed an HSIP Implementation Plan to highlight additional strategies it will undertake in support of these targets.

FHWA will not assess MPO target achievement. However, FHWA and Federal Transit Administration (FTA) will review MPO adherence to performance management requirements as part of periodic transportation planning process reviews, including the Transportation Management Area (TMA) MPO certification reviews, reviews of adopted and amended LRTPs, and approval of MPO TIPs.

PM2: Bridge and Pavement



Florida Department of Transportation Office of Policy Planning

MAP-21 Performance Management

April 2022

OVERVIEW

The second of the performance measures rules issued by Federal Highway Administration (FHWA) became effective on May 20, 2017, establishing measures to assess the condition of the pavements and bridges on the National Highway System (NHS). This fact sheet summarizes the requirements of this rule, the targets Florida Department of Transportation (FDOT) selected to meet them, and the role of the Metropolitan Planning Organizations (MPO) under this rule.*

PAVEMENT PERFORMANCE MEASURES

- » Percentage of pavements on the Interstate System in GOOD condition.
- » Percentage of pavements on the Interstate System in POOR condition.
- » Percentage of pavements on the non-Interstate NHS in GOOD condition.
- » Percentage of pavements on the non-Interstate NHS in POOR condition.

GOOD CONDITION

Suggests no major investment is needed.

BRIDGE PERFORMANCE MEASURES

- » Percentage of NHS bridges (by deck area) classified as in GOOD condition.
- » Percentage of NHS bridges (by deck area) classified as in POOR condition.

POOR CONDITION

Suggests major investment is needed.

TIMELINE



^{*} Please refer to the fact sheet addressing MPO Requirements for information about MPO targets and planning processes.

EXISTING STATEWIDE CONDITIONS

NHS Bridges

2017

BASELINE

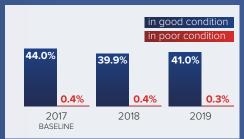
Interstate Pavements 67.7% 66.2% 65.6%

0.5%

2019

66.1% 54.2% 2017 2018 2019 2020 **BASELINE**

Non-Interstate NHS Pavements



STATEWIDE TARGETS

2018

FDOT established 2- and 4-year targets on May 18, 2018 for the full extent of the NHS in Florida. Two-year targets reflect the anticipated performance level at the mid point of each performance period, while 4-year targets reflect it for the end of the performance period.

Performance Measure	2-Year Target	4-Year Target
Pavement		
% of Interstate pavements in GOOD condition	Not required	≥ 60%
% of Interstate pavements in POOR condition	Not required	≤ 5%
% of non-Interstate NHS pavements in <i>GOOD</i> condition	≥ 40%	≥ 40%
% of non-Interstate NHS pavements in <i>POOR</i> condition	≤ 5%	≤ 5%
Bridge		
% of NHS bridges (by deck area) classified in <i>GOOD</i> condition	≥ 50%	≥ 50%
% of NHS bridges (by deck area) classified in <i>POOR</i> condition	≤ 10%	≤ 10%

Note: Two-year targets were not required for Interstate pavement condition for the first performance period, but will be required for the second and subsequent performance periods.

MPO TARGETS

MPOs have the option of supporting the statewide targets or establishing their own targets for the MPO planning area. MPOs must set their targets within 180 days after FDOT sets the statewide targets. MPOs set pavement and bridge targets for the first performance period by November 14, 2018. FDOT will set the targets for the second 4-year performance period by October 1, 2022, after which the MPOs will have 180 days to set their targets.

ASSESSMENT OF SIGNIFICANT PROGRESS

Beginning in 2020 and continuing every two years thereafter, FHWA will determine if FDOT has made significant progress toward the achievement of each 2-year or 4-year applicable statewide target if either:

- » The actual condition/performance level is better than the baseline condition/performance; or
- The actual condition/performance level is equal to or better than the established target.

In January 2021, FHWA determined Florida had made significant progress toward the two-year bridge and pavement targets based on reported data for 2018 and 2019. FHWA will not directly assess MPO progress toward meeting their targets. Rather, it will do so through the periodic transportation planning reviews, including the Transportation Management Area (TMA) MPO certification reviews and reviews of adopted/amended LRTPs and TIPs.

MINIMUM CONDITIONS

Every year, FHWA will assess if FDOT is meeting the statewide minimum condition requirements. If it is not, FDOT must obligate funds to meet minimum requirements.

FDOT IS ON TRACK TO MEET MINIMUM CONDITION REQUIREMENTS

» Pavement: No more than 5 percent of the Interstate System in *Poor* condition for most recent year.



» Bridge: No more than 10 percent of total deck area of NHS bridges classified as Structurally Deficient (Poor condition) for three consecutive years.



PM3:System Performance



Florida Department of Transportation Office of Policy Planning

MAP-21 Performance Management

April 2022

OVERVIEW

The third of the three performance measures rules issued by Federal Highway Administration (FHWA) became effective on May 20, 2017, establishing measures to assess the performance of the National Highway System (NHS), freight movement on the Interstate System, and Congestion Mitigation and Air Quality Improvement Program (CMAQ). This fact sheet summarizes the requirements of this rule, the targets that the Florida Department of Transportation (FDOT) selected to meet them, and the role of the Metropolitan Planning Organizations (MPO) under this rule.*

PERFORMANCE MEASURES

Performance Measure	Typically Referred to As	What It Measures
Percent of person-miles traveled on the Interstate that are reliable	Interstate reliability	Seeks to assess how reliable the NHS network is by creating a ratio (called Level of Travel Time Reliability, or
Percent of person-miles traveled on the non- Interstate NHS that are reliable	Non-Interstate reliability	LOTTR) that compares the worst travel times on a road against the travel time that is typically experienced. Road miles with a LOTTR less than 1.5 are considered reliable. Traffic volume and an average vehicle occupancy are factored in to determine the person miles that are reliable, and this is converted to a percent of total miles.
Truck travel time reliability (TTTR) index	Truck reliability	Seeks to assess how reliable the Interstate network is for trucks by creating a ratio (called Truck Travel Time Reliability, or TTTR) that compares the very worst travel times for trucks against the travel time they typically experience.

This rule also contains measures addressing CMAQ Program. These are applicable only for areas that are designated as nonattainment or maintenance, of which Florida currently has none. Therefore, they are currently not applicable to FDOT or any of Florida's MPOs.

TIMELINE



^{*} Please refer to the fact sheet addressing MPO Requirements for information about MPO targets and planning processes.

EXISTING STATEWIDE CONDITIONS

INTERSTATE RELIABILITY

Percent of the person-miles traveled on the Interstate that are reliable

NON-INTERSTATE NHS RELIABILITY

Percent of the person-miles traveled on the non-Interstate NHS that are reliable

TRUCK RELIABILITY

Truck travel time reliability index (Interstate)

2017	82.2%
2018	83.5%
2019	83.4%
2020	92.3%
2017	84.0%
2018	86.3%
2019	87.0%
2020	93.5%
2017	1.43
2018	1.42
2019	1.45
2020	1.34
Note: A higher Interstate and non-Intersta	ate NHS reliability percentage means greater reliability.

However, a higher TTTR index means lower reliability.

Source: PM3 Report on Regional Integrated Transportation Information System (RITIS) platform using National Performance Management Data Research Data Set (NPMRDS)

STATEWIDE TARGETS

FDOT established the following 2- and 4-year targets on May 18, 2018. Two-year targets reflect the anticipated performance level at the end of calendar year 2019, while 4-year targets reflect anticipated performance at the end of 2021.

Performance	2-Year	4-Year
Measure	Target	Target
Interstate reliability	≥ 75%	≥ 70%
Non-Interstate NHS reliability	Not required	≥ 50%
Truck reliability	≤ 1.75	≤ 2.00

Note: Two-year targets were not required for non-Interstate reliability for the first performance period, but will be required for the second and subsequent performance periods.

MPO TARGETS

MPOs have the option of supporting the statewide targets or establishing their own targets for the MPO planning area. MPOs must set their targets within 180 days after FDOT sets the statewide targets. MPOs set system performance targets for the first performance period by November 14, 2018. FDOT will set its targets for the second 4-year performance period by October 1, 2022, after which the MPOs will have 180 days to set their targets.

ASSESSMENT OF SIGNIFICANT PROGRESS

Beginning in 2020 and continuing every two years thereafter, FHWA will determine that FDOT has made significant progress toward the achievement of each 2-year or 4-year applicable statewide target if either:

- » The actual condition/performance level is better than the baseline condition/performance; or
- » The actual condition/performance level is equal to or better than the established target.

In January 2021, FHWA determined Florida had made significant progress toward the two-year targets for Interstate and truck reliability based on reported data. If FDOT does not make significant progress toward achieving a reliability target, it must document the actions it will take to achieve the target. For the truck reliability measure, it must provide additional freight analysis and documentation.

FHWA will not assess MPO target achievement. However, FHWA and Federal Transit Administration (FTA) will review MPO adherence to performance management requirements as part of periodic transportation planning process reviews, including the Transportation Management Area (TMA) MPO certification reviews, reviews of updated and amended Long-Range Transportation Plans (LRTP), and approval of MPO Transportation Improvement Programs (TIP).

TRANSIT Asset Management



Florida Department of Transportation Office of Policy Planning

MAP-21 Performance Management

April 2022

OVERVIEW

The Transit Asset Management rule from the Federal Transit Administration (FTA) became effective on October 1, 2016. This rule applies to all recipients and subrecipients of federal transit funding that own, operate, or manage public transportation capital assets. The rule introduces requirements for new State of Good Repair (SGR) performance measures and Transit Asset Management (TAM) Plans. This fact sheet describes these requirements and the role of the Metropolitan Planning Organizations (MPO) under this rule.

STATE OF GOOD REPAIR PERFORMANCE MEASURES

Transit agencies are required to report transit asset performance measures and targets annually to the National Transit Database (NTD). Targets should be supported by the most recent condition data and reasonable financial projections.

Transit Asset Categories and Related Performance Measures

FTA Asset Categories	Type of Measure	Performance Measures
EQUIPMENT Non-revenue support-service and maintenance vehicles	A ge	Percentage of non-revenue, support-service and maintenance vehicles that have met or exceeded their useful life benchmark (ULB)
ROLLING STOCK Revenue vehicles	Age	Percentage of revenue vehicles within a particular asset class that have either met or exceeded their ULB
INFRASTRUCTURE Rail fixed-guideway track	Performance	Percentage of track segments (by mode) with performance restrictions
FACILITIES Buildings and structures	Condition	Percentage of facilities within an asset class rated below condition 3 on the Transit Economic Requirement Model (TERM) scale

"State of good repair" is defined as the condition in which a capital asset is able to operate at a full level of performance. This means the asset:

- 1. Is able to perform its designed function.
- 2. Does not pose a known unacceptable safety risk.
- 3. Lifecycle investments have been met or recovered.

TIMELINE



TAM PLAN

By October 1, 2018 (two years from effective date of the Final Rule), Transit Asset Management Plans (TAM Plan) were required for all providers. These plans are either developed by the providers or by a group sponsor on behalf of multiple providers. These plan must be updated every four years. The Group TAM Plan must be updated by October 1, 2022, and individual TAM Plans by Tier I and Tier II providers must be updated by the start of the provider's fiscal year.

Tier I versus Tier II Agencies

The rule makes a distinction between Tier I and Tier II transit providers and establishes different requirements for them.



Owns, operates, or manages either: < = 100 vehicles in revenue service during peak regular service across ALL non-rail fixed route modes or in ANY one non-rail fixed route mode OR Subrecipient under the 5311 program OR Native American Tribe

TAM Plan Elements

Inventory of Capital Assets
 Condition Assessment
 Decision Support Tools
 Investment Prioritization
 TAM and SGR Policy
 Implementation Strategy
 List of Key Annual Activities

TIER I
ONLY

8. Identification of Resources

9. Evaluation Plan

A **TIER I** provider must develop its own TAM Plan. The Tier I provider must make the TAM plan, annual targets, and supporting materials available to the state DOTs and MPOs that provide funding to the provider.

TIER II agencies may develop their own plans or participate in a group TAM plan, which is compiled by a group TAM plan sponsor. State Departments of Transportation (DOT) that pass FTA funds to subrecipients are required to be group TAM plan sponsors. The unified targets and narrative report for group plan participants are submitted on behalf of all participating agencies by the sponsor. Group plan sponsors must make the group plan, targets, and supporting materials available to the state DOTs and MPOs that program projects for any participants of the group plan. The Florida Department of Transportation (FDOT) developed a group plan for all subrecipients in 2018. The plan included collective targets for subrecipients.

MPO COORDINATION

- » Each public transit provider or its sponsors must share its targets with each MPO in which the transit provider operates services.
- » MPOs are required to establish initial transit asset management targets within 180 days of the date that public transportation providers establish initial targets. However, MPOs are not required to establish transit asset management targets annually each time the transit provider establishes targets. Instead, subsequent MPO targets must be established when the MPO updates the LRTP. MPOs will reflect current provider TAM targets in the updated TIP.
- When establishing transit asset management targets, the MPO can either agree to program projects that will support the transit provider's targets, or establish its own separate regional targets for the MPO planning area. MPO targets may differ from provider targets, especially if there are multiple transit agencies in the MPO planning area.
- » MPOs are required to coordinate with transit providers and group plan sponsors when selecting targets to ensure alignment of targets.
- » FTA will not assess MPO progress toward achieving transit targets. However, the Federal Highway Administration (FHWA) and FTA will review MPO adherence to performance management requirements as part of periodic transportation planning process reviews, including the Transportation Management Area (TMA) MPO certification reviews, reviews of updated LRTPs, and approval of MPO TIPs.

PUBLIC TRANSIT Safety Performance



MAP-21 Performance Management

April 2022

OVERVIEW

The Federal Transit Administration (FTA) has established requirements through 49 CFR 673 for Public Transportation Agency Safety Plans (PTASP) and related performance measures as authorized by the Moving Ahead for Progress in the 21st Century Act (MAP–21). This rule requires certain operators of public transportation systems that receive federal financial assistance under 49 U.S.C. Chapter 53 to develop and implement PTASP based on a Safety Management Systems (SMS) approach. Development and implementation of agency safety plans will help ensure that public transportation systems are safe nationwide. This fact sheet summarizes the requirements of this rule and the responsibilities of Florida's transit providers and Metropolitan Planning Organizations (MPOs) in implementing the rule.

PUBLIC TRANSPORTATION AGENCY SAFETY PLANS (PTASP)

Federal Rule Applicability

RECIPIENTS AND SUB-RECIPIENTS OF FTA 5307 FUNDS

FTA is deferring applicability for operators that only receive 5310 and/or 5311 funds.

SMALL PUBLIC TRANSPORTATION PROVIDERS (5307S) Agencies: a) without rail; and b) with fewer than 101 revenue vehicles in operation during peak service may complete their own plan or have their plan drafted or certified by their state DOT.

PUBLIC TRANSPORTATION SAFETY PERFORMANCE MEASURES

FATALITIES

Total number of reportable fatalities and rate per total vehicle revenue miles by mode.



INJURIES

Total number of reportable injuries and rate per total vehicle revenue miles by mode.

SAFETY EVENTS

Total number of reportable events and rate per total vehicle revenue miles by mode.



SYSTEM RELIABILITY

Mean distance between major mechanical failures by mode.

TIMELINE

BY JULY 20, 2021

Iransit providers must have in place a Public Transportation Agency Safety Plan that meets federal requirements and must have established transit safety targets. After this date, transit providers must update transit safety targets annually.

AFTER JULY 20, 2021

Update or amendments to the LRTP and TIP after this date must be developed according to the Transit Safety Rule.

WITHIN 180 DAYS AFTER DATE OF TRANSIT PROVIDER ACTION Safety targets must be

Safety targets must be established by MPOs.

WITH TIP OR LRTP UPDATE

MPOs may choose to update targets for their planning area.

Transit Providers

MPOs

2021 2022 2023 2024

PTASP CERTIFICATION AND REVIEW

RELATIONSHIP OF PTASP TO FLORIDA REQUIREMENTS

Florida requires each Section 5307 and/or 5311 transit provider to have an adopted System Safety Program Plan (SSPP) (Chapter 14-90, Florida Administrative Code). The FTA PTASP rule and Florida's SSPP requirements are similar, but have some differences. Because Section 5307 providers in Florida must already have a SSPP, FDOT recommends that transit agencies revise their existing SSPPs to be compliant with the new FTA PTASP requirements.

FDOT has issued guidance to providers to assist them with revising existing SSPPs to be compliant with the FTA requirements.

While the PTASP rule requires transit providers to establish safety performance targets, the SSPP does not.

PTASP RELATIONSHIP TO OTHER FEDERALLY REQUIRED PLANS AND PRODUCTS



REQUIREMENTS

COORDINATION WITH METROPOLITAN, STATEWIDE, AND NON-METROPOLITAN PLANNING PROCESSES

- » Public transit providers will coordinate with FDOT and affected MPOs in the selection of transit safety performance targets.
- » Providers will give written notice to the MPO(s) and FDOT when the provider establishes transit safety targets. This notice will provide the established targets and the date of establishment.
- » MPOs that establish their own transit safety targets will coordinate with the public transit provider(s) and FDOT in the selection of transit safety performance targets. The MPOs will give written notice to the public transit providers and FDOT when the MPO establishes its own transit safety targets.
- » MPOs that agree to support a public transit provider's safety targets will provide FDOT and the public transit providers documentation that the MPO agrees to do so.

- » Public transit providers that annually draft and certify a PTASP must make the PTASP and underlying safety performance data available to FDOT and the MPOs to aid in the planning process.
- » Public transit providers will update the PTASP and establish transit safety targets annually. MPOs are not required to establish transit safety targets annually each time the transit provider establishes targets. Instead, subsequent MPO targets must be established when the MPO updates the LRTP. MPOs will reflect current provider PTASP targets in the updated TIP.
- » If two or more providers operate in an MPO planning area and establish different safety targets for a measure, the MPO may establish a single target for the MPO planning area or establish a set of targets for the MPO planning area that reflect the differing transit provider targets.

APPENDIX E: Public Notice Records



The Gainesville Sun | The Ledger Daily Commercial | Ocala StarBanner News Chief | Herald-Tribune

PO Box 631244 Cincinnati, OH 45263-1244

PROOF OF PUBLICATION

Ocala Marion Tpo Ocala Marion Tpo 2710 E. SILVER SPRINGS BLVD. OCALA FL 34470

STATE OF FLORIDA, COUNTY OF MARION

The Star Banner, a newspaper printed and published in the city of Ocala, and of general circulation in the County of Marion, State of Florida, and personal knowledge of the facts herein state and that the notice hereto annexed was Published in said newspapers in the issues dated or by publication on the newspaper's website, if authorized, on:

05/03/2022

Legal Clerk

and that the fees charged are legal. Sworn to and subscribed before on 05/03/2022

My commision expires

Publication Cost: \$72.32

Notary, State of WI, County of Brown

7198272 Order No:

522376 Customer No:

PO #:

THIS IS NOT AN INVOICE!

Please do not use this form for payment remittance.

SARAH BERTELSEN Notary Public State of Wisconsin

of Copies:

The Ocala Marion TPO Draft Transportation Improvement Program (TIP) is available for public review.

The Ocala Marion Transportation Planning Organization (TPO) Transportation Improvement Program (TIP) is a five-year schedule of transportation improvements throughout the Metropolitan Planning Area of Marion County. The TIP documents the anticipated timing and cost of transportation projects funded by federal, state and local sources. Projects in the TIP may include roadway and bridge construction; operations; resurfacing; bicycle and pedestrion; transit, aviation and rail.

The Draft TIP for Fiscal Years 2023 to 2027 is available for public review by accessing the TPO website at: https://ocalamariontpo.org/plans-and-programs/transportation-improvement-program-tip. Please use the TPO Feedback Form at https://ocalamariontpo.org/public-involvement/tpo-feedback-form to provide comments by June 24, 2022; or contact Rob Balmes, TPO Director. 352-438-2631; rob.balmes@marionfl.org.

Ocala StarBanner

Public Notices

Originally published at ocala.com on 05/03/2022

The Ocala Marion TPO Draft Transportation Improvement Program (TIP) is available for public review.


The Ocala Marion Transportation Planning Organization (TPO) Transportation Improvement Program (TIP) is a five-year schedule of transportation improvements throughout the Metropolitan Planning Area of Marion County. The TIP documents the anticipated timing and cost of transportation projects funded by federal, state and local sources. Projects in the TIP may include roadway and bridge construction; operations; resurfacing; bicycle and pedestrian; transit, aviation and rail.

The Draft TIP for Fiscal Years 2023 to 2027 is available for public review by accessing the TPO website at: https://ocalamariontpo.org/plans-and-programs/transportation-improvement-program-tip.

Please use the TPO Feedback Form at https://ocalamariontpo.org/public-involvement/tpo-feedback-form to provide comments by June 24, 2022; or contact Rob Balmes, TPO Director. 352-438-2631; rob.balmes@marionfl.org.

May 3, 2022 7198272

Draft Transportation Improvement Program (TIP) is available for public review — Transportation Planning Organization



The Ocala Marion TPO Draft Transportation Improvement Program (TIP) is available for public review.

The Ocala Marion Transportation Planning Organization (TPO) Transportation Improvement Program (TIP) is a five-year schedule of transportation improvements throughout the Metropolitan Planning Area of Marion County. The TIP documents the anticipated timing and cost of transportation projects funded by federal, state and local sources. Projects in the TIP may include roadway and bridge construction; operations; resurfacing; bicycle and pedestrian; transit, aviation and rail.

The **Draft TIP for Fiscal Years 2023 to 2027** is available for public review by accessing the TPO website at: https://ocalamariontpo.org/plans-and-programs/transportation-improvement-program-tip.

Please use the TPO Feedback Form at https://ocalamariontpo.org/public-involvement/tpo-feedback-form to provide comments by **June 24, 2022**; or contact Rob Balmes, TPO Director. 352-438-2631; rob.balmes@marionfl.org.

APPENDIX F: Public and Partner Comments



FY 2023 to 2027 Transportation Improvement Program (TIP)

Public Comments

Summary

The draft Fiscal Years 2023 to 2027 Transportation Improvement Program (TIP) was made available for public and partner agency review on May 3, 2022. The following public comments were received by the TPO.

- **Comment:** "Please expand I-75 and existing roads before destroying farms, nature, and the springs to build new ones. Once these resources are gone they can never be replaced."
 - TPO Response: Noted for public record. The citizen requested to not receive follow up from the TPO. The comment is part of public record and included in the TIP document for future planning considerations.
- Comment: "As a member of the TPO Board who works at Central Florida Community Action Agency and live in Alachua County, one of the things that I've noticed for some of the clients that we serve in Marion County, they have transportation needs to get back and forth to clinical sites that are often located in Belleview, Orlando, etc. I'm not sure if there is some sort of shuttle services that can assist students who are residents and need to travel outside of Marion County for clinicals, work, etc."
 - TPO Response: Noted for public record. The citizen was thanked for the comment and informed it will become part of public record, and included in the TIP document for future planning considerations.
- Comment: "The back and forth regarding opening Ocala Int'l Airport to commercial airlines needs to be resolved in two ways: The designation "International Airport" is misleading. That needs to be changed to something else to reflect the actual air traffic and constituent travel: Regional Airport? Regional Business Airpark? Dump the word "International". Second, a lot of frustration of air travelers having to drive to Orlando or Gainesville could be reduced by a highspeed railway system."
 - TPO Response: Noted for public record. The citizen was thanked for the comment and informed it will become part of public record, and included in the TIP document for future planning considerations.

Fiscal Vears

TRANSPORTATION IMPROVEMENT PROGRAM (TIP) REVIEW CHECKLIST

The following TIP Review Checklist is provided to assist in the review of the TIP. This Review Checklist is to be completed and included in the MPO's final TIP Document.

Comments should be categorized as:

Editorial: Comments may be addressed by MPO, but would not affect approval of the document, i.e., grammatical, spelling and other related errors.

Enhancement: Comments may be addressed by MPO, but would not affect approval of the document, i.e., improve the quality of the document and the understanding for the public (improving graphics, re-packaging of the document, use of plain language, reformatting for clarity, removing redundant language).

Critical: Comment MUST be addressed to meet minimum state and federal requirements to obtain approval. The reviewer must clearly identify the applicable state or federal policies, regulations, guidance, procedures or statutes that the document does not conform with.

If a question is categorized, a comment must be included. In addition, if a question is answered with "no", a comment must also be included. Once the checklist is finalized, please share as a PDF.

MPO:	Ocala Mario	on TPO	included: FY 2023-	2027
Review #:	1 (Draft)	Date of Review: 5/10/22	Reviewed by: LLH	
TIP Forma	t & Content			
Does the covadoption?	ver page include	the MPO name, address correct fiscal years, and	I provide a location to add the date of	Yes ⊠ No □
No commen	t Click he	ere to enter comments		Page Numbers: 1
	Page nu	mbers referenced are page numbers of pdf		
Does the Tal	ole of Contents	show the title of each section with correct page r	number?	Yes ⊠ No □
No commen	t Click he	ere to enter comments		Page Numbers: 4
	Click he	ere to enter notes		
		ement that it was developed following state and f his would be an MPO resolution or signed signatu	·	Yes ⊠ No □
No commen	t Click he	ere to enter comments		Page Numbers: 2
	Click he	ere to enter notes		
Does TIP inc	lude a list of def	finitions, abbreviations, funding and phase codes	and acronyms?	Yes ⊠ No □
No commen	t Click he	ere to enter comments		Page Numbers: 21 and 138
	List of fu	and codes starts on page 21. Glossary of Terms and Acr	onyms begins on page 138.	

TIP Narrative Does the TIP begin with a statement of purpose (provide a prioritization of projects covering a five-year period that is consistent with LRTP, contains all transportation projects MPA funded with FHWA & FTA funds and Yes 🛛 No □ regionally significant projects regardless of funding source)? [23 C.F.R. 450.326(a)]; [49 U.S.C. Chapter 53] No comment Click here to enter comments Page Numbers: 5 Click here to enter notes Was the TIP developed by MPO in cooperation with the state and public transit operator, who provided the MPO with estimates of available Federal and State funds for the MPO to develop the financial plan? [s. 339.175(8) F.S.]; Yes 🖂 No □ [23 C.F.R. 450.326(a)] No comment Click here to enter comments Page Numbers: 5 Click here to enter notes Does the TIP demonstrate that there are sufficient funds (federal, state, local and private) to implement proposed transportation system improvements, identifies any innovative financing techniques through comparison of revenues and costs for each year? It is recommended that the TIP include a table(s) that compares the funding No \square Yes 🖂 sources and amounts, by year to the total project costs. [23 C.F.R. 450.326(k)]; [23 C.F.R. 450.326(j)]; [s. 339.175(8)(c)(3) F.S]. No comment Click here to enter comments. Page Numbers: 20 Click her to enter notes Does the TIP describe project selection process and state that it is consistent with the federal requirements in Yes 🗵 No □ 23 C.F.R 450.332(b) and for non-TMA MPOs 23 C.F.R. 450.332(c)? No comment Click here to enter comments Page Numbers: 24 Click here to enter notes Does the TIP identify the MPO's criteria and process for prioritizing implementation of the transportation plan elements (including multimodal tradeoffs) for inclusion in the TIP and explain any changes in priorities from the Yes 🗵 No □ previous TIP? The MPO's TIP project priorities must be consistent with the LRTP. [23 C.F.R 450.326(n)(1)] No comment Click here to enter comments Page Numbers: 24 Click here to enter notes Does the TIP describe how projects are consistent with MPO's LRTP and to the extent feasible, with port and aviation masterplans, public transit development plans, and approved local government comprehensive plans for Yes 🖂 No □ those local governments located within the MPO area? [s. 339.175(8)(a) F.S.] For consistency guidance, see Section 1. Florida LRTP Amendment Thresholds. No comment Click here to enter comments Page Numbers: 8 Click here to enter notes Does the TIP cross reference projects with corresponding LRTP projects, when appropriate? [s. 339.175(8)(c)(7) Yes 🗵 No □ F.S.] Click here to enter comments No comment Page Numbers: 32 Click here to enter notes Does the TIP include the FDOT Annual List of Obligated Projects or a link? The annual listing is located for Yes 🖂 No □ download HERE. [23 C.F.R. 450.334]; [s.339.175(8)(h), F.S.]

Updated: 7/15/2021 Page **2** of **4**

No comment	Click here to enter comments	Page Numbers: 102
	Click here to enter notes	
	eloped with input from the public? [23 C.F.R. 450.316]; [23 C.F.R. 450.326(b)]; The document echniques used to reach citizens (flyers, websites, meeting notices, billboards, etc.)	Yes ⊠ No □
No comment	Click here to enter comments	Page Numbers: 7
	Click here to enter notes	
	es the TIP discuss the MPO's current FDOT annual certification and past FHWA/FTA quadrennial PO should include anticipated date of next FHWA/FTA quadrennial certification.	Yes ⊠ No □
		N/A 🗆
No comment	Click here to enter comments	Page Numbers: 8
	Click here to enter notes	
management promanagement and	cuss of the congestion management process? All MPOs are required to have a congestion occess that provides for the effective doperation of new and existing facilities using travel demand reduction and operational ategies. S 339.175(6)(c)(1), F.S.	Yes ⊠ No □
No comment	Click here to enter comments	Page Numbers: 10
	Click here to enter notes	
	cuss Transportation Disadvantaged (TD) services developed and a description of costs and D services, as well as a list of improvements funded with TD funds? [s.427.015(1) F.S. AND 41-	Yes ⊠ No □
No comment	Click here to enter comments	Page Numbers: 11
	Click here to enter notes	
Does the TIP disc targets for:	cuss how, once implemented, the MPO will make progress toward achieving the performance	
•	performance measures	
	performance measures	
	performance measures	
	ent performance measures	Yes ⊠ No □
✓ State a	sset management plan	
0	Including risk to off-system facilities during emergency events (if applicable) reight plan	
If the MPO incor	corated the Performance Measures Template directly or adapted it to suit their need, they will ements. [23.C.F.R 450.326(c)]	
No comment	Click here to enter comments	Page Numbers: 12
	Click here to enter notes	
	cuss anticipated effect of achieving the performance targets identified in the LRTP, linking	
	ities to those performance targets for:	Vaa M Na 🗆
	performance measures	Yes ⊠ No □
	performance measures	
✓ Bridge	performance measures	

TRANSPORTATION IMPROVEMENT PROGRAM

Review Checklist

✓	Pavement	performance	measures
---	----------	-------------	----------

- ✓ State asset management plan
- ✓ State freight plan

If the MPO incorporated the Performance Measures Template directly or adapted it to suit their need, they will have met requirements. [23.C.F.R 450.326(d)]

No comment Click here to enter comments

Click here to enter notes

Detail Project Listing for Five Fiscal Years

Does each project in the TIP document shall include the following information?

- ✓ Sufficient description of project (type of work, termini, and length)
- ✓ Financial Project Number (FPN)
- ✓ Estimated total project cost and year anticipated funding
- √ Page number or identification number where project can be found in LRTP (spot check)
- ✓ Category of Federal Funds and source(s) of non-Federal Funds
- ✓ FTA section number included in project title or description

No comment Click here to enter comments Page Numbers: 31

Click here to enter notes

TIP Review

Did the MPO upload the document into the MPO Document Portal for review by District staff, Office of Policy Planning, Florida Commission for the Transportation Disadvantaged, Department of Economic Opportunity, FTA, Yes 🗵 No 🗆 & FHWA?

No comment Click here to enter comments Page Numbers:

Click here to enter notes


TIP Review Checklist Updated: 7/15/2021

Page Numbers: 12

Yes ⊠ No □

APPENDIX G: Glossary of Terms and Acronyms		

Glossary of Terms and Acronyms



ACRYONYM	NAME	DESCRIPTION
3C	Continuing, Cooperative and Comprehensive	A Continuing, Cooperative and Comprehensive (3C) process is required for all Metropolitan Planning Organizations (MPO) to be eligible for Federal transportation funding.
ACS	American Community Survey	The American Community Survey is an ongoing survey that provides vital information on a yearly basis about our nation and its people.
ADA	Americans with Disabilities Act	The Americans with Disabilities Act (ADA) prohibits discrimination against people with disabilities in employment, transportation, public accommodation, communications, and governmental activities.
ATMS	Automated Traffic Management System	ATMS is used to improve the efficiency of the transportation network. ATMS utilizes data-analysis and communication technology to reduce congestion in real-time due to crashes and other traffic problems.
BEA	Bureau of Economic Analysis	Federal agency within the Department of Commerce that provides economic data and projections.
BLS	Bureau of Labor Statistics	Federal agency within the Department of Labor that tracks federal employment data.
BTS	Bureau of Transportation Statistics	The Bureau of Transportation Statistics was established as a statistical agency in 1992. The Intermodal Surface Transportation Efficiency Act (ISTEA) of 1991 created BTS to administer data collection, analysis, and reporting and to ensure the most cost-effective use of transportation- monitoring resources.
CAAA	Clean Air Act Amendments of 1990	The original Clean Air Act was passed in 1963, but the national air pollution control program is actually based on the 1970 revision of the law. The Clean Air Act as amended in 1990 made major changes and contains the most far reaching revisions of the 1970 law.
CAC	Citizen Advisory Committee	The Citizens Advisory Committee (CAC) advises the TPO on local transportation issues based on the input of citizens they represent in the area. The TPO strives to keeps the composition of the CAC diverse in terms of geographic location and professions represented.
CBSA	Core Based Statistical Areas	CBSAs consist of the county or counties or equivalent entities associated with at least one core (urbanized area or urban cluster) of at least 10,000 population plus adjacent counties having a high degree of social and economic integration with the core. Social and economic integration is measured in the form of commuting and other reoccurring travel.
СЕМРОА	Central Florida Metropolitan Planning Organization Alliance	A partnership of Transportation Planning Organizations in Central Florida created to provide transportation solutions throughout the region.
CFR	Code of Federal Regulations	The codification of the rules published in the Federal Register by the executive departments and agencies of the Federal Government. These are the administrative rules and regulations that clarify the impact of the United States Code (USC) or the law.

ACRYONYM	NAME	DESCRIPTION
CFRPM	Central Florida Regional Planning Model	Travel demand forecasting tool used by numerous planning agencies throughout central Florida.
CMAQ	Congestion Mitigation and Air Quality Improvement Program	The CMAQ program funds transportation projects and programs in air quality non-attainment and maintenance areas that reduce traffic congestion and transportation related emissions (ozone, carbon monoxide, particulate matter, etc.).
СМР	Congestion Management Process	A systematic approach required in transportation management areas (TMAs) that provides for effective management and operation. Provides information on transportation system performance and finds alternative ways to alleviate congestion and enhance the mobility of people and goods, to levels that meet state and local needs.
СТС	Community Transportation Coordinator	Community Transportation Coordinators are businesses or county departments responsible for arrangement of transportation services delivered to the transportation disadvantaged. (Definition taken from Lee MPO - http://leempo.com/programs-products/transportation- disadvantaged/).
CTD	Commission for Transportation Disadvantaged	Created in 1989, the CTD was created to provide statewide policy guidance to Florida's Transportation Disadvantaged Program, which coordinates funs to provide older adults, persons with disabilities and people with limited access to employment, health care and educational opportunities (Definition taken from NCFRPC - http://www.ncfrpc. org/TD/td.html).
СТРР	Census Transportation Planning Products	The CTPP is a set of special tabulations designed by and for transportation planners using large sample surveys conducted by the Census Bureau.
СТЅТ	Community Traffic Safety Team	An organization created to inform the public about transportation safety issues. Major events conducted by the Marion County CTST include "Walk Your Child to School Day", a mock DUI scenario, and a Battle of the Belts competition.
DBE	Disadvantaged Business Enterprise	The DBE program ensures that federally-assisted contracts for transportation projects are made available for small businesses owned/ controlled by socially and economically disadvantaged individuals (Definition taken from FHWA - https://www.fhwa.dot.gov/civilrights/ programs/dbe/).
DOPA	Designated Official Planning Agency	An agency that assists the Florida Commission for the Transportation Disadvantaged (CTD) in the coordination of safe, efficient, cost effective transportation services to those who are transportation disadvantaged. (Definition taken from CTD - https://ctd.fdot.gov/ communitytransystem.htm)
DRI	Development of Regional Impact	A large-scale development project that may impact multiple counties or jurisdictions
EIS	Environmental Impact Statement	Report developed as part of the National Environmental Policy Act requirements, which details any adverse economic, social, and environmental effects of a proposed transportation project for which Federal funding is part of the project.

ACRYONYM	NAME	DESCRIPTION
EPA	Environmental Protection Agency	The federal regulatory agency responsible for administering and enforcing federal environmental laws, including the Clean Air Act, the Clean Water Act, the Endangered Species Act, and others.
ETDM	Efficient Transportation Decision Making	Developed by the Florida Department of Transportation (FDOT) to streamline the environmental review process, ETDM helps protect natural resources by involving stakeholders early in the transportation planning process. Specifically, ETDM is used to identify the impacts may occur from planned transportation projects.
FAA	Federal Aviation Administration	FAA provides a safe, secure, and efficient global aerospace system that contributes to national security and the promotion of US aerospace safety.
FAST Act	Fixing America's Surface Transportation Act	The Fixing America's Surface Transportation (FAST) Act is five-year legislation that was enacted into law on December 4, 2015. The main focus of the legislation is to improve the Nation's surface transportation infrastructure, including our roads, bridges, transit systems, and rail transportation network.
FDOT	Florida Department of Transportation	Originally named the Florida State Road Department, the Florida Department of Transportation (FDOT) was created in 1969. FDOT's mission is to ensure the mobility of people and goods, enhance economic prosperity, and preserve the quality of the environment and community (Definition taken from State of Florida-https://jobs.myflorida.com/go/ Department-of-Transportation/2817700/).
FHWA	Federal Highway Administration	A branch of the U.S. Department of Transportation that administers the federal- aid highway program, providing financial assistance to states to construct and improve highways, urban and rural roads, and bridges.
FMTP	Freight Mobility and Trade Plan	FDOT's Freight Mobility and Trade Plan (FMTP) defines policies and investments that will enhance Florida's economic development into the future.
FSUTMS	Florida Standard Urban Transportation Modeling Structure	FSUTMS is a computerized planning model that allows users to better predict the impact of transportation policies and programs by providing a standardized framework for the development, use and sharing of models.
FTA	Federal Transit Administration	A branch of the U.S. Department of Transportation that administers federal funding to transportation authorities, local governments, and states to support a variety of locally planned, constructed, and operated public transportation systems throughout the U.S., including buses, subways, light rail, commuter rail, streetcars, monorail, passenger ferry boats, inclined railways, and people movers.
FTP	Florida Transportation Plan	Florida's long-range plan that guides current transportation decisions. The plan outlines transportation issues and solutions related to improving safety, efficiency, population growth, economic development, and access to transit and other modes of transportation.
FY	Fiscal Year/ Federal Fiscal Year	The TPO's Fiscal Year is from July 1 to June 30. The Federal Fiscal Year is from October 1 to September 30.

ACRYONYM	NAME	DESCRIPTION
GIS	Geographic Information System	Computerized data management system designed to capture, store, retrieve, analyze, and display geographically referenced information.
HOV	High-Occupancy Vehicle	Vehicles carrying two or more people.
HSIP	Highway Safety Improvement Program	The goal of the HSIP program is to achieve a significant reduction in traffic fatalities and serious injuries on all public roads, including non-State-owned public roads and roads on tribal lands.
HUD	Department of Housing and Urban Development	HUD's mission is to increase homeownership, support community development and increase access to affordable housing free from discrimination. HUD's Community Development Block Grant Program (CDBG) is a program with many resources that are used to help address a wide array of community development needs, including sidewalks and other transportation infrastructure.
IIJA	Infrastructure Investment and Jobs Act	Commonly referred to as the Bipartisan Infrastructure Bill, IIJA was signed into law by President Biden on November 15, 2021. IIJA includes \$550 billion in new funding for transportation infrastructure. IIJA authorizes \$1.2 trillion in total spending.
IRI	International Roughness Index	International Roughness Index (IRI) is used by transportation professionals around the world as a standard to quantify road surface roughness. IRI is highly useful for assessing overall roadway pavement ride quality; a higher IRI value indicates a rougher road surface.
ITS	Intelligent Transportation Systems	Electronics, photonics, communications, or information processing to improve the efficiency or safety of the surface transportation system.
LOS	Level of Service	Level of Service (LOS) is a term that describes the operating conditions a driver, transit users, bicyclist, or pedestrian will experience while traveling on a particular street, highway or transit vehicle. LOS is used in transportation planning as a data friendly tool to help aid in the decision making process regarding road capacity. LOS data allows planners to make more informed decisions regarding transportation projects.
LOPP	List of Priority Projects	The List of Priority Projects (LOPP) is a formalized list developed each year by the TPO in collaboration with local government partners, and as required by state statute. The LOPP contains the highest priorities for future transportation projects and investments to receive consideration for federal and state funding.
LRTP/MTP	Long-Range Transportation Plan (or Metropolitan Transportation Plan)	A document that serves as the defining vision for the region's transportation systems and services. The LRTP addresses a planning horizon of no less than a 20-years and is developed, adopted, and updated every five years by the TPO. The most recent LRTP was adopted in December 2015. The plan can be viewed on the TPO website at: https://ocalamariontpo.org/plans-and-programs/long-range- transportation-plan-Irtp/.

ACRYONYM	NAME	DESCRIPTION
LOTTR	Level of Travel Time Reliability	The Level of Travel Time Reliability (LOTTR) is the ratio of the 80th percentile travel time to the normal travel time (50th percentile) throughout a full calendar year. Data for this measure is derived from the FHWA National Performance Management Research Data set (NPMRDS).
MAP-21	Moving Ahead for Progress in the 21st Century	The Moving Ahead for Progress in the 21st Century Act (P.L. 112-141), was signed into law in 2012. Funding surface transportation programs at over 105 billion for fiscal years (FY) 2013 and 2014, MAP-21 is the first long-term highway authorization enacted since 2005. MAP-21 creates a streamlined and performance-based surface transportation program and builds on many of the highway, transit, bike, and pedestrian programs and policies established in 1991.
МРА	Metropolitan Planning Area	The geographic area determined by agreement between the transportation planning organization (TPO) for the area and the Governor, in which the metropolitan transportation planning process is carried out.
МРО	Metropolitan Planning Organization	An MPO, also known as a TPO, is a forum for cooperative transportation decision-making for metropolitan planning areas. In order for a TPO to be designated as an MPO, an urban area must have a population of at least 50,000 as defined by the US Census Bureau.
MPOAC	Metropolitan Planning Organization Advisory Council	A planning and policy organization created to assist individual MPO/TPOs across Florida in building a more collaborative transportation planning process.
MSA	Metropolitan Statistical Area	A Core Based Statistical Areas associated with at least one urbanized area that has a population of at least 50,000. The metropolitan statistical area comprises the central county or counties or equivalent entities containing the core, plus adjacent outlying counties having a high degree of social and economic integration with the central county or counties as measured through commuting.
NTD	National Transit Database	The National Transit Database (NTD) is the repository of data for the financial, operating and asset conditions of the nation's transit systems.
NEPA	National Environmental Policy Act of 1969	Established requirements that any project using federal funding or requiring federal approval, including transportation projects, examine the effects of proposed and alternative choices on the environment before a federal decision is made.
NHPP	National Highway Performance Program	The NHPP provides support for the condition and performance of the National Highway System (NHS), for the construction of new facilities on the NHS.
NHPP (Bridge)	National Highway Performance Program (Bridge)	Reconstruction, resurfacing, restoration, rehabilitation, or preservation of a bridge on a non-NHS Federal-aid highway (if Interstate System and NHS Bridge Condition provision requirements are satisfied) [23 U.S.C. 119(i)].
NHS	National Highway System	This system of highways designated and approved in accordance with the provisions of 23 U.S.C. 103(b) (23CFR500).

ACRYONYM	NAME	DESCRIPTION
PD&E	Project Development and Environmental Study	A study conducted to determine feasible building alternatives for transportation projects and their social, economic and environmental impacts. PD&E studies are required per the National Environmental Policy Act (NEPA). (Definition taken from FDOT, District 7 - https://www.fdotd7studies.com/what-is-a-pde-study.html).
PEA	Planning Emphasis Area	Planning Emphasis Areas set planning priorities that are supportive of the statewide Florida Transportation Plan (FTP), and give importance to topics that all MPOs are encouraged to address in their respective planning programs.
PM	Performance Management	Performance Management (PM) serves as federally required strategic approach that uses system data and information guide investment and policies to achieve national goals.
РРР	Public Participation Plan	The Public Participation Plan documents the goals, objectives and strategies for ensuring all individuals have every opportunity to be involved in transportation planning decisions. The plan is designed to provide a transparent planning process that is free from any cultural, social, racial or economic barriers and offers multiple opportunities for public participation and input.
PTASP	Public Transportation Agency Safety Action Plan	A plan that is developed by transit agencies to identify responsibilities for safety and day to day implementation of a safety management system.
RPC	Regional Planning Council	Organizations designated by Florida law to provide planning and technical expertise to local governments in order to promote regional collaboration.
SHSP	Strategic Highway Safety Plan	This is a statewide and coordinated safety plan that provides a comprehensive framework for eliminating highway fatalities and reducing serious injuries on all public roads.
SIS	Strategic Intermodal System	A network of transportation facilities important to the state's economy and mobility. The SIS was created to focus the state's limited resources on the facilities most significant for interregional, interstate and international travel (Definition taken from FDOT - https://www.fdot.gov/planning/sis/default.shtm).
SOV	Single-Occupancy Vehicle	Any motor vehicle operated or driven by a single person.
STBG	Surface Transportation Block Grant Program	The STBG federal funding promotes flexibility in State and local transportation decisions and provides flexible funding to best address State and local transportation needs.
STIP	Statewide Transportation Improvement Program	The STIP is a statewide prioritized listing/program of transportation projects covering a period of four years that is consistent with the long-range statewide transportation plan, metropolitan transportation plans, and TIPs, and required for projects to be eligible for funding under title 23 U.S.C. and title 49 U.S.C. Chapter 53.
STP	Surface Transportation Program	Federal-aid highway funding program that supports a broad range of surface transportation capital needs, including many roads, transit, sea and airport access, vanpool, bike, and pedestrian facilities.

ACRYONYM	NAME	DESCRIPTION
TAC	Technical Advisory Committee	The Technical Advisory Committee provides technical expertise to the TPO by reviewing transportation plans, programs and projects primarily from a technical standpoint. The TAC is comprised of professional planners, engineers, and other state and local professionals.
ТАМР	Transportation Asset Management Plan	The TAMP outlines the process for effectively operating, maintaining and improving the physical transportation assets in Florida (e.g., roads, bridges, culverts).
TAZ	Traffic Analysis Zone	A defined geographic area used to tabulate traffic-related land use data and forecast travel demand. Traffic Analysis Zones typically consist of one or more Census blocks/tracts or block groups.
TD	Transportation Disadvantaged	Transportation Disadvantaged includes individuals with physical and economic challenges and senior citizens facing mobility issues.
TDLCB	Transportation Disadvantaged Local Coordinating Board	The TDLCB coordinates transportation needs of the disadvantaged, including individuals with physical and economic challenges and senior citizens facing mobility issues. The Board helps the TPO identify local service needs of the Transportation Disadvantaged (TD) community to the Community Transportation Coordinator (CTC).
TDM	Transportation Demand Management	Programs designed to reduce demand for transportation through various means, such as the use of public transit and of alternative work hours.
TDP	Transit Development Plan	The Transit Development Plan (TDP) represents the community's vision for public transportation in the Ocala Marion TPO service area for a 10- year span. Updated every five years, the Plan provides a comprehensive assessment of transit services in Marion County. Specifically, the TDP details SunTran's transit and mobility needs, cost and revenue projections, and community transit goals, objectives, and policies.
TIP	Transportation Improvement Program	A TIP is a prioritized listing/program of transportation projects covering a period of five years that is developed and formally adopted by a TPO as part of the metropolitan transportation planning process, consistent with the metropolitan transportation plan, and required for projects to be eligible for funding under title 23 U.S.C. and title 49 U.S.C. Chapter 53.
TMA	Transportation Management Area	An urbanized area with a population over 200,000 (as determined by the latest decennial census) or other area when TMA designation is requested by the Governor and the TPO (or affected local officials), and officially designated by the Administrators of the FHWA and FTA. The TMA designation applies to the entire metropolitan planning area.
TMIP	Travel Model Improvement Program	TMIP supports and empowers planning agencies through leadership, innovation and support of planning analysis improvements to provide better information to support transportation and planning decisions.

ACRYONYM	NAME	DESCRIPTION
TOD	Transit Oriented Development	Transit-oriented development, or TOD, is a type of community development that includes a mixture of housing, office, retail and/or other amenities integrated into a walkable neighborhood and located within a half-mile of quality public transportation (Definition taken from Reconnecting America-www.reconnectingamerica.org).
ТРМ	Transportation Performance Management	FHWA defines Transportation Performance Management as a strategic approach that uses system information to make investment and policy decisions to achieve national performance goals.
ТРО	Transportation Planning Organization	A TPO, also known as an MPO, is a forum for cooperative transportation decision-making for metropolitan planning areas. In order for a TPO to be designated, an urban area must have a population of at least 50,000 as defined by the US Census Bureau.
TRB	Transportation Research Board	The mission of the Transportation Research Board (TRB) is to promote innovation and progress in transportation through research.
TRIP	Transportation Regional Incentive Program	Created in 2005, the program provides state matching funds to improve regionally significant transportation facilities.
TTTR	Truck Travel Time Reliability Index	The Truck Travel Time Reliability Index (TTTR) is defined as the ratio of longer truck travel times (95th percentile) compared to normal truck travel times (50th percentile) on the interstate system.
UA	Urbanized Area	A statistical geographic entity delineated by the Census Bureau, consisting of densely settled census tracts and blocks and adjacent densely settled territory that together contain at least 50,000 people.
ULB	Useful Life Benchmark	The expected lifecycle or the acceptable period of use in service for a transit capital asset, as determined by the transit agency or by a default benchmark provided by the Federal Transit Administration.
UPWP	Unified Planning Work Program	UPWP means a Scope of Services identifying the planning priorities and activities to be carried out within a metropolitan planning area. At a minimum, a UPWP includes a description of planning work and resulting products, who will perform the work, time frames for completing the work, the cost of the work, and the source(s) of funds.
USC	United States Code	The codification by subject matter of the general and permanent laws of United States.
USDOT	United States Department of Transportation	When used alone, indicates the U.S. Department of Transportation. In conjunction with a place name, indicates state, city, or county transportation agency.
YOE	Year of Expenditure	The current dollar in the year (adjusted for inflation) during which an expenditure is made or benefit realized, such as a project being constructed.
VMT	Vehicle Miles Traveled	A measurement of miles traveled by vehicles within a specified region for a specified time period (Definition taken from Wikipedia).

APPENDIX H: Project Changes from Prior TIP

Project Changes from Prior Transportation Improvement Program (TIP)

The following lists (2) summarize major projects that were programmed in the previous FY 2022 to FY 2026 TIP and their respective status toward implementation. This includes projects that were advanced; completed; under construction (2022); or deferred.

Changes to total project funding are also noted for major projects programmed in both the previous FY 2022 to FY 2026 TIP and the current FY 2023 to FY 2027 TIP.

	Project Status from Prior TIP: Advanced, Completed, Con	nstruction or Deferred	
Project			FY 22-26 TIP
Number/FM	Project Description	Project Status	Funding
2386481	SR 45 (US 41) from SW 110th Street to North of SR 40	Deferred Out	\$44,211,268
4112565	SR 35 (US 301) Dallas Pond Redesign	Constrution 2022	\$537,379
4336511	CR 484 from SW 20th Avenue to CR 475A	Construction 2022	\$15,302,481
4336611	U.S. 441 from SR 40 to SR 40A (Broadway)	Construction 2022	\$3,607,422
4348441	CR 42 at SE 182nd Avenue	Deferred to FY 23	\$407,200
4354842	Pruitt Trail from SR 200 to Pruitt Trailhead	Deferred to FY 26	\$2,158,000
4364742	Saddlewood Elementary School Sidewalks	Construction 2022	\$317,096
4364743	Legacy Elementary School Sidewalks	Construction 2022	\$1,411,659
4375962	SR 40 from NW 27th Street to SW 7th Street Sidewalks	Completed 2021	\$913,539
4384271	Marion County Airport Airfield Pavement Improvements	Deferred to FY 25	\$4,833,608
4384771	Ocala International Airport Taxiway Improvements	Deferred to FY 26	\$6,500,000
4407801	Ocala International Airport Pavement Rehabilitation	Deferred to FY 24	\$1,978,750
4408801	Marion Oaks Marion Oaks Manor Sidewalk	Construction 2022	\$36,210
4431701	SR 93 (I-75) from Sumter County to SR 200	Construction 2022	\$30,271,013
4437301	U.S. 301/U.S. 441 South of Split to North of Split Landscape	Construction 2022	\$372,839
4453211	Wildwood Mainline Weigh-In Motion (WIM) Screening	Construction 2022	\$4,621,712
4456871	U.S. 41/Williams from Brittan Alexander Bridge to River Road	Advanced to FY 22	\$551,496
4458001	SR 40 at SR 492 (NE 14th Street)	Advanced to FY 22	\$987,415
4471371	SR 200 Bridges and SR 40 Bridge Deck Rehabilitation	Construction 2022	\$1,010,681
4483891	NW 9th Street at Railroad Crossing #627174G	Completed 2022	\$207,629
4485751	Ocala International Airport ARFF Building	Deferred to FY 27	\$1,608,894

	Major Project Total Funding Changes: Prior TIP t	to Current TIP	
Project		Project Schedule	Change in
Number/FM	Project Description	Changes	Project Funding
2386481	SR 45 (US 41) from SW 110th St to North of SR 40	Deferred Out	-\$44,211,268
4336511	CR 484 from SW 20th to CR 475A	None	-\$2,874,947
	I-75 (SR 93) at NW 49th Street from end of NW 49th to NW		
4352091	35th	None	-\$2,922,305
	I-75 (SR 93) Rest Area Marion County, N/O CR 484 to S/O SR		
4385621	200	None	\$8,409,437
4392341	SR 200 from I-75 to US 301	None	\$5,749,473
4411411	SR 464 from US 301 to SR 35 (Baseline)	None	\$2,314,249
4452121	SR 200 (US 301) from S/O NE 175th to Alachua County Line	None	-\$481,617
4452171	SR 326 from NW 12th to SR 40	None	\$3,421,516
4457011	SE Abshier Boulevard from SE Hames to N/O SE Agnew Road	None	\$566,843

APPENDIX I: List of Projects in 2045 LRTP

FIGURE 7.2: 2021-2025 PROJECTS

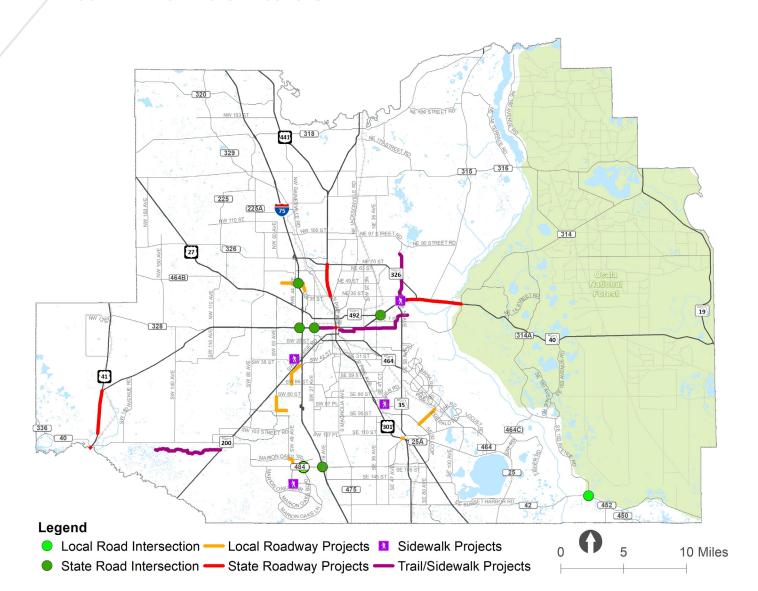


TABLE 7.2: 2021-2025 PROJECTS

PROJECT TYPE	FACILITY	FROM	то	IMPROVEMENT
	SR 45 (US 41)	SW 110TH St	N of SR 40	Add Lanes & Reconstruct
	SR 40	End of 4 Lanes	E of CR 314	Add Lanes & Reconstruct
	CR 484	SW 20TH Ave	CR 475A	Interchange Improvement
	SR 40	at SW 40th Ave and SW 27th Ave		Add Turn Lane(s)
	I-75(SR 93)	End of NW 49th St	End of NW 35th St	New Interchange
State/Federal Funded Roadway Investmens	US 441	SR 40	SR 40A (SW Broadway)	Traffic Ops Improvement
	E SR 40	At SR 492		Traffic Signals
	SR 40	SW 27th Ave	MLK Jr. Ave	Safety Project
	US 41/Williams St	Brittan Alexander Bridge	River Rd	Safety Project
	SR 25	NW 35th St	SR 326	Safety Project
	CR 42	at SE 182ND		Add Turn Lane(s)
	SE Abshier Blvd	SE Hames Rd	N of SE Agnew Rd	Traffic Signals
	Emerald Road Extension	SE 92nd Loop	Florida Northern Railroad	New 2 Lane
	NW 49th Street Ext	NW 44th Ave	NW 35th Ave	New 4 Lane
Local Funded	NW 49th Street	1.1 miles west of NW 44th Ave	NW 44th Ave	New 2 Lane
Roadway Investments	SW 49th/40th Ave	SW 66th St	SW 42nd St Flyover	New 4 Lane divided
	SW 49th Ave	Marion Oaks Trail	CR 484	New 4 Lane
	SW 90th St	SW 60th Ave	0.8 miles E of SW 60th Ave	New 2 Lane
	SW 60th Ave	SW 90th St	SW 80th St	Traffic Signals
	CR 484	at Marion Oaks Blvd		Add Turn Lanes, Modify Signals
	Silver Springs State F	P <mark>ark</mark>		Pedestrian Bridges
	Pruitt Trail	SR 200	Pruitt Trailhead	Bike Path/Trail
	Indian Lake Trail	Silver Springs State Park	Indian Lake Park	Bike Path/Trail
Pedestrian/ Bicycle	Downtown Ocala Trail	SE Osceola Ave	Silver Springs State Park	Bike Path/Trail
Investments	SR 40	NW 27th Ave	SW 7th Ave	Sidewalks
	Marion Oaks- Sunrise/Horizon	Marion Oaks Golf Way	Marion Oaks Manor	Sidewalks
	Saddlewood Elemen	tary Sidewalks		Sidewalks
	Legacy Elementary S	Sidewalks		Sidewalks
Technological Investments	Marion County/ Ocal	a ITS Operational Support		ITS Communication System

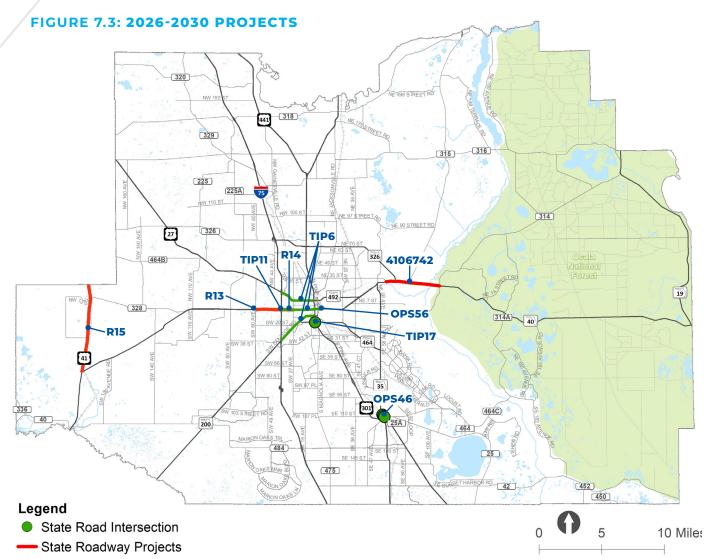


TABLE 7.3: 2026-2030 PROJECTS

FUNDING	ID	FACILITY	FROM	то	PROJECT DESCRIPTION
	TIP6	I-75 FRAME Off System			ITS infrastructure
	TIP17	US 441	at SR 464		Turn lane
	TIP11	SR 40	SW 40th Ave	SW 27th Ave	Left turn lane
	R15	US 41	SR 40	Levy County Line	Widen to 4 lanes
State/ Federal	OPS46	SR 35	at Foss Rd, Robinson Rd, Hames Rd		Intersection geometry
Funded	R13	SR 40	SW 60th Avenue	1-75	Widen to 6 lanes
	R14	SR 40	1-75	SW 27th Avenue	Widen to 6 lanes
	OPS56	SR 40 Downtown Operational Imp.	US 441	NE 8th Ave	Complete Street
	4106742	SR 40	from end of 4 lanes	to East of CR 314	Widen to 4 lanes

APPENDIX J: FDOT TIP Project Detailed Report

Federal Aid Management (Cynthia Lorenzo - Director)

STIP Project Detail and Summaries Online Report ** Repayment Phases are not included in the Totals **

Selection Criteria	
TIP	Detail
County/MPO Area:Ocala-Marion TPO	All Funds
Number Of Years:5	As Of: $4 = 04/11/22$
Version:G1	

				HIGHWAYS				
Item Number: 43365		-	-	tion: CR 484 I				
District: 05 Cour	nty: MARION	Туре	of Work:	NTERCHANG	SE IMPRO	OVEMENT	Pr	oject Length: 0.741
					Fisca	l Year		
Phase / Responsible		<2023	2023	2024	2025	2026	2027	>2027 All Years
PRELIMINARY ENGI	NEERING / M	ANAGED B	Y FDOT		•		·	•
Fund ACSL-ADVA	NCE							
Code: CONSTRUCT	ΓΙΟΝ (SL)	10,000						10,0
ACSN-ADVA	NCE							
CONSTRUCT	TION (SN)	111,747						111,7
SA-STP, ANY	' AREA	144,783						144,7
SL-STP, ARE	AS <= 200K	51,687	1					51,6
SN-STP, MAI NON-URBAN		2,202,713						2,202,7
Phase: P	RELIMINARY							
ENGINE	ERING Totals	2,520,930						2,520,9
			•	<u> </u>	•	<u>, </u>	•	
RIGHT OF WAY / MA	NAGED BY F	DOT						
Fund ACSL-ADVA	NCE							
Code: CONSTRUCT	ΓΙΟΝ (SL)	150,489						150,4
ACSN-ADVA	NCE							
CONSTRUCT	ΓΙΟΝ (SN)	31,250						31,2
GFSL-GF ST								
<200K<5K (S	MALL URB)	34,783						34,7
GFSN-GF ST	PBG <5K							
(RURAL)		186,511						186,5
SL-STP, ARE	AS <= 200K	478,579						478,5
SN-STP, MAI								
NON-URBAN		1,309,489						1,309,4
Phase: RIGHT OF	WAY Totals	2,191,101						2,191,1
RAILROAD & UTILIT	IES / MANAG	ED BY FDO	Т					
Fund ACSN-ADVA	-							
Code: CONSTRUCT	, ,	1,688,285						1,688,2
GFSL-GF ST								
<200K<5K (S		83,924	-					83,9
SA-STP, ANY		241,951	-					241,9
SL-STP, ARE	AS <= 200K	992,858	3					992,8
	RAILROAD &							
UTI	LITIES Totals	3,007,018						3,007,0
CONSTRUCTION / N		FDOT						
Fund ACFP-AC FR	EIGHT							
Code: PROG (NFP)		9,271,487		47,520)			9,319,0
ACSN-ADVA								
CONSTRUCT	, ,	190,712						190,7
GFSA-GF ST	PBG ANY							
AREA		1,004,134						1,004,1
		220,212						220,2

GFSN-GF STPBG <5K (RURAL)								
LF-LOCAL FUNDS	21,958						+	21,958
SA-STP, ANY AREA	169,113							169,113
Phase: CONSTRUCTION Totals			47,520					10,925,136
Item: 433651 1 Totals			47,520					18,644,185
14 N. I. 400054.4			00.404.5	DOM 0144 0	OTIL A)/E	NUE TO OF	2.4754	
Item Number: 433651 4 District: 05 County: MAR	-	t Descriptior Type of V	n: CR 484 F Vork: LAND		OTH AVE			gth: 0.414Ml
DI	0000	2000	0004	Fiscal Y		0007	2007	A 11 37
Phase / Responsible Agency	<2023	2023	2024	2025	2026	2027	>2027	All Years
PRELIMINARY ENGINEERING / M Fund SN-STP, MANDATORY	ANAGED B	FDOI			I			I
Code: NON-URBAN <= 5K	61,067							61,067
CONSTRUCTION / MANAGED BY								,
Fund SN-STP, MANDATORY								
Code: NON-URBAN <= 5K		179,725						179,725
Item: 433651 4 Totals								240,792
Project Totals	18,657,732	179,725	47,520					18,884,977
Item Number: 433652 1	Project D	escription: S				40TH AVE	NUE AND	
item Number: 433032 1			SW 27	7TH AVENU	JE			
District: 05 County: MARIO	NC	Type of Wo	r k: ADD TU	RN LANE(S	S)	Pro	oject Len	gth: 1.309M
				Fiscal Y	ear			
Phase / Responsible Agency	<2023	2023	2024	2025	2026	2027	>2027	All Years
PRELIMINARY ENGINEERING / M	ANAGED B	FDOT						
Fund DDR-DISTRICT	4.45.400							4.45.40
Code: DEDICATED REVENUE	145,138							145,138
DIH-STATE IN-HOUSE PRODUCT SUPPORT	165,885							165,885
DS-STATE PRIMARY	103,863							103,000
HIGHWAYS & PTO	1,682,854							1,682,854
Phase: PRELIMINARY ENGINEERING Totals								1,993,877
	1,000,011	l			1			1,000,011
RIGHT OF WAY / MANAGED BY F	DOT							
Fund DIH-STATE IN-HOUSE								
Code: PRODUCT SUPPORT	70,000							100,000
SL-STP, AREAS <= 200K	3,082,846			-				4,452,500
Phase: RIGHT OF WAY Totals		-						4,552,500
Item: 433652 1 Totals								6,546,377
Project Totals	5,146,723	1,152,500	247,154					6,546,377
I. N. I. 100000 1					4.0.00	10.1		
Item Number: 433660 1	_	-	ect Descrip					
District: 05 County: MARION	Туре	of Work: TR	AFFIC OPS	MPROVE	MENI	Pro	oject Len	gth: 0.433Ml
				Fiscal Y	ear			
Phase / Responsible Agency	<2023	2023	2024	2025	2026	2027	>2027	All Years
PRELIMINARY ENGINEERING / M	ANAGED B	/ FDOT						
Fund DDR-DISTRICT Code: DEDICATED REVENUE	17,089			160,000				177,089
DIH-STATE IN-HOUSE				1.00,000				111,000
PRODUCT SUPPORT	147,761							147,761
DS-STATE PRIMARY HIGHWAYS & PTO	689,533							689,533
Phase: PRELIMINARY	009,000							009,033
ENGINEERING Totals	854,383			160,000				1,014,383
PIGHT OF WAY / MANAGED BY	DOT							
RIGHT OF WAY / MANAGED BY F	F DOT 472,364				<u> </u>			472,364

	DDR-DISTRICT	I	I	I	1		l	1 1	
	DEDICATED REVENUE							\bot	
	DIH-STATE IN-HOUSE PRODUCT SUPPORT	153,140)						153,14
	DS-STATE PRIMARY								
	HIGHWAYS & PTO	26,450							26,45
Pha	se: RIGHT OF WAY Totals	651,954	l .						651,95
ONST	RUCTION / MANAGED BY	FDOT							
Fund	DDR-DISTRICT								
	DEDICATED REVENUE DIH-STATE IN-HOUSE					3,066,244	23,080) 3,	,089,32
	PRODUCT SUPPORT					27,975	5		27,97
Phase	e: CONSTRUCTION Totals					3,094,219		3	,117,29
	Item: 433660 1 Totals		,		160.000	3,094,219	· · ·		783,63
	Project Totals					3,094,219	· · · · · · · · · · · · · · · · · · ·		,783,63
tem Nu	umber: 433661 1	Project [Description:	US 441 F	FROM SR 40 T	O SR 40A (SW BROAL	DWAY)	
District	:: 05 County: MARION	-	-		PS IMPROVE		•	ect Length:	0.384N
lhaca /	/ Posnonsible Agency	<2023	2023	2024	Fiscal Yo	ear 2026	2027	>2027 AII Y	Voors
	[/] Responsible Agency //INARY ENGINEERING / M			2024	2023	<u>_</u>	2021	>2021 AII	ı c ai S
Fund	DDR-DISTRICT DEDICATED REVENUE								224.25
Code:	DIH-STATE IN-HOUSE	234,257						+	234,25
	PRODUCT SUPPORT	77,976	5						77,97
	DS-STATE PRIMARY HIGHWAYS & PTO	633,083	3						633,08
	Phase: PRELIMINARY ENGINEERING Totals		S						945,31
RIGHT	OF WAY / MANAGED BY F	DOT							
	DDR-DISTRICT								
Code:	DEDICATED REVENUE DIH-STATE IN-HOUSE	212,102	2						212,10
	PRODUCT SUPPORT	73,434							73,43
	DS-STATE PRIMARY HIGHWAYS & PTO	270,000							270,00
Pha	se: RIGHT OF WAY Totals	555,536	3						555,53
All R	DAD & UTILITIES / MANAG	ED BY EDO	т						
Fund		12001100							
Code:	LF-LOCAL FUNDS	173,355	j						173,35
	RUCTION / MANAGED BY	FDOT							
	ACSL-ADVANCE CONSTRUCTION (SL)	1,907,410						1,	, 907 ,41
	DDR-DISTRICT DEDICATED REVENUE	1,347,990	17,767					1.	,365,75
	DIH-STATE IN-HOUSE PRODUCT SUPPORT	34,361							34,36
	LF-LOCAL FUNDS	178,636							178,63
	SL-STP, AREAS <= 200K	334,745							334,74
	SN-STP, MANDATORY NON-URBAN <= 5K	921,101							921,10
									,742,01
									,416,21
	Project Totals		<u> </u>						,416,21
			· ·						
		N Ty	-		iption: CR 42 / FT TURN LANE			ect Length:	0.3071
					Fiscal Yo	ear			
Phase	e: CONSTRUCTION Totals Item: 433661 1 Totals Project Totals umber: 434844 1	4,724,243 6,398,450 6,398,450	17,767 17,767 17,767 Projec	ct Descri	T TURN LANE	E(S)		4, 6, 6,	,74 ,41 ,41

			2023	2024		2026	2027	>2027	All Years
PRELIN	IINARY ENGINEERING / N	IANAGED BY	MARION C	OUNTY EN	GINEERING	DEPT			
Fund	HSP-SAFETY (HIWAY								
	SAFETY PROGRAM)	25,012							25,01
RIGHT	OF WAY / MANAGED BY F	DOT	•	•	•		'	•	•
Fund									
Code:	LF-LOCAL FUNDS	21,000							21,00
CONST	RUCTION / MANAGED BY	MARION CO	DUNTY ENG	INEERING	DEPT		•	•	•
	ACSS-ADVANCE								
Fund	CONSTRUCTION								
Code:	(SS,HSP)		350,000						350,00
	Item: 434844 1 Totals	46,012	350,000)					396,01
				•	•		,	,	•
Item Nu	mber: 434844 2		Proie	ct Descript	ion: CR 42 /	AT SF 182	ND		
District		N T	ype of Worl	-				Project I	ength: 0.00
District	. oo oounty: WARTO		ype or more	K. ADD LLI	1 TORRIVEA	1 L(O)		i Toject L	ongui. 0.00
					Fig. a.l V				
. ,		2000	2000	0004	Fiscal Y		2007	0007	A 11 37
	Responsible Agency	<2023	2023	2024	2025	2026	2027	>2027	All Years
	RUCTION / MANAGED BY	FDOT							
	ACSS-ADVANCE								
	CONSTRUCTION								
Code:	(SS,HSP)		67,980	+					67,98
	Item: 434844 2 Totals		67,980	+					67,98
	Project Totals	46,012	417,980						463,99
14 a ma N 1	ımber: 435209 1	Project	Description	1: I-75(SR 9	3) AT NW 49	TH ST FI	ROM END	OF NW	*SIS
iteili Nu	iiiibei: 433209 1		49	TH ST TO I	END OF NW	35TH ST	-		313
District	: 05 County: MARIC	N I	ype of Worl	k: INTERCE	IANGE (NEV	V)	Pr	oiect Len	gth: 0.001N
								- ,	J
					,				
	,				Fiscal V	nar.			
Dhaas /	•				Fiscal Y		2027	2007	All Voore
	Responsible Agency	<2023	2023	2024	Fiscal Yo	ear 2026	2027	>2027	All Years
PD&E	Responsible Agency / MANAGED BY FDOT				1		2027	>2027	All Years
P D & E Fund	Responsible Agency / MANAGED BY FDOT DDR-DISTRICT	<2023	2023		1		2027	>2027	
P D & E Fund Code:	Responsible Agency / MANAGED BY FDOT DDR-DISTRICT DEDICATED REVENUE		2023		1		2027	>2027	
P D & E Fund Code:	Responsible Agency / MANAGED BY FDOT DDR-DISTRICT DEDICATED REVENUE DIH-STATE IN-HOUSE	<2023 2 ,636,410	2023		1		2027	>2027	2,636,41
P D & E Fund Code:	Responsible Agency / MANAGED BY FDOT DDR-DISTRICT DEDICATED REVENUE DIH-STATE IN-HOUSE PRODUCT SUPPORT	<2023	2023		1		2027	>2027	2,636,41
P D & E Fund Code:	Responsible Agency / MANAGED BY FDOT DDR-DISTRICT DEDICATED REVENUE DIH-STATE IN-HOUSE PRODUCT SUPPORT DS-STATE PRIMARY	<2023 2,636,410 169,997	2023		1		2027	>2027	2,636,41 169,99
P D & E Fund Code:	Responsible Agency / MANAGED BY FDOT DDR-DISTRICT DEDICATED REVENUE DIH-STATE IN-HOUSE PRODUCT SUPPORT	<2023 2,636,410 169,997 575,493	2023		1		2027	>2027	2,636,41 169,99
P D & E Fund Code:	Responsible Agency / MANAGED BY FDOT DDR-DISTRICT DEDICATED REVENUE DIH-STATE IN-HOUSE PRODUCT SUPPORT DS-STATE PRIMARY	<2023 2,636,410 169,997 575,493	2023		1		2027	>2027	2,636,41 169,99 575,49
P D & E Fund Code:	Responsible Agency / MANAGED BY FDOT DDR-DISTRICT DEDICATED REVENUE DIH-STATE IN-HOUSE PRODUCT SUPPORT DS-STATE PRIMARY HIGHWAYS & PTO	<2023 2,636,410 169,997 575,493	2023		1		2027	>2027	2,636,41 169,99 575,49
P D & E Fund Code:	Responsible Agency / MANAGED BY FDOT DDR-DISTRICT DEDICATED REVENUE DIH-STATE IN-HOUSE PRODUCT SUPPORT DS-STATE PRIMARY HIGHWAYS & PTO Phase: P D & E Totals	<2023 2,636,410 169,997 575,493 3,381,900	2023		1		2027	>2027	2,636,41 169,99 575,49
P D & E Fund Code:	Responsible Agency / MANAGED BY FDOT DDR-DISTRICT DEDICATED REVENUE DIH-STATE IN-HOUSE PRODUCT SUPPORT DS-STATE PRIMARY HIGHWAYS & PTO Phase: P D & E Totals	<2023 2,636,410 169,997 575,493 3,381,900	2023		1		2027	>2027	2,636,41 169,99 575,49
P D & E Fund Code:	Responsible Agency / MANAGED BY FDOT DDR-DISTRICT DEDICATED REVENUE DIH-STATE IN-HOUSE PRODUCT SUPPORT DS-STATE PRIMARY HIGHWAYS & PTO Phase: P D & E Totals IINARY ENGINEERING / N DDR-DISTRICT	2,636,410 169,997 575,493 3,381,900	2023 / FDOT		1		2027	>2027	2,636,41 169,99 575,49 3,381,90
P D & E Fund Code: PRELIM Fund Code:	Responsible Agency / MANAGED BY FDOT DDR-DISTRICT DEDICATED REVENUE DIH-STATE IN-HOUSE PRODUCT SUPPORT DS-STATE PRIMARY HIGHWAYS & PTO Phase: P D & E Totals IINARY ENGINEERING / N DDR-DISTRICT DEDICATED REVENUE	<2023 2,636,410 169,997 575,493 3,381,900	2023 / FDOT		1		2027	>2027	2,636,41 169,99 575,49 3,381,90
P D & E Fund Code: PRELIN Fund Code:	Responsible Agency / MANAGED BY FDOT DDR-DISTRICT DEDICATED REVENUE DIH-STATE IN-HOUSE PRODUCT SUPPORT DS-STATE PRIMARY HIGHWAYS & PTO Phase: P D & E Totals IINARY ENGINEERING / N DDR-DISTRICT DEDICATED REVENUE DIH-STATE IN-HOUSE	2,636,410 169,997 575,493 3,381,900 IANAGED BY	2023 / FDOT		1		2027	>2027	2,636,41 169,99 575,49 3,381,90 4,268,34
P D & E Fund Code: PRELIM Fund Code:	Responsible Agency / MANAGED BY FDOT DDR-DISTRICT DEDICATED REVENUE DIH-STATE IN-HOUSE PRODUCT SUPPORT DS-STATE PRIMARY HIGHWAYS & PTO Phase: P D & E Totals IINARY ENGINEERING / N DDR-DISTRICT DEDICATED REVENUE DIH-STATE IN-HOUSE PRODUCT SUPPORT	2,636,410 169,997 575,493 3,381,900	2023 / FDOT		1		2027	>2027	2,636,41 169,99 575,49 3,381,90 4,268,34
P D & E Fund Code: PRELIN Fund Code:	Responsible Agency / MANAGED BY FDOT DDR-DISTRICT DEDICATED REVENUE DIH-STATE IN-HOUSE PRODUCT SUPPORT DS-STATE PRIMARY HIGHWAYS & PTO Phase: P D & E Totals IINARY ENGINEERING / N DDR-DISTRICT DEDICATED REVENUE DIH-STATE IN-HOUSE PRODUCT SUPPORT DS-STATE PRIMARY	2,636,410 169,997 575,493 3,381,900 IANAGED BY 4,268,345 231,828	2023 / FDOT		1		2027	>2027	2,636,41 169,99 575,49 3,381,90 4,268,34 231,82
P D & E Fund Code: PRELIN Fund Code:	Responsible Agency / MANAGED BY FDOT DDR-DISTRICT DEDICATED REVENUE DIH-STATE IN-HOUSE PRODUCT SUPPORT DS-STATE PRIMARY HIGHWAYS & PTO Phase: P D & E Totals IINARY ENGINEERING / N DDR-DISTRICT DEDICATED REVENUE DIH-STATE IN-HOUSE PRODUCT SUPPORT DS-STATE PRIMARY HIGHWAYS & PTO	2,636,410 169,997 575,493 3,381,900 IANAGED BY 4,268,345 231,828 5,303	2023 / FDOT		1		2027	>2027	2,636,41 169,99 575,49 3,381,90 4,268,34 231,82
P D & E Fund Code: PRELIM Fund Code:	Responsible Agency / MANAGED BY FDOT DDR-DISTRICT DEDICATED REVENUE DIH-STATE IN-HOUSE PRODUCT SUPPORT DS-STATE PRIMARY HIGHWAYS & PTO Phase: P D & E Totals IINARY ENGINEERING / N DDR-DISTRICT DEDICATED REVENUE DIH-STATE IN-HOUSE PRODUCT SUPPORT DS-STATE PRIMARY HIGHWAYS & PTO Phase: PRELIMINARY	2,636,410 169,997 575,493 3,381,900 A,268,345 231,828 5,303	2023		1		2027	>2027	2,636,41 169,99 575,49 3,381,90 4,268,34 231,82 5,30
P D & E Fund Code: PRELIM Fund Code:	Responsible Agency / MANAGED BY FDOT DDR-DISTRICT DEDICATED REVENUE DIH-STATE IN-HOUSE PRODUCT SUPPORT DS-STATE PRIMARY HIGHWAYS & PTO Phase: P D & E Totals IINARY ENGINEERING / N DDR-DISTRICT DEDICATED REVENUE DIH-STATE IN-HOUSE PRODUCT SUPPORT DS-STATE PRIMARY HIGHWAYS & PTO	2,636,410 169,997 575,493 3,381,900 A,268,345 231,828 5,303	2023		1		2027	>2027	2,636,41 169,99 575,49 3,381,90 4,268,34 231,82 5,30
P D & E Fund Code: PRELIM Fund Code:	Responsible Agency / MANAGED BY FDOT DDR-DISTRICT DEDICATED REVENUE DIH-STATE IN-HOUSE PRODUCT SUPPORT DS-STATE PRIMARY HIGHWAYS & PTO Phase: P D & E Totals IINARY ENGINEERING / N DDR-DISTRICT DEDICATED REVENUE DIH-STATE IN-HOUSE PRODUCT SUPPORT DS-STATE PRIMARY HIGHWAYS & PTO Phase: PRELIMINARY ENGINEERING Totals	2,636,410 169,997 575,493 3,381,900 IANAGED BY 4,268,345 231,828 5,303 4,505,476	2023 / FDOT		1		2027	>2027	2,636,41 169,99 575,49 3,381,90 4,268,34 231,82 5,30
P D & E Fund Code: PRELIM Fund Code:	Responsible Agency / MANAGED BY FDOT DDR-DISTRICT DEDICATED REVENUE DIH-STATE IN-HOUSE PRODUCT SUPPORT DS-STATE PRIMARY HIGHWAYS & PTO Phase: P D & E Totals IINARY ENGINEERING / N DDR-DISTRICT DEDICATED REVENUE DIH-STATE IN-HOUSE PRODUCT SUPPORT DS-STATE PRIMARY HIGHWAYS & PTO Phase: PRELIMINARY	2,636,410 169,997 575,493 3,381,900 IANAGED BY 4,268,345 231,828 5,303 4,505,476	2023 / FDOT		1		2027	>2027	2,636,41 169,99 575,49 3,381,90 4,268,34 231,82 5,30
P D & E Fund Code: PRELIM Fund Code:	Responsible Agency / MANAGED BY FDOT DDR-DISTRICT DEDICATED REVENUE DIH-STATE IN-HOUSE PRODUCT SUPPORT DS-STATE PRIMARY HIGHWAYS & PTO Phase: P D & E Totals IINARY ENGINEERING / N DDR-DISTRICT DEDICATED REVENUE DIH-STATE IN-HOUSE PRODUCT SUPPORT DS-STATE PRIMARY HIGHWAYS & PTO Phase: PRELIMINARY ENGINEERING Totals	2,636,410 169,997 575,493 3,381,900 4,268,345 231,828 5,303 4,505,476	2023 / FDOT		1		2027	>2027	2,636,41 169,99 575,49 3,381,90 4,268,34 231,82 5,30 4,505,47
PRELIM Fund Code:	Responsible Agency / MANAGED BY FDOT DDR-DISTRICT DEDICATED REVENUE DIH-STATE IN-HOUSE PRODUCT SUPPORT DS-STATE PRIMARY HIGHWAYS & PTO Phase: P D & E Totals IINARY ENGINEERING / N DDR-DISTRICT DEDICATED REVENUE DIH-STATE IN-HOUSE PRODUCT SUPPORT DS-STATE PRIMARY HIGHWAYS & PTO Phase: PRELIMINARY ENGINEERING Totals OF WAY / MANAGED BY II LF-LOCAL FUNDS	2,636,410 169,997 575,493 3,381,900 A,268,345 231,828 5,303 4,505,476 FDOT 10,200,000	2023 / FDOT		1		2027	>2027	2,636,41 169,99 575,49 3,381,90 4,268,34 231,82 5,30 4,505,47
PRELIM Fund Code: PRELIM Fund Code: Fund Code: CONST	Responsible Agency / MANAGED BY FDOT DDR-DISTRICT DEDICATED REVENUE DIH-STATE IN-HOUSE PRODUCT SUPPORT DS-STATE PRIMARY HIGHWAYS & PTO Phase: P D & E Totals IINARY ENGINEERING / N DDR-DISTRICT DEDICATED REVENUE DIH-STATE IN-HOUSE PRODUCT SUPPORT DS-STATE PRIMARY HIGHWAYS & PTO Phase: PRELIMINARY ENGINEERING Totals OF WAY / MANAGED BY I LF-LOCAL FUNDS RUCTION / MANAGED BY	2,636,410 169,997 575,493 3,381,900 A,268,345 231,828 5,303 4,505,476 FDOT 10,200,000	2023 / FDOT		1		2027	>2027	2,636,41 169,99 575,49 3,381,90 4,268,34 231,82 5,30 4,505,47
P D & E Fund Code: PRELIM Fund Code: RIGHT Fund Code: CONST	Responsible Agency / MANAGED BY FDOT DDR-DISTRICT DEDICATED REVENUE DIH-STATE IN-HOUSE PRODUCT SUPPORT DS-STATE PRIMARY HIGHWAYS & PTO Phase: P D & E Totals IINARY ENGINEERING / N DDR-DISTRICT DEDICATED REVENUE DIH-STATE IN-HOUSE PRODUCT SUPPORT DS-STATE PRIMARY HIGHWAYS & PTO Phase: PRELIMINARY ENGINEERING Totals OF WAY / MANAGED BY IN-LOCAL FUNDS RUCTION / MANAGED BY CIGP-COUNTY	2,636,410 169,997 575,493 3,381,900 A,268,345 231,828 5,303 4,505,476 FDOT 10,200,000	2023 / FDOT		1		2027	>2027	2,636,41 169,99 575,49 3,381,90 4,268,34 231,82 5,30 4,505,47
P D & E Fund Code: PRELIM Fund Code: Fund Code: CONST	Responsible Agency / MANAGED BY FDOT DDR-DISTRICT DEDICATED REVENUE DIH-STATE IN-HOUSE PRODUCT SUPPORT DS-STATE PRIMARY HIGHWAYS & PTO Phase: P D & E Totals IINARY ENGINEERING / N DDR-DISTRICT DEDICATED REVENUE DIH-STATE IN-HOUSE PRODUCT SUPPORT DS-STATE PRIMARY HIGHWAYS & PTO Phase: PRELIMINARY ENGINEERING Totals OF WAY / MANAGED BY II LF-LOCAL FUNDS RUCTION / MANAGED BY CIGP-COUNTY INCENTIVE GRANT	2,636,410 169,997 575,493 3,381,900 A,268,345 231,828 5,303 4,505,476 FDOT 10,200,000	2023 / FDOT		2025	2026	2027	>2027	2,636,41 169,99 575,49 3,381,90 4,268,34 231,82 5,30 4,505,47
P D & E Fund Code: PRELIM Fund Code: Fund Code: Fund Code: Fund Fund Fund Fund Fund Fund Fund Fund	Responsible Agency / MANAGED BY FDOT DDR-DISTRICT DEDICATED REVENUE DIH-STATE IN-HOUSE PRODUCT SUPPORT DS-STATE PRIMARY HIGHWAYS & PTO Phase: P D & E Totals IINARY ENGINEERING / N DDR-DISTRICT DEDICATED REVENUE DIH-STATE IN-HOUSE PRODUCT SUPPORT DS-STATE PRIMARY HIGHWAYS & PTO Phase: PRELIMINARY ENGINEERING Totals OF WAY / MANAGED BY IN-LOCAL FUNDS RUCTION / MANAGED BY CIGP-COUNTY	2,636,410 169,997 575,493 3,381,900 A,268,345 231,828 5,303 4,505,476 FDOT 10,200,000	2023 / FDOT		1	2026	2027	>2027	2,636,41 169,99 575,49 3,381,90 4,268,34 231,82 5,30 4,505,47
PRELIM Fund Code: PRELIM Fund Code: CONST Fund Code:	Responsible Agency / MANAGED BY FDOT DDR-DISTRICT DEDICATED REVENUE DIH-STATE IN-HOUSE PRODUCT SUPPORT DS-STATE PRIMARY HIGHWAYS & PTO Phase: P D & E Totals IINARY ENGINEERING / N DDR-DISTRICT DEDICATED REVENUE DIH-STATE IN-HOUSE PRODUCT SUPPORT DS-STATE PRIMARY HIGHWAYS & PTO Phase: PRELIMINARY ENGINEERING Totals OF WAY / MANAGED BY II LF-LOCAL FUNDS RUCTION / MANAGED BY CIGP-COUNTY INCENTIVE GRANT	2,636,410 169,997 575,493 3,381,900 A,268,345 231,828 5,303 4,505,476 FDOT 10,200,000	2023 / FDOT		2025	2026	2027	>2027	2,636,41 169,99 575,49 3,381,90 4,268,34 231,82 5,30 4,505,47
P D & E Fund Code: PRELIM Fund Code: CONST Fund Code:	Responsible Agency / MANAGED BY FDOT DDR-DISTRICT DEDICATED REVENUE DIH-STATE IN-HOUSE PRODUCT SUPPORT DS-STATE PRIMARY HIGHWAYS & PTO Phase: P D & E Totals IINARY ENGINEERING / N DDR-DISTRICT DEDICATED REVENUE DIH-STATE IN-HOUSE PRODUCT SUPPORT DS-STATE PRIMARY HIGHWAYS & PTO Phase: PRELIMINARY ENGINEERING Totals OF WAY / MANAGED BY I LF-LOCAL FUNDS RUCTION / MANAGED BY CIGP-COUNTY INCENTIVE GRANT PROGRAM	2,636,410 169,997 575,493 3,381,900 A,268,345 231,828 5,303 4,505,476 FDOT 10,200,000	2023 / FDOT		2025	2026	2027	>2027	2,636,41 169,99 575,49 3,381,90 4,268,34 231,82 5,30 4,505,47
P D & E Fund Code: PRELIM Fund Code: CONST Fund Code:	Responsible Agency / MANAGED BY FDOT DDR-DISTRICT DEDICATED REVENUE DIH-STATE IN-HOUSE PRODUCT SUPPORT DS-STATE PRIMARY HIGHWAYS & PTO Phase: P D & E Totals IINARY ENGINEERING / N DDR-DISTRICT DEDICATED REVENUE DIH-STATE IN-HOUSE PRODUCT SUPPORT DS-STATE PRIMARY HIGHWAYS & PTO Phase: PRELIMINARY ENGINEERING Totals OF WAY / MANAGED BY INCENTIVE GRANT PROGRAM DDR-DISTRICT DEDICATED REVENUE	2,636,410 169,997 575,493 3,381,900 A,268,345 231,828 5,303 4,505,476 FDOT 10,200,000	2023 / FDOT		7,995,735	2026	2027	>2027	2,636,41 169,99 575,49 3,381,90 4,268,34 231,82 5,30 4,505,47 10,200,00
PRELIM Fund Code: PRELIM Fund Code: CONST Fund Code:	Responsible Agency / MANAGED BY FDOT DDR-DISTRICT DEDICATED REVENUE DIH-STATE IN-HOUSE PRODUCT SUPPORT DS-STATE PRIMARY HIGHWAYS & PTO Phase: P D & E Totals IINARY ENGINEERING / N DDR-DISTRICT DEDICATED REVENUE DIH-STATE IN-HOUSE PRODUCT SUPPORT DS-STATE PRIMARY HIGHWAYS & PTO Phase: PRELIMINARY ENGINEERING Totals OF WAY / MANAGED BY I LF-LOCAL FUNDS RUCTION / MANAGED BY I CIGP-COUNTY INCENTIVE GRANT PROGRAM DDR-DISTRICT DEDICATED REVENUE LF-LOCAL FUNDS	2,636,410 169,997 575,493 3,381,900 A,268,345 231,828 5,303 4,505,476 FDOT 10,200,000	2023 / FDOT		7,995,735 5,046,899 7,995,735	2026	2027	>2027	2,636,410 169,99 575,49 3,381,900 4,268,34 231,82 5,300 4,505,470 10,200,000 7,995,73 5,046,89 7,995,73
PRELIM Fund Code: PRELIM Fund Code: CONST Fund Code:	Responsible Agency / MANAGED BY FDOT DDR-DISTRICT DEDICATED REVENUE DIH-STATE IN-HOUSE PRODUCT SUPPORT DS-STATE PRIMARY HIGHWAYS & PTO Phase: P D & E Totals IINARY ENGINEERING / N DDR-DISTRICT DEDICATED REVENUE DIH-STATE IN-HOUSE PRODUCT SUPPORT DS-STATE PRIMARY HIGHWAYS & PTO Phase: PRELIMINARY ENGINEERING Totals OF WAY / MANAGED BY I LF-LOCAL FUNDS RUCTION / MANAGED BY I CIGP-COUNTY INCENTIVE GRANT PROGRAM DDR-DISTRICT DEDICATED REVENUE LF-LOCAL FUNDS SA-STP, ANY AREA	2,636,410 169,997 575,493 3,381,900 A,268,345 231,828 5,303 4,505,476 FDOT 10,200,000	2023 / FDOT		7,995,735 5,046,899 7,995,735 630	2026	2027	>2027	2,636,410 169,99 575,49 3,381,900 4,268,34 231,82 5,300 4,505,470 10,200,000 7,995,73 5,046,89 7,995,73 63
PRELIM Fund Code: PRELIM Fund Code: CONST Fund Code:	Responsible Agency / MANAGED BY FDOT DDR-DISTRICT DEDICATED REVENUE DIH-STATE IN-HOUSE PRODUCT SUPPORT DS-STATE PRIMARY HIGHWAYS & PTO Phase: P D & E Totals IINARY ENGINEERING / N DDR-DISTRICT DEDICATED REVENUE DIH-STATE IN-HOUSE PRODUCT SUPPORT DS-STATE PRIMARY HIGHWAYS & PTO Phase: PRELIMINARY ENGINEERING Totals OF WAY / MANAGED BY I LF-LOCAL FUNDS RUCTION / MANAGED BY I CIGP-COUNTY INCENTIVE GRANT PROGRAM DDR-DISTRICT DEDICATED REVENUE LF-LOCAL FUNDS	2,636,410 169,997 575,493 3,381,900 A,268,345 231,828 5,303 4,505,476 FDOT 10,200,000	2023 / FDOT		7,995,735 5,046,899 7,995,735	2026	2027	>2027	2,636,410 169,99 575,49 3,381,900 4,268,34 231,820 5,300 4,505,470 10,200,000 7,995,73 5,046,899 7,995,73 630 9,213,78 3,005,066

SN-STP, MANDATORY NON-URBAN <= 5K								
TRIP-TRANS REGIONAL INCENTIVE PROGM				5,703,448				5,703,448
TRWR-2015 SB2514A- TRAN REG INCT PRG				3,418,567				3,418,567
Phase: CONSTRUCTION Totals				42,379,864				42,379,864
Item: 435209 1 Totals				42,379,864				60,467,240
Project Totals				42,379,864				60,467,240
		·	ļ			l		
Item Number: 435484 2	Pro	ject Descript		JITT TRAIL FR TRAILHEAD	OM SR 200) TO PRI	JITT	
District: 05 County: MAR	RION	Type of \	Nork: Bll	KE PATH/TRA	IL		Project L	.ength: 0.000
Dhaga / Dagnanaible Aganay	<2023	2023	2024	Fiscal Ye	ear 2026	2027	- 202	All Years
Phase / Responsible Agency CONSTRUCTION / MANAGED BY					2020	2021	>2021	All fears
	WARION CO	JUNIT BUA	KD OF C	OUNITC		1		1
Fund Code: SL-STP, AREAS <= 200K					460,700)		460,700
SN-STP, MANDATORY NON-URBAN <= 5K					561,853	3		561,853
TALL-TRANSPORTATION ALTS- <200K					622,203	3		622,203
TALT-TRANSPORTATION ALTS- ANY AREA					513,244	ı l		513,244
Phase: CONSTRUCTION Totals					2,158,000			2,158,000
Item: 435484 2 Totals					2,158,000			2,158,000
					2,158,000	+	\neg	2,158,000
Project Totals Item Number: 436756 1 District: 05 County: MAR	Project	AVE	TO SILVE	OWN OCALA ER SPRINGS S KE PATH/TRA	TRAIL FRO	K		ength: 0.000
Item Number: 436756 1 District: 05 County: MAR	Project	AVE Type of N	TO SILVE Work: BII	ER SPRINGS S KE PATH/TRA	TRAIL FROSTATE PAR	rK	Project L	
Item Number: 436756 1 District: 05 County: MAR Phase / Responsible Agency	Project	Type of \	TO SILVE Work: BII	ER SPRINGS S KE PATH/TRA	TRAIL FRO STATE PAR	K	Project L	ength: 0.000
Item Number: 436756 1 District: 05 County: MAR Phase / Responsible Agency PRELIMINARY ENGINEERING / M Fund TALL-TRANSPORTATION	Project	Type of \	TO SILVE Work: BII	FISCAL YOUR SERVICE OF THE PATH/TRAIN TO SERVICE OF THE PATH/TRAIN TO SERVICE OF THE PATH	TRAIL FROSTATE PAR	rK	Project L	All Years
Item Number: 436756 1 District: 05 County: MAR Phase / Responsible Agency PRELIMINARY ENGINEERING / M Fund TALL-TRANSPORTATION Code: ALTS- < 200K	Project RION <2023 ANAGED BY	Type of \	TO SILVE Work: BII	Fiscal Ye 2025	TRAIL FRO	rK	Project L	7 All Years 253,001
Item Number: 436756 1 District: 05 County: MAR Phase / Responsible Agency PRELIMINARY ENGINEERING / M Fund TALL-TRANSPORTATION Code: ALTS- <200K Item: 436756 1 Totals	Project RION <2023 ANAGED BY	Type of \	TO SILVE Work: BII	Fiscal Ye 2025 253,001 253,001	TRAIL FRO	rK	Project L	7 All Years 253,001 253,001
Item Number: 436756 1 District: 05 County: MAR Phase / Responsible Agency PRELIMINARY ENGINEERING / M Fund TALL-TRANSPORTATION Code: ALTS- < 200K	Project RION <2023 ANAGED BY	Type of \	TO SILVE Work: BII	Fiscal Ye 2025	TRAIL FRO	rK	Project L	7 All Years 253,001
Item Number: 436756 1 District: 05 County: MAR Phase / Responsible Agency PRELIMINARY ENGINEERING / M Fund TALL-TRANSPORTATION Code: ALTS- <200K Item: 436756 1 Totals	Project RION <2023 ANAGED BY Project	Type of N 2023 Y CITY OF O	2024 CALA : SR 40/8	Fiscal Ye 2025 253,001 253,001	TRAIL FRO STATE PAR IL ear 2026	2027 FROM N	>2027	7 All Years 253,001 253,001
Item Number: 436756 1 District: 05 County: MAR Phase / Responsible Agency PRELIMINARY ENGINEERING / M Fund TALL-TRANSPORTATION Code: ALTS- <200K Item: 436756 1 Totals Project Totals Item Number: 437596 2	Project RION <2023 ANAGED BY Project	Type of N 2023 Y CITY OF O	2024 CALA : SR 40/8	Fiscal Ye 2025 253,001 253,001 253,001 SILVER SPRIN TO SW 7TH A SIDEWALK	TRAIL FRO	2027 FROM N	>2027	253,001 253,001 253,001
Item Number: 436756 1 District: 05 County: MAR Phase / Responsible Agency PRELIMINARY ENGINEERING / M Fund TALL-TRANSPORTATION Code: ALTS- <200K Item: 436756 1 Totals Project Totals Item Number: 437596 2 District: 05 County: MA	Project RION <2023 IANAGED BY Project	Type of N 2023 Y CITY OF O Description Type o	2024 CALA : SR 40/S AVE f Work: S	Fiscal Yes 253,001 253,001 253,001 SILVER SPRIN TO SW 7TH A SIDEWALK	TRAIL FRO	2027 FROM NV	>2027 >27TH oject Len	253,001 253,001 253,001 253,001
Item Number: 436756 1 District: 05 County: MAR Phase / Responsible Agency PRELIMINARY ENGINEERING / M Fund TALL-TRANSPORTATION Code: ALTS- <200K Item: 436756 1 Totals Project Totals Item Number: 437596 2 District: 05 County: MA Phase / Responsible Agency	Project <2023 IANAGED BY Project ARION <2023	AVE Type of \(\) 2023 Y CITY OF O Description Type o	2024 CALA : SR 40/8	Fiscal Yes SER SPRINGS SER SPR	TRAIL FRO	2027 FROM N	>2027 >27TH oject Len	253,001 253,001 253,001
Item Number: 436756 1 District: 05 County: MAR Phase / Responsible Agency PRELIMINARY ENGINEERING / M Fund TALL-TRANSPORTATION Code: ALTS- <200K Item: 436756 1 Totals Project Totals Item Number: 437596 2 District: 05 County: MA Phase / Responsible Agency PRELIMINARY ENGINEERING / M	Project <2023 IANAGED BY Project ARION <2023	AVE Type of \(\) 2023 Y CITY OF O Description Type o	2024 CALA : SR 40/S AVE f Work: S	Fiscal Yes 253,001 253,001 253,001 SILVER SPRIN TO SW 7TH A SIDEWALK	TRAIL FRO	2027 FROM NV	>2027 >27TH oject Len	253,001 253,001 253,001 253,001
Item Number: 436756 1 District: 05 County: MAR Phase / Responsible Agency PRELIMINARY ENGINEERING / M Fund TALL-TRANSPORTATION Code: ALTS- <200K Item: 436756 1 Totals Project Totals Item Number: 437596 2 District: 05 County: MA Phase / Responsible Agency PRELIMINARY ENGINEERING / M Fund DDR-DISTRICT Code: DEDICATED REVENUE	Project <2023 IANAGED BY Project ARION <2023	Type of N 2023 Y CITY OF O Description Type o	2024 CALA : SR 40/S AVE f Work: S	Fiscal Yes 253,001 253,001 253,001 SILVER SPRIN TO SW 7TH A SIDEWALK	TRAIL FRO	2027 FROM NV	>2027 >27TH oject Len	253,001 253,001 253,001 253,001
Item Number: 436756 1 District: 05 County: MAR Phase / Responsible Agency PRELIMINARY ENGINEERING / M Fund TALL-TRANSPORTATION Code: ALTS- <200K Item: 436756 1 Totals Project Totals Item Number: 437596 2 District: 05 County: MA Phase / Responsible Agency PRELIMINARY ENGINEERING / M Fund DDR-DISTRICT Code: DEDICATED REVENUE DIH-STATE IN-HOUSE PRODUCT SUPPORT	Project <2023 ANAGED BY Project ARION <2023 ANAGED BY	AVE Type of \(\) 2023 Y CITY OF O Description Type o	2024 CALA : SR 40/S AVE f Work: S	Fiscal Yes 253,001 253,001 253,001 SILVER SPRIN TO SW 7TH A SIDEWALK	TRAIL FRO	2027 FROM NV	>2027 >27TH oject Len	253,001 253,001 253,001 253,001 253,001
Item Number: 436756 1 District: 05 County: MAR Phase / Responsible Agency PRELIMINARY ENGINEERING / M Fund TALL-TRANSPORTATION Code: ALTS- <200K Item: 436756 1 Totals Project Totals Item Number: 437596 2 District: 05 County: MA Phase / Responsible Agency PRELIMINARY ENGINEERING / M Fund DDR-DISTRICT Code: DEDICATED REVENUE DIH-STATE IN-HOUSE	Project RION <2023 ANAGED BY Project ARION <2023 ANAGED BY 406,973	AVE Type of \(\) 2023 Y CITY OF O Description Type o	2024 CALA : SR 40/S AVE f Work: S	Fiscal Yes 253,001 253,001 253,001 SILVER SPRIN TO SW 7TH A SIDEWALK	TRAIL FRO	2027 FROM NV	>2027 >27TH oject Len	253,001 253,001 253,001 253,001 253,001 253,001
Item Number: 436756 1 District: 05 County: MAR Phase / Responsible Agency PRELIMINARY ENGINEERING / M Fund TALL-TRANSPORTATION Code: ALTS- <200K Item: 436756 1 Totals Project Totals Item Number: 437596 2 District: 05 County: MA Phase / Responsible Agency PRELIMINARY ENGINEERING / M Fund DDR-DISTRICT Code: DEDICATED REVENUE DIH-STATE IN-HOUSE PRODUCT SUPPORT DS-STATE PRIMARY	Project RION <2023 ANAGED BY Project ARION <2023 ANAGED BY 406,973 25,267 1,789	AVE Type of \(\) 2023 Y CITY OF O Description Type o	2024 CALA : SR 40/S AVE f Work: S	Fiscal Yes 253,001 253,001 253,001 SILVER SPRIN TO SW 7TH A SIDEWALK	TRAIL FRO	2027 FROM NV	>2027 >27TH oject Len	253,001 253,001 253,001 253,001 253,001 253,001 406,973 25,267
Item Number: 436756 1 District: 05 County: MAR Phase / Responsible Agency PRELIMINARY ENGINEERING / M Fund TALL-TRANSPORTATION Code: ALTS- <200K Item: 436756 1 Totals Project Totals Item Number: 437596 2 District: 05 County: MA Phase / Responsible Agency PRELIMINARY ENGINEERING / M Fund DDR-DISTRICT Code: DEDICATED REVENUE DIH-STATE IN-HOUSE PRODUCT SUPPORT DS-STATE PRIMARY HIGHWAYS & PTO Phase: PRELIMINARY ENGINEERING Totals	Project RION <2023 ANAGED BY Project ARION <2023 ANAGED BY 406,973 25,267 1,789 434,029	AVE Type of \(\) 2023 Y CITY OF O Description Type o	2024 CALA : SR 40/S AVE f Work: S	Fiscal Yes 253,001 253,001 253,001 SILVER SPRIN TO SW 7TH A SIDEWALK	TRAIL FRO	2027 FROM NV	>2027 >27TH oject Len	253,001 253,001 253,001 253,001 253,001 253,001 406,973 25,267 1,789
Item Number: 436756 1 District: 05 County: MAR Phase / Responsible Agency PRELIMINARY ENGINEERING / M Fund TALL-TRANSPORTATION Code: ALTS- <200K Item: 436756 1 Totals Project Totals Project Totals Item Number: 437596 2 District: 05 County: MA Phase / Responsible Agency PRELIMINARY ENGINEERING / M Fund DDR-DISTRICT Code: DEDICATED REVENUE DIH-STATE IN-HOUSE PRODUCT SUPPORT DS-STATE PRIMARY HIGHWAYS & PTO Phase: PRELIMINARY ENGINEERING Totals CONSTRUCTION / MANAGED BY	Project RION <2023 ANAGED BY Project ARION <2023 ANAGED BY 406,973 25,267 1,789 434,029	AVE Type of \(\) 2023 Y CITY OF O Description Type o	2024 CALA : SR 40/S AVE f Work: S	Fiscal Yes 253,001 253,001 253,001 SILVER SPRIN TO SW 7TH A SIDEWALK	TRAIL FRO	2027 FROM NV	>2027 >27TH oject Len	253,001 253,001 253,001 253,001 253,001 253,001 406,973 25,267 1,789
Item Number: 436756 1 District: 05 County: MAR Phase / Responsible Agency PRELIMINARY ENGINEERING / M Fund TALL-TRANSPORTATION Code: ALTS- <200K Item: 436756 1 Totals Project Totals Item Number: 437596 2 District: 05 County: MA Phase / Responsible Agency PRELIMINARY ENGINEERING / M Fund DDR-DISTRICT Code: DEDICATED REVENUE DIH-STATE IN-HOUSE PRODUCT SUPPORT DS-STATE PRIMARY HIGHWAYS & PTO Phase: PRELIMINARY ENGINEERING Totals	Project RION <2023 ANAGED BY Project ARION <2023 ANAGED BY 406,973 25,267 1,789 434,029	AVE Type of \(\) 2023 Y CITY OF O Description Type o	2024 CALA : SR 40/S AVE f Work: S	Fiscal Yes 253,001 253,001 253,001 SILVER SPRIN TO SW 7TH A SIDEWALK	TRAIL FRO	2027 FROM NV	>2027 >27TH oject Len	253,001 253,001 253,001 253,001 253,001 253,001 406,973 25,267 1,789
Item Number: 436756 1 District: 05 County: MAR Phase / Responsible Agency PRELIMINARY ENGINEERING / M Fund TALL-TRANSPORTATION Code: ALTS- <200K Item: 436756 1 Totals Project Totals Project Totals Item Number: 437596 2 District: 05 County: MA Phase / Responsible Agency PRELIMINARY ENGINEERING / M Fund DDR-DISTRICT Code: DEDICATED REVENUE DIH-STATE IN-HOUSE PRODUCT SUPPORT DS-STATE PRIMARY HIGHWAYS & PTO Phase: PRELIMINARY ENGINEERING Totals CONSTRUCTION / MANAGED BY Fund DIH-STATE IN-HOUSE	Project RION <2023 ANAGED BY Project ARION <2023 ANAGED BY 406,973 25,267 1,789 434,029	Type of N 2023 Y CITY OF O Description Type o	2024 CALA : SR 40/S AVE f Work: S	Fiscal Yes 253,001 253,001 253,001 SILVER SPRIN TO SW 7TH A SIDEWALK	TRAIL FRO	2027 FROM NV	>2027 >27TH oject Len	253,001 253,001 253,001 253,001 253,001 253,001 253,001 406,973 25,267 1,789 434,029
Item Number: 436756 1 District: 05 County: MAR Phase / Responsible Agency PRELIMINARY ENGINEERING / M Fund TALL-TRANSPORTATION Code: ALTS- <200K Item: 436756 1 Totals Project Totals Project Totals Item Number: 437596 2 District: 05 County: MA Phase / Responsible Agency PRELIMINARY ENGINEERING / M Fund DDR-DISTRICT Code: DEDICATED REVENUE DIH-STATE IN-HOUSE PRODUCT SUPPORT DS-STATE PRIMARY HIGHWAYS & PTO Phase: PRELIMINARY ENGINEERING Totals CONSTRUCTION / MANAGED BY Fund DIH-STATE IN-HOUSE Code: PRODUCT SUPPORT	Project RION <2023 ANAGED BY Project ARION <2023 ANAGED BY 406,973 25,267 1,789 434,029 FDOT	AVE Type of N 2023 Y CITY OF O Description Type o	2024 CALA : SR 40/S AVE f Work: S	Fiscal Yes 253,001 253,001 253,001 SILVER SPRIN TO SW 7TH A SIDEWALK	TRAIL FRO	2027 FROM NV	>2027 >27TH oject Len	253,001 253,001 253,001 253,001 253,001 253,001 253,001 406,973 25,267 1,789 434,029

Phase: CONSTRUCTION Totals	1,343,30						909,279	434,029	Project Totals	
District: 05 County: MARION Type of Work: LANDSCAPING Project Length: 05	*SI	3	EST AREA				oject Descri	Pr	mber : 437826 1	Item Nu
Phase Responsible Agency 2023 2024 2025 2026 2027 > 2027 All Y	h: 0.542l	ject Lenç	Pro				Type of W	ION	05 County: MAR	District
Phase / Responsible Agency									-	
CONSTRUCTION / MANAGED BY FDOT	II Vaars	>2027	2027			24	2023	~2023	Responsible Agency	Phase /
Code: PRODUCT SUPPORT 10,860						- •	.020			
HIGHWAYS & PTO	10,80				10,860					
Phase: CONSTRUCTION Totals	400,42				400.424					
Project Totals	411,28	1								
Item Number: 438562 1	411,28				411,284				Item: 437826 1 Totals	
District: 05 County: MARION Type of Work: REST AREA Project Length: 05 Type of Work: REST AREA Project Length: 05 Type of Work: REST AREA Project Length: 06 Type of Work: REST AREA Project Length: 07 Type of Work: REST AREA Project Length: 08 Type of Work: REST AREA Project Length: 09 Type of Work: REST AREA Type	411,28				411,284				Project Totals	
Phase Responsible Agency 2023 2023 2024 2025 2026 2027 >2027 All Y	*SIS h: 0.547				OSOF	F SR 48	. 1	•		
PRELIMINARY ENGINEERING / MANAGED BY FDOT				ear						
Fund DDR-DISTRICT Code: DEDICATED REVENUE 660,000 60	II Years	>2027	2027	2026	25	24				
DEDICATED REVENUE 660,000					1	1	FDOT	ANAGED BY		
PRODUCT SUPPORT 56,082	660,00							660,000	DEDICATED REVENUE	Code:
STATE 100% 2,637,424 2,637,424 2,637,424 2,637,424 2,637,424 2,637,424 2,637,424 2,637,424 2,637,424 2,635,502 2,636,502 2,456,502 2,4	56,08							56,082	PRODUCT SUPPORT	
HIGHWAYS & PTO	2,637,42							2,637,424	STATE 100%	
ENGINEERING Totals 3,364,206 3,3 CONSTRUCTION / MANAGED BY FDOT Fund DDR-DISTRICT Code: DEDICATED REVENUE 2,456,502 2,4 DIH-STATE IN-HOUSE PRODUCT SUPPORT 51,350 2,7 DRA-REST AREAS - STATE 100% 27,434,141 27,434 Phase: CONSTRUCTION Totals 29,941,993 29,5 Item: 438562 1 Totals 3,364,206 29,941,993 29,5 Item Number: 439234 1 Project Description: SR 200 FROM I-75 TO US 301 District: 05 County: MARION Type of Work: RESURFACING Project Length: 3 Phase / Responsible Agency <2023 2023 2024 2025 2026 2027 >2027 All Y-PRELIMINARY ENGINEERING / MANAGED BY FDOT Fund DDR-DISTRICT Code: DEDICATED REVENUE 772,311 7 DIH-STATE IN-HOUSE PRODUCT SUPPORT 41,065 DS-STATE PRIMARY HIGHWAYS & PTO 13,036 Phase: PRELIMINARY	10,70							10,700	HIGHWAYS & PTO	
Fund DDR-DISTRICT	3,364,20							3,364,206		
Fund DDR-DISTRICT								FDOT	RUCTION / MANAGED BY	CONST
DIH-STATE IN-HOUSE										
PRODUCT SUPPORT 51,350	2,456,50						2,456,502			Code:
STATE 100% 27,434,141 27,434,141 27,434,141 29,941,993 29,941,993 29,941,993 33,33,33,33,33,33,33,33,33,33,33,33,33,	51,3						51,350		PRODUCT SUPPORT	
Phase: CONSTRUCTION Totals 29,941,993 29,941,993 33,3 Item: 438562 1 Totals 3,364,206 29,941,993 33,3 Project Totals 3,364,206 29,941,993 33,3 Item Number: 439234 1	27,434,14						27 /3/ 1/1			
Item: 438562 1 Totals	29,941,9	+ +							L.	
Project Totals 3,364,206 29,941,993 33,364,206 29,941,993 33,364,206 29,941,993 33,364,206 29,941,993 33,364,206 29,941,993 33,364,206 29,941,993 33,364,206 20,207 20	33,306,1 <u>9</u>	+ +						3,364,206		1 1140
Project Length: 3 Project Length: 3 Project Length: 3	33,306,19								Project Totals	
District: 05 County: MARION Type of Work: RESURFACING Project Length: 3			•		,	•	•	,		
Fiscal Year				M I-75 TC		•	-			
Phase Responsible Agency <2023 2023 2024 2025 2026 2027 >2027 All You PRELIMINARY ENGINEERING MANAGED BY FDOT	h: 3.321	ject Leng	Pro			k: RESU	Type of W	ION	05 County: MAR	District
PRELIMINARY ENGINEERING / MANAGED BY FDOT Fund DDR-DISTRICT Code: DEDICATED REVENUE 772,311 DIH-STATE IN-HOUSE PRODUCT SUPPORT 41,065 DS-STATE PRIMARY HIGHWAYS & PTO 13,036 Phase: PRELIMINARY		000=	005=			0.4	2000	2000		D
Fund DDR-DISTRICT Code: DEDICATED REVENUE 772,311 7 DIH-STATE IN-HOUSE PRODUCT SUPPORT 41,065 41,065 41,065 DS-STATE PRIMARY HIGHWAYS & PTO 13,036 41,065 41,065 Phase: PRELIMINARY 41,065<	II Years	>2027	2027	2026	25	24				
Code: DEDICATED REVENUE 772,311 7 DIH-STATE IN-HOUSE PRODUCT SUPPORT 41,065 9 DS-STATE PRIMARY HIGHWAYS & PTO 13,036 9 Phase: PRELIMINARY 10,036		$\overline{}$					FDO1	ANAGED BY		
PRODUCT SUPPORT 41,065 DS-STATE PRIMARY HIGHWAYS & PTO Phase: PRELIMINARY 13,036	772,3	+						772,311	DEDICATED REVENUE	Code:
HIGHWAYS & PTO 13,036 Phase: PRELIMINARY	41,00							41,065	PRODUCT SUPPORT	
	13,0	_						13,036	HIGHWAYS & PTO	
ENGINEERING ISLAND SEV, 712	826,4							826,412	ENGINEERING Totals	
CONSTRUCTION / MANAGED BY FDOT								FDOT	DIICTION / MANAGED BY	CONST

Fund DDR-DISTRICT		l	l					
Code: DEDICATED REVENUE								
DIH-STATE IN-HOUSE PRODUCT SUPPORT		10,270						10,270
DS-STATE PRIMARY	+	10,270						10,270
HIGHWAYS & PTO		2,292,309						2,292,309
SA-STP, ANY AREA		3,712,443						3,712,443
SL-STP, AREAS <= 200K		891,182						891,182
Phase: CONSTRUCTION Total	s	13,344,987						13,344,987
Item: 439234 1 Total								14,171,399
Project Total								14,171,399
				-			,	
Item Number: 439238 2	Project [Description:		0/US441/ FRO W 10TH STRI		2ND PLAC	E TO SR	
District: 05 County: MARIO	T NC	ype of Work	: BIKE LA	NE/SIDEWAL	_K	Pr	oject Len	gth: 7.230MI
				Fiscal Y	ear			
Phase / Responsible Agency	<2023	2023	2024	2025	2026	2027	>2027	All Years
PRELIMINARY ENGINEERING / I	MANAGED BY	FDOT		•	,	•		
Fund DDR-DISTRICT								
Code: DEDICATED REVENUE	1,675,000							1,675,000
DIH-STATE IN-HOUSE	10.000							40.000
PRODUCT SUPPORT	10,000							10,000
DS-STATE PRIMARY HIGHWAYS & PTO	12,850							12,850
Phase: PRELIMINAR	<u> </u>							12,030
ENGINEERING Total	1							1,697,850
			ı		J.			
CONSTRUCTION / MANAGED B	/ FDOT							
Fund DDR-DISTRICT				1				
Fund DDR-DISTRICT Code: DEDICATED REVENUE				2,975,178				
Code: DEDICATED REVENUE Item: 439238 2 Total	' ' ' 			2,975,178				4,673,028
Code: DEDICATED REVENUE Item: 439238 2 Total Project Total	1,697,850		on: SP 46	2,975,178 2,975,178		27/201) TO 9	SD 35	4,673,028
Code: DEDICATED REVENUE Item: 439238 2 Total	s 1,697,850 Proje	ct Description		2,975,178 2,975,178 4 FROM SR 5 SURFACING	500 (US 2	,		4,673,028 4,673,028
Item: 439238 2 Total Project Total Item Number: 441141 1 District: 05 County: MA	1,697,850 Projec	ct Descriptic	Vork: RES	2,975,178 2,975,178 4 FROM SR 5 SURFACING Fiscal Yo	600 (US 2	Pr	oject Len	4,673,028 4,673,028 gth: 5.878MI
Item: 439238 2 Total Project Total Item Number: 441141 1 District: 05 County: MA Phase / Responsible Agency	Projet RION 2023	ct Description Type of V		2,975,178 2,975,178 4 FROM SR 5 SURFACING Fiscal Yo	500 (US 2	,	oject Len	4,673,028 4,673,028
Code: DEDICATED REVENUE Item: 439238 2 Total Project Total Item Number: 441141 1 District: 05 County: MA Phase / Responsible Agency PRELIMINARY ENGINEERING / I	Projet RION 2023	ct Description Type of V	Vork: RES	2,975,178 2,975,178 4 FROM SR 5 SURFACING Fiscal Yo	600 (US 2	Pr	oject Len	4,673,028 4,673,028 gth: 5.878MI
Code: DEDICATED REVENUE Item: 439238 2 Total Project Total Item Number: 441141 1 District: 05 County: MA Phase / Responsible Agency PRELIMINARY ENGINEERING / I Fund DDR-DISTRICT Code: DEDICATED REVENUE	Projet RION 2023	ct Description Type of V 2023	Vork: RES	2,975,178 2,975,178 4 FROM SR 5 SURFACING Fiscal Yo	600 (US 2	Pr	oject Len	4,673,028 4,673,028 gth: 5.878MI
Code: DEDICATED REVENUE Item: 439238 2 Total Project Total Item Number: 441141 1 District: 05 County: MA Phase / Responsible Agency PRELIMINARY ENGINEERING / I Fund DDR-DISTRICT Code: DEDICATED REVENUE DIH-STATE IN-HOUSE PRODUCT SUPPORT	Projection	ct Description Type of V 2023	Vork: RES	2,975,178 2,975,178 4 FROM SR 5 SURFACING Fiscal Yo	600 (US 2	Pr	oject Len	4,673,028 4,673,028 gth: 5.878MI All Years 2,746,808
Item: 439238 2 Total Project Total Item Number: 441141 1 District: 05 County: MA Phase / Responsible Agency PRELIMINARY ENGINEERING / I Fund DDR-DISTRICT Code: DEDICATED REVENUE DIH-STATE IN-HOUSE PRODUCT SUPPORT DS-STATE PRIMARY	Projection	ct Description Type of V 2023	Vork: RES	2,975,178 2,975,178 4 FROM SR 5 SURFACING Fiscal Yo	600 (US 2	Pr	oject Len	4,673,028 4,673,028 gth: 5.878MI All Years 2,746,808 80,026
Code: DEDICATED REVENUE Item: 439238 2 Total Project Total Item Number: 441141 1 District: 05 County: MA Phase / Responsible Agency PRELIMINARY ENGINEERING / I Fund DDR-DISTRICT Code: DEDICATED REVENUE DIH-STATE IN-HOUSE PRODUCT SUPPORT	Projection	ct Description Type of V 2023	Vork: RES	2,975,178 2,975,178 4 FROM SR 5 SURFACING Fiscal Yo	600 (US 2	Pr	oject Len	4,673,028 4,673,028 gth: 5.878MI All Years 2,746,808 80,026
Code: DEDICATED REVENUE Item: 439238 2 Total Project Total Item Number: 441141 1 District: 05 County: MA Phase / Responsible Agency PRELIMINARY ENGINEERING / I Fund DDR-DISTRICT Code: DEDICATED REVENUE DIH-STATE IN-HOUSE PRODUCT SUPPORT DS-STATE PRIMARY HIGHWAYS & PTO	Projection	ct Description Type of V 2023	Vork: RES	2,975,178 2,975,178 4 FROM SR 5 SURFACING Fiscal Yo	600 (US 2	Pr	oject Len	4,673,028 4,673,028 gth: 5.878MI All Years 2,746,808 80,026
Item: 439238 2 Total Project Total Item Number: 441141 1 District: 05 County: MA Phase / Responsible Agency PRELIMINARY ENGINEERING / I Fund DDR-DISTRICT Code: DEDICATED REVENUE DIH-STATE IN-HOUSE PRODUCT SUPPORT DS-STATE PRIMARY HIGHWAYS & PTO Phase: PRELIMINARY	Projection	ct Description Type of V 2023	Vork: RES	2,975,178 2,975,178 4 FROM SR 5 SURFACING Fiscal Yo	600 (US 2	Pr	oject Len	4,673,028 4,673,028 gth: 5.878MI All Years 2,746,808 80,026
Item: 439238 2 Total Project Total Item Number: 441141 1 District: 05 County: MA Phase / Responsible Agency PRELIMINARY ENGINEERING / I Fund DDR-DISTRICT Code: DEDICATED REVENUE DIH-STATE IN-HOUSE PRODUCT SUPPORT DS-STATE PRIMARY HIGHWAYS & PTO Phase: PRELIMINAR' ENGINEERING Total RAILROAD & UTILITIES / MANAGE	Projection 1,697,850 Projection 2023 MANAGED BY 2,746,808 80,026 23,317 (s 2,850,151	ct Description Type of V 2023 FDOT	Vork: RES	2,975,178 2,975,178 4 FROM SR 5 SURFACING Fiscal Yo	600 (US 2	Pr	oject Len	4,673,028 4,673,028 gth: 5.878Ml All Years 2,746,808 80,026
Item: 439238 2 Total Project Total Item Number: 441141 1 District: 05 County: MA Phase / Responsible Agency PRELIMINARY ENGINEERING / I Fund DDR-DISTRICT Code: DEDICATED REVENUE DIH-STATE IN-HOUSE PRODUCT SUPPORT DS-STATE PRIMARY HIGHWAYS & PTO Phase: PRELIMINAR' ENGINEERING Total RAILROAD & UTILITIES / MANAF	Projection 1,697,850 Projection 2,746,808 80,026 23,317 2,850,151 GED BY FDO	ct Description Type of V 2023 FDOT	Vork: RES	2,975,178 2,975,178 4 FROM SR 5 SURFACING Fiscal Yo	600 (US 2	Pr	oject Len	4,673,028 4,673,028 gth: 5.878MI All Years 2,746,808 80,026 23,317 2,850,151
Item: 439238 2 Total Project Total Item Number: 441141 1 District: 05 County: MA Phase / Responsible Agency PRELIMINARY ENGINEERING / I Fund DDR-DISTRICT Code: DEDICATED REVENUE DIH-STATE IN-HOUSE PRODUCT SUPPORT DS-STATE PRIMARY HIGHWAYS & PTO Phase: PRELIMINAR' ENGINEERING Total RAILROAD & UTILITIES / MANAFUND Code: HIGHWAYS & PTO	Projection	ct Description Type of V 2023 FDOT	Vork: RES	2,975,178 2,975,178 4 FROM SR 5 SURFACING Fiscal Yo	600 (US 2	Pr	oject Len	4,673,028 4,673,028 gth: 5.878MI All Years 2,746,808 80,026 23,317 2,850,151
Code: DEDICATED REVENUE Item: 439238 2 Total Project Total Item Number: 441141 1 District: 05 County: MA Phase / Responsible Agency PRELIMINARY ENGINEERING / I Fund DDR-DISTRICT Code: DEDICATED REVENUE DIH-STATE IN-HOUSE PRODUCT SUPPORT DS-STATE PRIMARY HIGHWAYS & PTO Phase: PRELIMINAR' ENGINEERING Total RAILROAD & UTILITIES / MANAFUND CODE: HIGHWAYS & PTO CONSTRUCTION / MANAGED BY	Projection	ct Description Type of V 2023 FDOT	Vork: RES	2,975,178 2,975,178 4 FROM SR 5 SURFACING Fiscal Yo	600 (US 2	Pr	oject Len	4,673,028 4,673,028 gth: 5.878MI All Years 2,746,808 80,026 23,317 2,850,151
Item: 439238 2 Total Project Total Item Number: 441141 1 District: 05 County: MA Phase / Responsible Agency PRELIMINARY ENGINEERING / I Fund DDR-DISTRICT Code: DEDICATED REVENUE DIH-STATE IN-HOUSE PRODUCT SUPPORT DS-STATE PRIMARY HIGHWAYS & PTO Phase: PRELIMINAR' ENGINEERING Total RAILROAD & UTILITIES / MANAFUND Code: HIGHWAYS & PTO	Projection	ct Description Type of V 2023 FDOT	2024	2,975,178 2,975,178 4 FROM SR 5 SURFACING Fiscal Yo	600 (US 2	Pr	oject Len	4,673,028 4,673,028 4,673,028 gth: 5.878MI All Years 2,746,808 80,026 23,317 2,850,151
Code: DEDICATED REVENUE Item: 439238 2 Total Project Total Item Number: 441141 1 District: 05 County: MA Phase / Responsible Agency PRELIMINARY ENGINEERING / I Fund DDR-DISTRICT Code: DEDICATED REVENUE DIH-STATE IN-HOUSE PRODUCT SUPPORT DS-STATE PRIMARY HIGHWAYS & PTO Phase: PRELIMINAR' ENGINEERING Total RAILROAD & UTILITIES / MANAFUND RAILROAD & UTILITIES / MANAFUND CODSTRUCTION / MANAGED B' Fund DDR-DISTRICT Code: DEDICATED REVENUE DS-STATE PRIMARY	Projection	ct Description Type of V 2023 FDOT	2024	2,975,178 2,975,178 4 FROM SR 5 SURFACING Fiscal Yo	600 (US 2	Pr	oject Len	4,673,028 4,673,028 4,673,028 gth: 5.878Ml All Years 2,746,808 80,026 23,317 2,850,151 30,000
Code: DEDICATED REVENUE Item: 439238 2 Total Project Total Item Number: 441141 1 District: 05 County: MA Phase / Responsible Agency PRELIMINARY ENGINEERING / I Fund DDR-DISTRICT Code: DEDICATED REVENUE DIH-STATE IN-HOUSE PRODUCT SUPPORT DS-STATE PRIMARY HIGHWAYS & PTO Phase: PRELIMINAR' ENGINEERING Total RAILROAD & UTILITIES / MANA' Fund DS-STATE PRIMARY Code: HIGHWAYS & PTO CONSTRUCTION / MANAGED B' Fund DDR-DISTRICT Code: DEDICATED REVENUE DS-STATE PRIMARY HIGHWAYS & PTO	Projection	Ct Description Type of V 2023 7 FDOT 7,623,175 4,480,227	2024	2,975,178 2,975,178 4 FROM SR 5 SURFACING Fiscal Yo	600 (US 2	Pr	oject Len	4,673,028 4,673,028 4,673,028 gth: 5.878MI All Years 2,746,808 80,026 23,317 2,850,151 30,000 7,623,175
Code: DEDICATED REVENUE Item: 439238 2 Total Project Total Item Number: 441141 1 District: 05 County: MA Phase / Responsible Agency PRELIMINARY ENGINEERING / I Fund DDR-DISTRICT Code: DEDICATED REVENUE DIH-STATE IN-HOUSE PRODUCT SUPPORT DS-STATE PRIMARY HIGHWAYS & PTO Phase: PRELIMINAR' ENGINEERING Total RAILROAD & UTILITIES / MANA' Fund DS-STATE PRIMARY Code: HIGHWAYS & PTO CONSTRUCTION / MANAGED B' Fund DDR-DISTRICT Code: DEDICATED REVENUE DS-STATE PRIMARY HIGHWAYS & PTO SA-STP, ANY AREA	Projection	7,623,175 4,480,227	2024	2,975,178 2,975,178 4 FROM SR 5 SURFACING Fiscal Yo	600 (US 2	Pr	oject Len	4,673,028 4,673,028 4,673,028 gth: 5.878MI All Years 2,746,808 80,026 23,317 2,850,151 30,000 7,623,175 4,480,227 7,235,763
Item: 439238 2 Total Project Total Item Number: 441141 1 District: 05 County: MA Phase / Responsible Agency PRELIMINARY ENGINEERING / I Fund DDR-DISTRICT Code: DEDICATED REVENUE DIH-STATE IN-HOUSE PRODUCT SUPPORT DS-STATE PRIMARY HIGHWAYS & PTO Phase: PRELIMINAR' ENGINEERING Total RAILROAD & UTILITIES / MANA Fund DS-STATE PRIMARY Code: HIGHWAYS & PTO CONSTRUCTION / MANAGED B' Fund DDR-DISTRICT Code: DEDICATED REVENUE DS-STATE PRIMARY HIGHWAYS & PTO SA-STP, ANY AREA SL-STP, AREAS <= 200K	Projection RION RION 2023 MANAGED BY 2,746,808 80,026 23,317 5 2,850,151 GED BY FDO 30,000 7 FDOT	7,623,175 4,480,227 7,235,763 2,305,807	2024	2,975,178 2,975,178 4 FROM SR 5 SURFACING Fiscal Yo	600 (US 2	Pr	oject Len	4,673,028 4,673,028 4,673,028 4,673,028 gth: 5.878MI All Years 2,746,808 80,026 23,317 2,850,151 30,000 7,623,175 4,480,227 7,235,763 2,305,807
Item: 439238 2 Total Project Total Item Number: 441141 1 District: 05 County: MA Phase / Responsible Agency PRELIMINARY ENGINEERING / I Fund DDR-DISTRICT Code: DEDICATED REVENUE DIH-STATE IN-HOUSE PRODUCT SUPPORT DS-STATE PRIMARY HIGHWAYS & PTO Phase: PRELIMINAR' ENGINEERING Total RAILROAD & UTILITIES / MANA' Fund DS-STATE PRIMARY Code: HIGHWAYS & PTO CONSTRUCTION / MANAGED B' Fund DDR-DISTRICT Code: DEDICATED REVENUE DS-STATE PRIMARY HIGHWAYS & PTO SA-STATE PRIMARY HIGHWAYS & PTO SA-STP, ANY AREA SL-STP, AREAS <= 200K Phase: CONSTRUCTION Total	Projection	7,623,175 4,480,227 7,235,763 2,305,807 21,644,972	2024	2,975,178 2,975,178 4 FROM SR 5 SURFACING Fiscal Yo	600 (US 2	Pr	oject Len	4,673,028 4,673,028 4,673,028 4,673,028 gth: 5.878MI All Years 2,746,808 80,026 23,317 2,850,151 30,000 7,623,175 4,480,227 7,235,763 2,305,807 21,644,972
Item: 439238 2 Total Project Total Item Number: 441141 1 District: 05 County: MA Phase / Responsible Agency PRELIMINARY ENGINEERING / I Fund DDR-DISTRICT Code: DEDICATED REVENUE DIH-STATE IN-HOUSE PRODUCT SUPPORT DS-STATE PRIMARY HIGHWAYS & PTO Phase: PRELIMINAR' ENGINEERING Total RAILROAD & UTILITIES / MANA' ENGINEERING TOTAL RAILROAD & UTILITIES / MANA' Fund DS-STATE PRIMARY Code: HIGHWAYS & PTO CONSTRUCTION / MANAGED B' Fund DDR-DISTRICT Code: DEDICATED REVENUE DS-STATE PRIMARY HIGHWAYS & PTO SA-STP, ANY AREA SL-STP, AREAS <= 200K Phase: CONSTRUCTION Total Item: 441141 1 Total	Projection	7,623,175 4,480,227 7,235,763 2,305,807 21,644,972 21,644,972	2024	2,975,178 2,975,178 4 FROM SR 5 SURFACING Fiscal Yo	600 (US 2	Pr	oject Len	4,673,028 4,673,028 4,673,028 4,673,028 gth: 5.878MI All Years 2,746,808 80,026 23,317 2,850,151 30,000 7,623,175 4,480,227 7,235,763 2,305,807 21,644,972 24,525,123
Item: 439238 2 Total Project Total Item Number: 441141 1 District: 05 County: MA Phase / Responsible Agency PRELIMINARY ENGINEERING / I Fund DDR-DISTRICT Code: DEDICATED REVENUE DIH-STATE IN-HOUSE PRODUCT SUPPORT DS-STATE PRIMARY HIGHWAYS & PTO Phase: PRELIMINAR' ENGINEERING Total RAILROAD & UTILITIES / MANA' Fund DS-STATE PRIMARY Code: HIGHWAYS & PTO CONSTRUCTION / MANAGED B' Fund DDR-DISTRICT Code: DEDICATED REVENUE DS-STATE PRIMARY HIGHWAYS & PTO SA-STATE PRIMARY HIGHWAYS & PTO SA-STP, ANY AREA SL-STP, AREAS <= 200K Phase: CONSTRUCTION Total	Projection	7,623,175 4,480,227 7,235,763 2,305,807 21,644,972	2024	2,975,178 2,975,178 4 FROM SR 5 SURFACING Fiscal Yo	600 (US 2	Pr	oject Len	2,975,178 4,673,028 4,673,028 4,673,028 gth: 5.878MI All Years 2,746,808 80,026 23,317 2,850,151 30,000 7,623,175 4,480,227 7,235,763 2,305,807 21,644,972 24,525,123 24,525,123

District: 05 County: MA		THE ALACHUA COUNTY LINE RION Type of Work: RESURFACING					Project Length: 2.362M	
					Fiscal	Year		
Phase A	/ Responsible Agency	<2023	2023	2024	2025	2026	2027	>2027 All Years
	MINARY ENGINEERING / N	IANAGED B	/ FDOT					
	ACSA-ADVANCE	204.050						
Code	CONSTRUCTION (SA) DIH-STATE IN-HOUSE	934,950						934,950
	PRODUCT SUPPORT	20,000						20,000
	Phase: PRELIMINARY							
	ENGINEERING Totals	954,950						954,950
CONST	RUCTION / MANAGED BY	FDOT						
	DDR-DISTRICT							
	DEDICATED REVENUE			4,719,129)			4,719,129
	DIH-STATE IN-HOUSE PRODUCT SUPPORT			10,560				10 560
	e: CONSTRUCTION Totals			4,729,689				10,560 4,729,689
1 1143	Item: 445212 1 Totals			4,729,689				5,684,639
	Project Totals			4,729,689				5,684,639
					•	*	,	· ·
Item N	umber: 445217 1	Project	Description		ROM EASTO SR-40	T OF SR-2	5/200 (US-4	^(41/301) *SIS
District	t: 05 County: MAF	NON	Type of V	ı Vork: RESL		2	Dr	oject Length: 8.404M
District	c. 05 County. MAI	(IOIV	Type of V	VOIK. NESC	IN ACINC	,		oject Length. 0.404W
					Fiscal	Year		
	/ Responsible Agency	<2023	2023	2024	2025	2026	2027	>2027 All Years
	MINARY ENGINEERING / N	IANAGED B	/ FDOT	ı				
	DDR-DISTRICT	000,000						600,000
	DEDICATED REVENUE DIH-STATE IN-HOUSE	662,000						662,000
	PRODUCT SUPPORT	21,308						21,308
	DS-STATE PRIMARY	,						,,,,,,,,,,,,,,,,,,,,,,,,,,,,,,,,,,,,,,,
	HIGHWAYS & PTO	194,971						194,971
	Phase: PRELIMINARY ENGINEERING Totals							878,279
	LINGINEERING TOTALS	010,219						010,213
	OAD & UTILITIES / MANAG	SED BY FDO	Т					
	DDR-DISTRICT							
	DEDICATED REVENUE	298,000						298,000
CONSI	TRUCTION / MANAGED BY ACNR-AC NAT HWY	FDOI	I					
Fund	IPERFORM							
	RESURFACING		8,852,307					8,852,307
	DDR-DISTRICT							
	DEDICATED REVENUE		1,412,976					1,412,976
	DIH-STATE IN-HOUSE PRODUCT SUPPORT		10,270					10,270
	DS-STATE PRIMARY		10,270					10,270
	HIGHWAYS & PTO	9,029	402,640					411,669
			1,197,737					1,197,737
	SL-STP, AREAS <= 200K	_	11,875,930					11,884,959
Phas	e: CONSTRUCTION Totals	-				1		40 004 000
Phas	e: CONSTRUCTION Totals Item: 445217 1 Totals	1,185,308	11,875,930					13,061,238
Phas	e: CONSTRUCTION Totals	1,185,308						13,061,238
	e: CONSTRUCTION Totals Item: 445217 1 Totals Project Totals	1,185,308 1,185,308	11,875,930 11,875,930		FROM AV	ENUE LTC	THE ALAC	13,061,238
	e: CONSTRUCTION Totals Item: 445217 1 Totals	1,185,308 1,185,308	11,875,930	on: SR 25 I	FROM AVI		THE ALAC	13,061,238
	e: CONSTRUCTION Totals Item: 445217 1 Totals Project Totals umber: 445218 1	1,185,308 1,185,308 Proje	11,875,930 11,875,930 ect Descripti	on: SR 25 I	UNTY LIN	E		13,061,238
Item N	e: CONSTRUCTION Totals Item: 445217 1 Totals Project Totals umber: 445218 1	1,185,308 1,185,308 Proje	11,875,930 11,875,930 ect Descripti	on: SR 25 I	UNTY LIN	E }		13,061,238 CHUA

PRELIM	//INARY ENGINEERING / M	ANAGED BY	Y FDOT						
	DDR-DISTRICT		0.47.000						0.47.000
	DEDICATED REVENUE DIH-STATE IN-HOUSE		917,369)					917,369
	PRODUCT SUPPORT		10,000)					10,000
	Phase: PRELIMINARY ENGINEERING Totals		927,369						927,369
			1 021,000	1	I	ļ			021,000
	RUCTION / MANAGED BY	FDOT	T		ı	ı			1
Code:	DDR-DISTRICT DEDICATED REVENUE				6,156,852				6,156,852
	DIH-STATE IN-HOUSE PRODUCT SUPPORT				10,860				10,860
Phase	e: CONSTRUCTION Totals				6,167,712				6,167,712
	Item: 445218 1 Totals		927,369		6,167,712				7,095,081
Itam Nı	umber: 448635 1	Project	Description	• SR-25 FR		I OF CR-	254 TO 41/	ENLIE I	
District		-	-	Nork: RESU		TOT OIL			gth: 3.173MI
					Fiscal Y	ear			
		<2023	2023	2024	2025	2026	2027	>2027	All Years
	MINARY ENGINEERING / M	ANAGED BY	Y FDOT		1	1			T
Code:	DDR-DISTRICT DEDICATED REVENUE		1,032,000)					1,032,000
	DIH-STATE IN-HOUSE PRODUCT SUPPORT		10,000)					10,000
	Phase: PRELIMINARY ENGINEERING Totals		1,042,000						1,042,000
	RUCTION / MANAGED BY ACNR-AC NAT HWY	FDOI		Ι		I			1
Fund	PERFORM RESURFACING				5,923,545				5,923,545
	DDR-DISTRICT DEDICATED REVENUE				596,431				596,431
	DIH-STATE IN-HOUSE PRODUCT SUPPORT				10,000				10,000
Phase	e: CONSTRUCTION Totals				6,529,976				6,529,976
	Item: 448635 1 Totals		1,042,000)	6,529,976				7,571,976
	Project Totals		1,969,369		12,697,688				14,667,057
District		ION		14 Vork: RESU	44 PL RD JRFACING Fiscal Y	ear	Pr	oject Len	gth: 2.207MI
	Responsible Agency	<2023	2023	2024	2025	2026	2027	>2027	All Years
	MINARY ENGINEERING / M DDR-DISTRICT	ANAGED BY	רטטו						
Code:	DEDICATED REVENUE DIH-STATE IN-HOUSE	748,364							748,364
	PRODUCT SUPPORT	10,000							10,000
	Phase: PRELIMINARY ENGINEERING Totals	758,364							758,364
	RUCTION / MANAGED BY	FDOT							
	DDR-DISTRICT DEDICATED REVENUE			3,043,937					3,043,937
	DIH-STATE IN-HOUSE PRODUCT SUPPORT			10,560					10,560
	·			2 0E4 407				T I	3,054,497
Phase	e: CONSTRUCTION Totals			3,054,497					0,00 1, 101
Phase	e: CONSTRUCTION Totals Item: 445302 1 Totals Project Totals	758,364		3,054,497 3,054,497					3,812,861 3,812,861

Item N	umber: 445688 1	Proje	ct Description	on: US 2	7 / US 441 /	ABSHIVER	R BLVD. @ 0	CR 42
Distric	t: 05 County: MARI	ON	Type of Wo	ork: TRA	FFIC SIGNA	LS	Pr	oject Length: 0.065M
					Fiscal	Year		
	/ Responsible Agency		2023	2024	2025	2026	2027	>2027 All Years
PRELI	MINARY ENGINEERING / M	IANAGED BY	FDOT					
Eund	ACID-ADV CONSTRUCTION							
	SAFETY (HSID)	150,000						150,000
	ACSS-ADVANCE							
	CONSTRUCTION	40.000						40.000
	(SS,HSP) DS-STATE PRIMARY	10,000						10,000
	HIGHWAYS & PTO	1,305						1,305
	HSP-SAFETY (HIWAY							
	SAFETY PROGRAM)	5,059						5,059
	SA-STP, ANY AREA Phase: PRELIMINARY	74,788						74,788
	ENGINEERING Totals	1						241,152
					'	<u>'</u>	'	
CONST	RUCTION / MANAGED BY	FDOT						
F	ACSS-ADVANCE CONSTRUCTION							
	(SS,HSP)		1,094,294					1,094,294
	DIH-STATE IN-HOUSE		,, -					,,,,,,
	PRODUCT SUPPORT		5,135	5				5,135
	DS-STATE PRIMARY HIGHWAYS & PTO	761						761
Phas	e: CONSTRUCTION Totals	_	1,099,429					1,100,190
			-,,					1 -,,
	Item: 445688 1 Totals	241,913	1,099,429					1,341,342
	Project Totals umber: 445701 1	241,913 Project D	1,099,429 escription:	SE ABSI	E AGNEW F	RD		1,341,342 TO N OF
Item N	Project Totals umber: 445701 1	241,913 Project D	1,099,429 escription:	SE ABSI	E AGNEW F FFIC SIGNA	RD LS		1,341,342
Distric	Project Totals umber: 445701 1 t: 05 County: MARI	Project D	1,099,429 lescription: Type of Wo	SE ABSH S ork: TRA	E AGNEW F FFIC SIGNA Fiscal	RD LS Year	Pr	1,341,342 TO N OF oject Length: 0.180Ml
Distric	Project Totals umber: 445701 1 t: 05 County: MARI	241,913 Project D ON <2023	1,099,429 rescription: Type of Wo	SE ABSI	E AGNEW F FFIC SIGNA	RD LS		1,341,342 TO N OF
Distric Phase	Project Totals umber: 445701 1 t: 05 County: MARI / Responsible Agency MINARY ENGINEERING / M ACID-ADV	241,913 Project D ON <2023	1,099,429 rescription: Type of Wo	SE ABSH S ork: TRA	E AGNEW F FFIC SIGNA Fiscal	RD LS Year	Pr	1,341,342 TO N OF oject Length: 0.180Ml
Phase PRELIF	Project Totals umber: 445701 1 t: 05 County: MARI / Responsible Agency MINARY ENGINEERING / M	241,913 Project D ON <2023	1,099,429 rescription: Type of Wo	SE ABSH S ork: TRA	E AGNEW F FFIC SIGNA Fiscal	RD LS Year	Pr	1,341,342 TO N OF oject Length: 0.180Ml
Phase PRELIF	Project Totals umber: 445701 1 t: 05 County: MARI / Responsible Agency MINARY ENGINEERING / M ACID-ADV ICONSTRUCTION SAFETY (HSID) DIH-STATE IN-HOUSE	Project D ON <2023 ANAGED BY	1,099,429 rescription: Type of Wo	SE ABSH S ork: TRA	E AGNEW F FFIC SIGNA Fiscal	RD LS Year	Pr	1,341,342 TO N OF oject Length: 0.180Ml >2027 All Years
Phase PRELIF	Project Totals umber: 445701 1 t: 05 County: MARI / Responsible Agency MINARY ENGINEERING / M ACID-ADV ICONSTRUCTION SAFETY (HSID) DIH-STATE IN-HOUSE PRODUCT SUPPORT DS-STATE PRIMARY	241,913 Project D ON <2023 ANAGED BY 353,404	1,099,429 rescription: Type of Wo	SE ABSH S ork: TRA	E AGNEW F FFIC SIGNA Fiscal	RD LS Year	Pr	1,341,342 TO N OF oject Length: 0.180Ml >2027 All Years 353,404
Phase PRELIF	Project Totals umber: 445701 1 t: 05 County: MARI / Responsible Agency MINARY ENGINEERING / M ACID-ADV ICONSTRUCTION SAFETY (HSID) DIH-STATE IN-HOUSE PRODUCT SUPPORT DS-STATE PRIMARY HIGHWAYS & PTO	241,913 Project D ON <2023 ANAGED BY 353,404	1,099,429 rescription: Type of Wo	SE ABSH S ork: TRA	E AGNEW F FFIC SIGNA Fiscal	RD LS Year	Pr	1,341,342 TO N OF oject Length: 0.180Ml >2027 All Years 353,404
Phase PRELIF	Project Totals umber: 445701 1 t: 05 County: MARI / Responsible Agency MINARY ENGINEERING / M ACID-ADV ICONSTRUCTION SAFETY (HSID) DIH-STATE IN-HOUSE PRODUCT SUPPORT DS-STATE PRIMARY HIGHWAYS & PTO HSP-SAFETY (HIWAY	241,913 Project D ON <2023 ANAGED BY 353,404 980 3,300	1,099,429 rescription: Type of Wo	SE ABSH S ork: TRA	E AGNEW F FFIC SIGNA Fiscal	RD LS Year	Pr	1,341,342 TO N OF oject Length: 0.180Ml >2027 All Years 353,404 980 3,300
Phase PRELIF	Project Totals umber: 445701 1 t: 05 County: MARI / Responsible Agency MINARY ENGINEERING / M ACID-ADV ICONSTRUCTION SAFETY (HSID) DIH-STATE IN-HOUSE PRODUCT SUPPORT DS-STATE PRIMARY HIGHWAYS & PTO HSP-SAFETY (HIWAY SAFETY PROGRAM)	241,913 Project D ON <2023 ANAGED BY 353,404 980 3,300 67,175	1,099,429 rescription: Type of Wo	SE ABSH S ork: TRA	E AGNEW F FFIC SIGNA Fiscal	RD LS Year	Pr	1,341,342 TO N OF oject Length: 0.180Ml >2027 All Years 353,404
Phase PRELIF	Project Totals umber: 445701 1 t: 05 County: MARI / Responsible Agency MINARY ENGINEERING / M ACID-ADV ICONSTRUCTION SAFETY (HSID) DIH-STATE IN-HOUSE PRODUCT SUPPORT DS-STATE PRIMARY HIGHWAYS & PTO HSP-SAFETY (HIWAY	241,913 Project D ON <2023 ANAGED BY 353,404 980 3,300 67,175 46,367	1,099,429 rescription: Type of Wo	SE ABSH S ork: TRA	E AGNEW F FFIC SIGNA Fiscal	RD LS Year	Pr	1,341,342 TO N OF oject Length: 0.180Ml >2027 All Years 353,404 980 3,300 67,175
Phase PRELIF	Project Totals umber: 445701 1 t: 05 County: MARI / Responsible Agency MINARY ENGINEERING / M ACID-ADV ICONSTRUCTION :SAFETY (HSID) DIH-STATE IN-HOUSE PRODUCT SUPPORT DS-STATE PRIMARY HIGHWAYS & PTO HSP-SAFETY (HIWAY SAFETY PROGRAM) SA-STP, ANY AREA	241,913 Project D ON <2023 ANAGED BY 353,404 980 3,300 67,175 46,367	1,099,429 rescription: Type of Wo	SE ABSH S ork: TRA	E AGNEW F FFIC SIGNA Fiscal	RD LS Year	Pr	1,341,342 TO N OF oject Length: 0.180Ml >2027 All Years 353,404 980 3,300 67,175
Phase PRELIF Fund Code:	Project Totals umber: 445701 1 t: 05 County: MARI / Responsible Agency MINARY ENGINEERING / M ACID-ADV ICONSTRUCTION :SAFETY (HSID) DIH-STATE IN-HOUSE PRODUCT SUPPORT DS-STATE PRIMARY HIGHWAYS & PTO HSP-SAFETY (HIWAY SAFETY PROGRAM) SA-STP, ANY AREA Phase: PRELIMINARY	241,913 Project D ON <2023 ANAGED BY 353,404 980 3,300 67,175 46,367 471,226	1,099,429 rescription: Type of Wo	SE ABSH S ork: TRA	E AGNEW F FFIC SIGNA Fiscal	RD LS Year	Pr	1,341,342 TO N OF oject Length: 0.180Ml >2027 All Years 353,404 980 3,300 67,175 46,367
Phase PRELIF Fund Code:	Project Totals umber: 445701 1 t: 05	241,913 Project D ON <2023 ANAGED BY 353,404 980 3,300 67,175 46,367 471,226	1,099,429 rescription: Type of Wo	SE ABSH S ork: TRA	E AGNEW F FFIC SIGNA Fiscal	RD LS Year	Pr	1,341,342 TO N OF oject Length: 0.180Ml >2027 All Years 353,404 980 3,300 67,175 46,367
Phase PRELIF Fund Code:	Project Totals umber: 445701 1 t: 05	241,913 Project D ON <2023 ANAGED BY 353,404 980 3,300 67,175 46,367 471,226	1,099,429 Pescription: Type of Wo	SE ABSH S ork: TRA 2024	E AGNEW F FFIC SIGNA Fiscal	RD LS Year	Pr	1,341,342 TO N OF oject Length: 0.180Ml >2027 All Years 353,404 980 3,300 67,175 46,367 471,226
Phase PRELIF Fund Code:	Project Totals umber: 445701 1 t: 05	241,913 Project D ON <2023 ANAGED BY 353,404 980 3,300 67,175 46,367 471,226	1,099,429 rescription: Type of Wo	SE ABSH S ork: TRA 2024	E AGNEW F FFIC SIGNA Fiscal	RD LS Year	Pr	1,341,342 TO N OF oject Length: 0.180Ml >2027 All Years 353,404 980 3,300 67,175 46,367 471,226
Phase PRELIF Fund Code:	Project Totals umber: 445701 1 t: 05	241,913 Project D ON <2023 ANAGED BY 353,404 980 3,300 67,175 46,367 471,226	1,099,429 Pescription: Type of Wo	SE ABSH SOFK: TRA	E AGNEW F FFIC SIGNA Fiscal	RD LS Year	Pr	1,341,342 TO N OF oject Length: 0.180Ml >2027 All Years 353,404 980 3,300 67,175 46,367 471,226
Phase PRELIF Fund Code:	Project Totals umber: 445701 1 t: 05	241,913 Project D ON <2023 ANAGED BY 353,404 980 3,300 67,175 46,367 471,226	1,099,429 Pescription: Type of Wo 2023 FDOT 151,868 1,900,002	SE ABSH SOFK: TRA	E AGNEW F FFIC SIGNA Fiscal	RD LS Year	Pr	1,341,342 TO N OF oject Length: 0.180Ml >2027 All Years 353,404 980 3,300 67,175 46,367 471,226 151,868 1,900,002
Phase PRELIF Fund Code:	Project Totals umber: 445701 1 t: 05	241,913 Project D ON <2023 ANAGED BY 353,404 980 3,300 67,175 46,367 471,226	1,099,429 Pescription: Type of Wo 2023 FDOT	SE ABSH SOFK: TRA	E AGNEW F FFIC SIGNA Fiscal	RD LS Year	Pr	1,341,342 TO N OF oject Length: 0.180Ml >2027 All Years 353,404 980 3,300 67,175 46,367
Phase PRELIF Fund Code:	Project Totals umber: 445701 1 t: 05	241,913 Project D ON <2023 ANAGED BY 353,404 980 3,300 67,175 46,367 471,226	1,099,429 Pescription: Type of Wo 2023 FDOT 151,868 1,900,002	SE ABSH SOFK: TRA	E AGNEW F FFIC SIGNA Fiscal	RD LS Year	Pr	1,341,342 TO N OF oject Length: 0.180Ml >2027 All Years 353,404 980 3,300 67,175 46,367 471,226 151,868 1,900,002

Item: 445701 1 Totals							_	1
Project Totals	471,378	2,062,140						2,533,51
tem Number: 447603 1	Droinet	Description	• NIM/ 10TU/	NE 14TH C	T CD 402	TO NE 25T	TU 1/1/E	
	-	Description						
District: 05 County: MARI	ON	Type of Wo	ork: IRAFFI	C SIGNALS	5	Pro	oject Len	gth: 0.026N
				Fi1 V				
Dhara / Dannanaible A sanay	-2022	2022	2024	Fiscal Y		2027	. 2027	All Vacua
Phase / Responsible Agency PRELIMINARY ENGINEERING / M		2023	2024	2025	2026	2027	>2027	All Years
	ANAGED BY	FDOT	l	1	I			l
Fund ACSL-ADVANCE Code: CONSTRUCTION (SL)	517,150							517,15
DIH-STATE IN-HOUSE	317,130							317,13
PRODUCT SUPPORT	7,730							7,73
DS-STATE PRIMARY	,							, -
HIGHWAYS & PTO	250							25
Phase: PRELIMINARY								
ENGINEERING Totals	525,130							525,13
CONSTRUCTION / MANAGED BY	FDOT							
ACSS-ADVANCE								
Fund CONSTRUCTION Code: (SS,HSP)			65,228					65,228
LF-LOCAL FUNDS			174,240					
SL-STP, AREAS <= 200K			528,000			+		174,24 528.00
SN-STP, MANDATORY			320,000					320,000
NON-URBAN <= 5K			54,710					54,71
Phase: CONSTRUCTION Totals			822,178					822,17
Item: 447603 1 Totals			822,178					1,347,30
Project Totals			822,178					1,347,30
Item Number: 447861 1	Project I	Description:	I-75 WILDV BARN	VOOD WEIG	S			*SIS
Item Number: 447861 1	Project I	Description:	I-75 WILDV BARN	VOOD WEIG I UPGRADE TATION STA	S ATIC/WIM			*SIS
Item Number: 447861 1 District: 05 County: MARION	Project I	Description:	I-75 WILDV BARN WEIGH ST	VOOD WEIG I UPGRADE FATION STA	S ATIC/WIM ear	Pro	oject Len	*SIS gth: 1.136M
Item Number: 447861 1 District: 05 County: MARION Phase / Responsible Agency	Project I Type of \ <2023	Description:	I-75 WILDV BARN	VOOD WEIG I UPGRADE TATION STA	S ATIC/WIM		oject Len	*SIS
Item Number: 447861 1 District: 05 County: MARION Phase / Responsible Agency CONSTRUCTION / MANAGED BY	Project I Type of \ <2023	Description:	I-75 WILDV BARN WEIGH ST	VOOD WEIG I UPGRADE FATION STA	S ATIC/WIM ear	Pro	oject Len	*SIS gth: 1.136M
Item Number: 447861 1 District: 05 County: MARION Phase / Responsible Agency CONSTRUCTION / MANAGED BY Fund DWS-WEIGH STATIONS -	Project I Type of \ <2023	Description:	I-75 WILDV BARN WEIGH ST	VOOD WEIG I UPGRADE FATION STA	ear 2026	2027	oject Len	*SIS gth: 1.136M All Years
Item Number: 447861 1 District: 05 County: MARION Phase / Responsible Agency CONSTRUCTION / MANAGED BY Fund DWS-WEIGH STATIONS - Code: STATE 100%	Project I Type of \ <2023 FDOT	Description:	I-75 WILDV BARN WEIGH ST	VOOD WEIG I UPGRADE FATION STA	SATIC/WIM ear 2026 532,90	2027	oject Len	*SIS gth: 1.136M All Years 532,90
Item Number: 447861 1 District: 05 County: MARION Phase / Responsible Agency CONSTRUCTION / MANAGED BY Fund DWS-WEIGH STATIONS - Code: STATE 100% Item: 447861 1 Totals	Project I Type of \ <2023 FDOT	Description:	I-75 WILDV BARN WEIGH ST	VOOD WEIG I UPGRADE FATION STA	ear 2026 532,90	2027 2027	oject Len	*SIS gth: 1.136M All Years 532,90
Item Number: 447861 1 District: 05 County: MARION Phase / Responsible Agency CONSTRUCTION / MANAGED BY Fund DWS-WEIGH STATIONS - Code: STATE 100%	Project I Type of \ <2023 FDOT	Description:	I-75 WILDV BARN WEIGH ST	VOOD WEIG I UPGRADE FATION STA	SATIC/WIM ear 2026 532,90	2027 2027	oject Len	*SIS gth: 1.136M All Years 532,90
Item Number: 447861 1 District: 05 County: MARION Phase / Responsible Agency CONSTRUCTION / MANAGED BY Fund DWS-WEIGH STATIONS - Code: STATE 100% Item: 447861 1 Totals Project Totals	Project I Type of \ <2023 FDOT	Description: Work: MCCC 2023	I-75 WILDV BARN WEIGH ST 2024	VOOD WEIG I UPGRADE FATION STA Fiscal Y	ear 2026 532,90 532,90	2027 2027 202 202 202	>2027	*SIS gth: 1.136M AII Years 532,90: 532,90:
Item Number: 447861 1 District: 05 County: MARION Phase / Responsible Agency CONSTRUCTION / MANAGED BY Fund DWS-WEIGH STATIONS - Code: STATE 100% Item: 447861 1 Totals Project Totals	Project I Type of \ <2023 FDOT Project	Description: Work: MCCC 2023 Description	I-75 WILDW BARN WEIGH ST 2024	Fiscal You	ear 2026 532,90 532,90	2027 2027 22 22 22 ORTH OF	>2027	*SIS gth: 1.136M All Years 532,90 532,90 *SIS
Item Number: 447861 1 District: 05 County: MARION Phase / Responsible Agency CONSTRUCTION / MANAGED BY Fund DWS-WEIGH STATIONS - Code: STATE 100% Item: 447861 1 Totals	Project I Type of \ <2023 FDOT Project	Description: Work: MCCC 2023 Description	I-75 WILDV BARN WEIGH ST 2024	Fiscal You	ear 2026 532,90 532,90	2027 2027 22 22 22 ORTH OF	>2027	*SIS gth: 1.136M
Item Number: 447861 1 District: 05 County: MARION Phase / Responsible Agency CONSTRUCTION / MANAGED BY Fund DWS-WEIGH STATIONS - Code: STATE 100% Item: 447861 1 Totals Project Totals Item Number: 448376 1	Project I Type of \ <2023 FDOT Project	Description: Work: MCCC 2023 Description	I-75 WILDW BARN WEIGH ST 2024	Fiscal YOUNGER STATION	ES ATIC/WIM ear 2026 532,90 532,90 -200 TO N	2027 2027 22 22 22 ORTH OF	>2027	*SIS gth: 1.136M All Years 532,902 532,902 *SIS
Item Number: 447861 1 District: 05 County: MARION Phase / Responsible Agency CONSTRUCTION / MANAGED BY Fund DWS-WEIGH STATIONS - Code: STATE 100% Item: 447861 1 Totals Project Totals Item Number: 448376 1 District: 05 County: MAR	Project I Type of \(\) <2023 FDOT Project	Description: Work: MCCC 2023 Description Type of V	I-75 WILDV BARN) WEIGH ST 2024 2024 : I-75/SR-93 Vork: RESU	FISCAL YOUR SEARCH SEAR	ES ATIC/WIM ear 2026 532,90 532,90 -200 TO N	2027 2027 12 12 12 12 13 14 15 16 16 16 16 16 16 16	>2027 SR-500 oject Len	*SIS gth: 1.136M All Years 532,90: 532,90: *SIS gth: 4.469M
Item Number: 447861 1 District: 05 County: MARION Phase / Responsible Agency CONSTRUCTION / MANAGED BY Fund DWS-WEIGH STATIONS - Code: STATE 100% Item: 447861 1 Totals Project Totals Item Number: 448376 1 District: 05 County: MAR	Project I Type of \(\) <2023 FDOT Project EION	Description: Work: MCCC 2023 Description Type of V	I-75 WILDW BARN WEIGH ST 2024	FISCAL YOUR SEARCH SEAR	ES ATIC/WIM ear 2026 532,90 532,90 -200 TO N	2027 2027 22 22 22 ORTH OF	>2027 SR-500 oject Len	*SIS gth: 1.136M All Years 532,90 532,90 *SIS
Item Number: 447861 1 District: 05 County: MARION Phase / Responsible Agency CONSTRUCTION / MANAGED BY Fund DWS-WEIGH STATIONS - Code: STATE 100% Item: 447861 1 Totals Project Totals Item Number: 448376 1 District: 05 County: MAR	Project I Type of \(\) <2023 FDOT Project EION	Description: Work: MCCC 2023 Description Type of V	I-75 WILDV BARN) WEIGH ST 2024 2024 : I-75/SR-93 Vork: RESU	FISCAL YOUR SEARCH SEAR	ES ATIC/WIM ear 2026 532,90 532,90 -200 TO N	2027 2027 12 12 12 12 13 14 15 16 16 16 16 16 16 16	>2027 SR-500 oject Len	*SIS gth: 1.136M All Years 532,90 532,90 532,90 *SIS gth: 4.469M
Item Number: 447861 1 District: 05 County: MARION Phase / Responsible Agency CONSTRUCTION / MANAGED BY Fund DWS-WEIGH STATIONS - Code: STATE 100%	Project I Type of \(\) <2023 FDOT Project EION	Description: Work: MCCC 2023 Description Type of V	I-75 WILDW BARN D WEIGH ST	FISCAL YOUR SEARCH SEAR	ES ATIC/WIM ear 2026 532,90 532,90 -200 TO N	2027 2027 12 12 12 12 13 14 15 16 16 16 16 16 16 16	>2027 SR-500 oject Len	*SIS gth: 1.136M All Years 532,90 532,90 *SIS gth: 4.469M All Years
Item Number: 447861 1 District: 05 County: MARION Phase / Responsible Agency CONSTRUCTION / MANAGED BY Fund DWS-WEIGH STATIONS - Code: STATE 100%	Project I Type of \ <2023 FDOT Project CON <2023 ANAGED BY	Description: Work: MCCC 2023 Description Type of W 2023	I-75 WILDW BARN D WEIGH ST	FISCAL YOUR SEARCH SEAR	ES ATIC/WIM ear 2026 532,90 532,90 -200 TO N	2027 2027 12 12 12 12 13 14 15 16 16 16 16 16 16 16	>2027 SR-500 oject Len	*SIS gth: 1.136M All Years 532,90 532,90 \$532,90 *SIS gth: 4.469M All Years
Item Number: 447861 1 District: 05 County: MARION Phase / Responsible Agency CONSTRUCTION / MANAGED BY Fund DWS-WEIGH STATIONS - Code: STATE 100% Item: 447861 1 Totals Project Totals Project Totals Item Number: 448376 1 District: 05 County: MAR Phase / Responsible Agency PRELIMINARY ENGINEERING / M Fund ACNP-ADVANCE Code: CONSTRUCTION NHPP CONSTRUCTION / MANAGED BY Fund ACNP-ADVANCE	Project I Type of \ <2023 FDOT Project ION <2023 ANAGED BY	Description: Work: MCCC 2023 Description Type of W 2023	I-75 WILDW BARN D WEIGH ST	FISCAL YOUR SEARCH SEAR	ES ATIC/WIM ear 2026 532,90 532,90 -200 TO N	2027 2027 12 12 12 12 13 14 15 16 16 16 16 16 16 16	>2027 SR-500 oject Len	*SIS gth: 1.136M All Years 532,90 532,90 *SIS gth: 4.469M All Years
Item Number: 447861 1 District: 05 County: MARION Phase / Responsible Agency CONSTRUCTION / MANAGED BY Fund DWS-WEIGH STATIONS - Code: STATE 100% Item: 447861 1 Totals Project Totals Item Number: 448376 1 District: 05 County: MAR Phase / Responsible Agency PRELIMINARY ENGINEERING / M Fund ACNP-ADVANCE Code: CONSTRUCTION NHPP CONSTRUCTION / MANAGED BY Fund ACNP-ADVANCE Code: CONSTRUCTION NHPP	Project I Type of \ <2023 FDOT Project HON <2023 ANAGED BY	Description: Work: MCCC 2023 Description Type of V 2023 FDOT 1,439,000	I-75 WILDW BARN) WEIGH ST 2024 2024 2024 2024	FISCAL YOUR FISCAL	ES ATIC/WIM ear 2026 532,90 532,90 -200 TO N ear 2026	2027 2027 12 12 12 12 13 14 15 16 16 16 16 16 16 16	>2027 SR-500 oject Len	*SIS gth: 1.136M All Years 532,90 532,90 *SIS gth: 4.469M All Years 1,439,00
Item Number: 447861 1 District: 05 County: MARION Phase / Responsible Agency CONSTRUCTION / MANAGED BY Fund DWS-WEIGH STATIONS - Code: STATE 100% Item: 447861 1 Totals Project Totals Project Totals Item Number: 448376 1 District: 05 County: MAR Phase / Responsible Agency PRELIMINARY ENGINEERING / M Fund ACNP-ADVANCE Code: CONSTRUCTION NHPP CONSTRUCTION / MANAGED BY Fund ACNP-ADVANCE	Project I Type of \ <2023 FDOT Project HON <2023 ANAGED BY	Description: Work: MCCC 2023 Description Type of V 2023 / FDOT 1,439,000	I-75 WILDV BARN) WEIGH ST 2024 2024 2024 2024	Fiscal Y 2025	ES ATIC/WIM ear 2026 532,90 532,90 200 TO N	2027 2027 12 12 12 12 13 14 15 16 16 16 16 16 16 16	>2027 SR-500 oject Len	*SIS gth: 1.136M All Years 532,90 532,90 *SIS gth: 4.469M All Years 1,439,00 15,977,86 17,416,86
Item Number: 447861 1 District: 05 County: MARION Phase / Responsible Agency CONSTRUCTION / MANAGED BY Fund DWS-WEIGH STATIONS - Code: STATE 100% Item: 447861 1 Totals Project Totals Item Number: 448376 1 District: 05 County: MAR Phase / Responsible Agency PRELIMINARY ENGINEERING / M Fund ACNP-ADVANCE Code: CONSTRUCTION NHPP CONSTRUCTION / MANAGED BY Fund ACNP-ADVANCE Code: CONSTRUCTION NHPP	Project I Type of \ <2023 FDOT Project CION <2023 ANAGED BY	Description: Work: MCCC 2023 Description Type of V 2023 FDOT 1,439,000	I-75 WILDV BARN) WEIGH ST 2024 2024 2024 2024	FISCAL YOUR FISCAL	ES ATIC/WIM ear 2026 532,90 532,90 200 TO N	2027 2027 12 12 12 12 13 14 15 16 16 16 16 16 16 16	>2027 SR-500 oject Len	*SIS gth: 1.136M All Years 532,90 532,90 *SIS gth: 4.469M All Years 1,439,00 15,977,86 17,416,86
Item Number: 447861 1 District: 05 County: MARION Phase / Responsible Agency CONSTRUCTION / MANAGED BY Fund DWS-WEIGH STATIONS - Code: STATE 100% Item: 447861 1 Totals Project Totals Item Number: 448376 1 District: 05 County: MAR Phase / Responsible Agency PRELIMINARY ENGINEERING / M Fund ACNP-ADVANCE Code: CONSTRUCTION NHPP CONSTRUCTION / MANAGED BY Fund ACNP-ADVANCE Code: CONSTRUCTION NHPP Item: 448376 1 Totals	Project I Type of \ <2023 FDOT Project CION <2023 ANAGED BY	Description: Work: MCCC 2023 Description Type of V 2023 / FDOT 1,439,000	I-75 WILDV BARN) WEIGH ST 2024 2024 2024 2024	Fiscal Y 2025	ES ATIC/WIM ear 2026 532,90 532,90 200 TO N	2027 2027 12 12 12 12 13 14 15 16 16 16 16 16 16 16	>2027 SR-500 oject Len	*SIS gth: 1.136M All Years 532,90; 532,90; *SIS gth: 4.469M All Years 1,439,00; 15,977,86; 17,416,86;
Item Number: 447861 1 District: 05 County: MARION Phase / Responsible Agency CONSTRUCTION / MANAGED BY Fund DWS-WEIGH STATIONS - Code: STATE 100% Item: 447861 1 Totals Project Totals Item Number: 448376 1 District: 05 County: MAR Phase / Responsible Agency PRELIMINARY ENGINEERING / M Fund ACNP-ADVANCE Code: CONSTRUCTION NHPP CONSTRUCTION / MANAGED BY Fund ACNP-ADVANCE Code: CONSTRUCTION NHPP Item: 448376 1 Totals Project Totals	Project I Type of \(\) <2023 FDOT Project RION <2023 ANAGED BY	Description: Work: MCCC 2023 Description Type of V 2023 FDOT 1,439,000 1,439,000 t Descriptio	I-75 WILDV BARN) WEIGH ST 2024 2024 2024 2024 2024	Fiscal Y. 2025 15,977,866 15,977,866 15,977,866 15,977,866	ES ATIC/WIM ear 2026 532,90 532,90 200 TO N ear 2026	2027	>2027 SR-500 >2027 >2027	*SIS gth: 1.136M All Years 532,90 532,90 *SIS gth: 4.469M All Years 1,439,00 15,977,86 17,416,86
Item Number: 447861 1 District: 05 County: MARION Phase / Responsible Agency CONSTRUCTION / MANAGED BY Fund DWS-WEIGH STATIONS - Code: STATE 100% Item: 447861 1 Totals Project Totals Item Number: 448376 1 District: 05 County: MARION Phase / Responsible Agency PRELIMINARY ENGINEERING / M Fund ACNP-ADVANCE Code: CONSTRUCTION NHPP CONSTRUCTION / MANAGED BY Fund ACNP-ADVANCE Code: CONSTRUCTION NHPP Item: 448376 1 Totals Project Totals Project Totals	Project I Type of V <2023 FDOT Project CON Project Project Project	Description: Work: MCCC 2023 Description Type of V 2023 FDOT 1,439,000 1,439,000 t Descriptio CITE	I-75 WILDW BARN D WEIGH ST 2024 2024 2024 2024 2024 n: SR-45/US RUS CNTY	FISCAL YOUR STATION ST	ES ATIC/WIM ear 2026 532,90 532,90 200 TO N ear 2026	2027	>2027 SR-500 oject Len >2027	*SIS gth: 1.136M All Years 532,90 532,90 532,90 *SIS gth: 4.469M All Years 1,439,00 15,977,86 17,416,86 17,416,86
Item Number: 447861 1 District: 05 County: MARION Phase / Responsible Agency CONSTRUCTION / MANAGED BY Fund DWS-WEIGH STATIONS - Code: STATE 100% Item: 447861 1 Totals Project Totals Item Number: 448376 1 District: 05 County: MARION Phase / Responsible Agency PRELIMINARY ENGINEERING / M Fund ACNP-ADVANCE Code: CONSTRUCTION NHPP CONSTRUCTION / MANAGED BY Fund ACNP-ADVANCE Code: CONSTRUCTION NHPP Item: 448376 1 Totals Project Totals Project Totals	Project I Type of V <2023 FDOT Project CON Project Project Project	Description: Work: MCCC 2023 Description Type of V 2023 FDOT 1,439,000 1,439,000 t Descriptio CITE	I-75 WILDV BARN) WEIGH ST 2024 2024 2024 2024 2024	FISCAL YOUR STATION ST	ES ATIC/WIM ear 2026 532,90 532,90 200 TO N ear 2026	2027	>2027 SR-500 oject Len >2027	*SIS gth: 1.136M All Years 532,90 532,90 532,90 *SIS gth: 4.469M All Years 1,439,00 15,977,86 17,416,86 17,416,86
Item Number: 447861 1 District: 05 County: MARION Phase / Responsible Agency CONSTRUCTION / MANAGED BY Fund DWS-WEIGH STATIONS - Code: STATE 100% Item: 447861 1 Totals Project Totals Item Number: 448376 1 District: 05 County: MARION Phase / Responsible Agency PRELIMINARY ENGINEERING / M Fund ACNP-ADVANCE Code: CONSTRUCTION NHPP CONSTRUCTION / MANAGED BY Fund ACNP-ADVANCE Code: CONSTRUCTION NHPP Item: 448376 1 Totals Project Totals Project Totals	Project I Type of V <2023 FDOT Project CON Project Project Project	Description: Work: MCCC 2023 Description Type of V 2023 FDOT 1,439,000 1,439,000 t Descriptio CITE	I-75 WILDW BARN D WEIGH ST 2024 2024 2024 2024 2024 n: SR-45/US RUS CNTY	Fiscal Your State of the state	ES ATIC/WIM ear 2026 532,90 532,90 532,90 200 TO N ear 2026 AMS ST FF V 110TH S	2027	>2027 SR-500 oject Len >2027	*SIS gth: 1.136M All Years 532,90 532,90 532,90 *SIS gth: 4.469M All Years 1,439,00 15,977,86 17,416,86 17,416,86
Item Number: 447861 1 District: 05 County: MARION Phase / Responsible Agency CONSTRUCTION / MANAGED BY Fund DWS-WEIGH STATIONS - Code: STATE 100% Item: 447861 1 Totals Project Totals Item Number: 448376 1 District: 05 County: MARION Phase / Responsible Agency PRELIMINARY ENGINEERING / M Fund ACNP-ADVANCE Code: CONSTRUCTION NHPP CONSTRUCTION / MANAGED BY Fund ACNP-ADVANCE Code: CONSTRUCTION NHPP Item: 448376 1 Totals Project Totals Project Totals	Project I Type of N <2023 FDOT Project RION Project RION Project RION	Description: Work: MCCC 2023 Description Type of V 2023 FDOT 1,439,000 1,439,000 t Descriptio CITE	I-75 WILDW BARN D WEIGH ST 2024 2024 2024 2024 2024 n: SR-45/US RUS CNTY	FISCAL YOUR STATION ST	ES ATIC/WIM ear 2026 532,90 532,90 532,90 200 TO N ear 2026 AMS ST FF V 110TH S	2027	>2027 SR-500 oject Len >2027	*SIS gth: 1.136M All Years 532,90: 532,90: *SIS gth: 4.469M

	DDR-DISTRICT								
	DEDICATED REVENUE		878,000						878,000
	DIH-STATE IN-HOUSE PRODUCT SUPPORT		10,000						10,000
	Phase: PRELIMINARY ENGINEERING Totals		888,000						888,000
CONCT	DUCTION / MANAGED BY	FDOT							
CONSI	RUCTION / MANAGED BY ACNR-AC NAT HWY	FDOT					1		
	PERFORM RESURFACING				3,653,002				3,653,002
	DDR-DISTRICT DEDICATED REVENUE				386,990				386,99
	PRODUCT SUPPORT	1			10,000				10,00
Phas	e: CONSTRUCTION Totals Item: 448526 1 Totals		999 000		4,049,992				4,049,992
	Project Totals		888,000 888,000		4,049,992 4.049,992				4,937,992 4,937,992
	1 Tojout Totalo	<u> </u>	000,000	<u> </u>	1,010,002				1,001,001
District			Work: BRID		R/REHABILI	TATION ear	Pro	oject Length	
	/ Responsible Agency	<2023	2023	2024	2025	2026	2027	>2027 AI	Years
	MINARY ENGINEERING / M	ANAGED B	FDOT				1		
	BRRP-STATE BRIDGE REPAIR & REHAB DIH-STATE IN-HOUSE	43,595							43,59
	PRODUCT SUPPORT Phase: PRELIMINARY	2,000							2,00
	ENGINEERING Totals	45,595							45,59
CONST	RUCTION / MANAGED BY	FDOT							
	BRRP-STATE BRIDGE REPAIR & REHAB		387,195						387,19
	DIH-STATE IN-HOUSE PRODUCT SUPPORT		2,054						2,05
Phas	e: CONSTRUCTION Totals		389,249						389,249
	Item: 448924 1 Totals	45,595	389,249	l					
		45 505	200 040				+		
	Project Totals	45,595	,						
	umber: 449261 1	Proje	ct Descriptio	on: SW 60TH ENERG	Y DRIVEW	AY			434,84
Item Nu	umber: 449261 1	Proje		on: SW 60TH ENERG	SY DRIVEW N IMPROVE	AY EMENT		SECO oject Length	434,844
District	umber: 449261 1 t: 05	Proje	ct Descriptio	on: SW 60TH ENERG ERSECTION	SY DRIVEW N IMPROVE Fiscal Y	AY EMENT	Pro	oject Length	
District	umber: 449261 1	Project Type of the control of the c	ct Description of Work: INT	on: SW 60TH ENERG ERSECTION	Fiscal You	AY EMENT ear 2026			434,84 4 : 0.436M
Phase / PRELIM Fund Code:	umber: 449261 1 t: 05 County: MARION / Responsible Agency MINARY ENGINEERING / M	Type o	ct Description of Work: INT 2023 / MARION C	en: SW 60TH ENERGE ERSECTION 2024 OUNTY BO	Fiscal You 2025 ARD OF CO	AY EMENT ear 2026	Pro	oject Length	434,84 :: 0.436M
Phase / PRELIN Fund Code:	umber: 449261 1 t: 05 County: MARION / Responsible Agency MINARY ENGINEERING / M LF-LOCAL FUNDS RUCTION / MANAGED BY	Type o	ct Description of Work: INT 2023 / MARION C	en: SW 60TH ENERGE ERSECTION 2024 OUNTY BO	Fiscal You 2025 ARD OF CO	AY EMENT ear 2026	Pro	oject Length	434,84 :: 0.436M
Phase / PRELIM Fund Code: CONST	umber: 449261 1 t: 05 County: MARION / Responsible Agency MINARY ENGINEERING / M	Type o	ct Description of Work: INT 2023 / MARION C	en: SW 60TH ENERGE ERSECTION 2024 OUNTY BO	Fiscal You 2025 ARD OF CO	AY EMENT ear 2026	Pro	oject Length	434,84 :: 0.436M Years 47,81
Phase / PRELIM Fund Code: CONST	umber: 449261 1 t: 05 County: MARION / Responsible Agency MINARY ENGINEERING / M LF-LOCAL FUNDS RUCTION / MANAGED BY SN-STP, MANDATORY	Type o	ct Description of Work: INT 2023 / MARION C	en: SW 60TH ENERGE ERSECTION 2024 OUNTY BO RD OF COL	Fiscal You 2025 ARD OF CO	AY EMENT ear 2026	Pro	oject Length	434,84 : 0.436M
Phase / PRELIM Fund Code: CONST	umber: 449261 1 t: 05 County: MARION / Responsible Agency MINARY ENGINEERING / M LF-LOCAL FUNDS RUCTION / MANAGED BY SN-STP, MANDATORY NON-URBAN <= 5K	Type of section of the section of th	2023 / MARION C 47,818	en: SW 60TH ENERGE ERSECTION 2024 OUNTY BO RD OF COL 199,243 199,243	Fiscal You 2025 ARD OF CO	AY EMENT ear 2026	Pro	oject Length	434,84 :: 0.436M Years 47,81 199,24 247,06
Phase / PRELIM Fund Code: CONST Fund Code:	umber: 449261 1 t: 05 County: MARION / Responsible Agency MINARY ENGINEERING / M LF-LOCAL FUNDS RUCTION / MANAGED BY SN-STP, MANDATORY NON-URBAN <= 5K Item: 449261 1 Totals	Project Type of the second sec	ct Description of Work: INT 2023 / MARION C 47,818 DUNTY BOAI 47,818	2024 OUNTY BO RD OF COL 199,243 199,243	Fiscal You 2025 ARD OF CO	AY EMENT Par 2026 DUNTY C	2027	>2027 Ali	434,84 a: 0.436N l Years 47,81 199,24 247,06
Phase / PRELIM Fund Code: CONST Fund Code:	umber: 449261 1 t: 05	Project D	2023 / MARION C 47,818 DUNTY BOAI 47,818 47,818	2024 OUNTY BO 199,243 199,243 199,243 CR-484 AT	Fiscal YOU PISCAL YOU PISCAL YOU PISCAL YOU PINTY C THE INTER BLVD	AY EMENT BEAT 2026 DUNTY C SECTION	2027 OF MARIO	>2027 Ali	434,84 :: 0.436M ! Years 47,81 : 199,24 247,06
Phase / PRELIM Fund Code: CONST Fund Code:	umber: 449261 1 t: 05	Project D	2023 / MARION C 47,818 DUNTY BOAI 47,818 47,818	2024 OUNTY BO 199,243 199,243 199,243 CR-484 AT	Fiscal YOU PISCAL YOU PISCAL YOU PISCAL YOU PINTY C THE INTER BLVD	EMENT EMENT EMENT 2026 DUNTY C SECTION EMENT	2027 OF MARIO	>2027 All	434,84 :: 0.436M :: Years 47,81 :: 199,24 : 247,06 : 247,06

PRELIMINARY ENGINEERING / M	ANAGED B	Y MARION C	OUNTY BO	ARD OF (COUNTY C	;		
Fund Code: LF-LOCAL FUNDS		60,795						60.70
CONSTRUCTION / MANAGED BY	MARION CO			INTV C				60,79
Fund	MARION CO	JONIT BOAL	1001 000				1	I
Code: LF-LOCAL FUNDS			30,000					30,000
SN-STP, MANDATORY NON-URBAN <= 5K			445,830					445,830
Phase: CONSTRUCTION Totals			475,830					475,830
Item: 449277 1 Totals		60,795						536,62
Project Totals		60,795					+	536,62
•			-,	l				
Item Number: 449317 1 District: 05 County: MARION	N Ty	Project De	SCRIPTION: (TURN LAN	NE(S)		ject Len	gth: 0.236M
Dhasa / Dagnayaikla Ayanay	-2022	2022	2024	Fiscal 2025		2027	. 2027	All Vacua
Phase / Responsible Agency PRELIMINARY ENGINEERING / M	<2023				2026	2027	>2027	All Years
Fund Code: LF-LOCAL FUNDS	ANAGED B	88,705		ARD OF C	JOUNTY	,		88,70
CONSTRUCTION / MANAGED BY	MARION CO			INTY C				00,70
Fund SN-STP, MANDATORY								
Code: NON-URBAN <= 5K			369,605					369,60
Item: 449317 1 Totals		88,705	369,605					458,310
Project Totals		88,705	369,605					458,310
Phase / Responsible Agency	<2023	2023	2024	Fiscal	Year 2026	2027	>2027	All Years
CONSTRUCTION / MANAGED BY	CITY OF OC	CALA					_	
Fund Code: SL-STP, AREAS <= 200K						4,452,8	00	4,452,800
Item: 449443 1 Totals						4,452,8	00	4,452,800
Project Totals						4,452,8	00	4,452,800
Item Number: 450340 1 District: 05 County: MARION	-	t Description LOC pe of Work: N	P TO CR42	24(SE MAI	RICAMP R LUCTION	D)		ength: 0.000
Phase / Responsible Agency	<2023	2023	2024	2025	2026	2027	>2027	All Years
RIGHT OF WAY / RESPONSIBLE	AGENCY NO							
CIGP-COUNTY Fund INCENTIVE GRANT								
Code: PROGRAM		325,000					+	325,000
LF-LOCAL FUNDS Phase: RIGHT OF WAY Totals		325,000					+	325,000 650.000
Phase: RIGHT OF WAT Totals		650,000						650,000
CONSTRUCTION / RESPONSIBLE	A GENCY N	IOT AVAIL A	21 =					
CIGP-COUNTY Fund INCENTIVE GRANT	AGENOTI	VALLA	JLL .					
Code: PROGRAM		4,370,763						4,370,76
LF-LOCAL FUNDS		4,629,237						4,629,23
Phase: CONSTRUCTION Totals		9,000,000						9,000,00
Item: 450340 1 Totals		9,650,000						9,650,000
Project Totals		9,650,000						9,650,000
			PITAL OUT					
	Project	Description:	OCALA OF	FRATION	IS CENTER	R CONSTRI	ICTION	
Item Number: 450125 1	Fioject	Description.		IOITAVO			011014	

				Fiscal Y	ear			
Phase / Responsible Agency	<2023	2023	2024	2025	2026	2027	>2027	All Years
PRELIMINARY ENGINEERING / N]]]===		
Fund FCO-PRIMARY/FIXED								
Code: CAPITAL OUTLAY		534,900	,					534,90
CONSTRUCTION / MANAGED BY	FDOT	•		•	•	•		
Fund FCO-PRIMARY/FIXED								
Code: CAPITAL OUTLAY		5,001,200						5,001,20
Item: 450125 1 Totals	i	5,536,100						5,536,10
Project Totals	i	5,536,100	,					5,536,10
Item Number: 450168 1 District: 05 County: MARIC		ject Description INTEGRA Type of Worl	TED ELEC	TRONIC SE	C SYS ON	GATE		ength: 0.00
				F: 1.V				
	0000	0000	0004	Fiscal Y	1	0007	0007	A II \/
Phase / Responsible Agency	<2023	2023	2024	2025	2026	2027	>2027	All Years
CONSTRUCTION / MANAGED BY	FDOI		1	1	1	1		
Fund FCO-PRIMARY/FIXED Code: CAPITAL OUTLAY		9,000						9,00
Item: 450168 1 Totals		9,000						9,00
Project Totals		9,000						9,00
Fioject Totals	1	9,000]					3,00
District: 05 County: MARIC	N	Type of Wor		/GATE UPD APITAL OU		F	Project Le	e ngth: 0.00
				Fiscal Y	ear			
Phase / Responsible Agency	<2023	2023	2024	2025	2026	2027	>2027	All Years
CONSTRUCTION / MANAGED BY	FDOT							
Fund FCO-PRIMARY/FIXED								
Code: CAPITAL OUTLAY		70,000						70,00
Item: 450169 1 Totals	+	70,000						70,00
Project Totals	·	70,000		AININO				70,00
Item Number: 439331 4 District: 05 County: MARION	•	pe of Work: T	2023	/2024 UPW	P Anning			e ngth: 0.00
						2027		
Phase / Responsible Agency	<2023	2023	2024	2025	2026	2021	>2027	All Years
Phase / Responsible Agency PLANNING / RESPONSIBLE AGE	1		2024	2025	2026	2027	>2027	All Years
	1		2024	2025	2026	2027	>2027	All Years
PLANNING / RESPONSIBLE AGE Fund PL-METRO PLAN (85% Code: FA; 15% OTHER)	NCY NOT A				2026	2021	>2027	
PLANNING / RESPONSIBLE AGE Fund PL-METRO PLAN (85%	NCY NOT A	VAILABLE	669,715	5	2026	2021	>2027	1,393,69
PLANNING / RESPONSIBLE AGE Fund PL-METRO PLAN (85% Code: FA; 15% OTHER)	NCY NOT A	723,984	669,715 669,715 n: OCALA/N 2025	MARION UR /2026 UPW	BAN AREA	FY 2024/	/2025-	1,393,69 1,393,69 ength: 0.00
PLANNING / RESPONSIBLE AGE Fund PL-METRO PLAN (85% Code: FA; 15% OTHER) Item: 439331 4 Totals tem Number: 439331 5 District: 05 County: MARION	Proje	723,984 723,984 rect Descriptio	669,715 669,715 n: OCALA/N 2025 RANSPOR	MARION UR /2026 UPWI TATION PL/	BAN AREA P ANNING	FY 2024/	2025- Project Le	1,393,69 1,393,69 ength: 0.00
PLANNING / RESPONSIBLE AGE Fund PL-METRO PLAN (85% Code: FA; 15% OTHER) Item: 439331 4 Totals Item Number: 439331 5 District: 05 County: MARION Phase / Responsible Agency	Proje Ty	723,984 723,984 rect Descriptio pe of Work: T	669,715 669,715 n: OCALA/N 2025	MARION UR /2026 UPWI	BAN AREA P ANNING	FY 2024/	2025- Project Le	1,393,69 1,393,69
PLANNING / RESPONSIBLE AGE Fund PL-METRO PLAN (85% Code: FA; 15% OTHER) Item: 439331 4 Totals Item Number: 439331 5 District: 05 County: MARION Phase / Responsible Agency PLANNING / RESPONSIBLE AGE	Proje Ty	723,984 723,984 rect Descriptio pe of Work: T	669,715 669,715 n: OCALA/N 2025 RANSPOR	MARION UR /2026 UPWI TATION PL/	BAN AREA P ANNING	FY 2024/	2025- Project Le	1,393,69 1,393,69 ength: 0.00
PLANNING / RESPONSIBLE AGE Fund PL-METRO PLAN (85% Code: FA; 15% OTHER) Item: 439331 4 Totals Item Number: 439331 5 District: 05 County: MARION Phase / Responsible Agency PLANNING / RESPONSIBLE AGE Fund PL-METRO PLAN (85%	Proje Ty	723,984 723,984 rect Descriptio pe of Work: T	669,715 669,715 n: OCALA/N 2025 RANSPOR	MARION UR /2026 UPWI TATION PL/ Fiscal Y	BAN AREAP PANNING ear 2026	FY 2024/ F	2025- Project Le	1,393,69 1,393,69 ength: 0.00
PLANNING / RESPONSIBLE AGE Fund PL-METRO PLAN (85% Code: FA; 15% OTHER) Item: 439331 4 Totals tem Number: 439331 5 District: 05 County: MARION Phase / Responsible Agency PLANNING / RESPONSIBLE AGE Fund PL-METRO PLAN (85% Code: FA; 15% OTHER)	Project Ty 2023 NCY NOT A	723,984 723,984 rect Descriptio pe of Work: T	669,715 669,715 n: OCALA/N 2025 RANSPOR	MARION UR /2026 UPW/ TATION PL/ Fiscal Y/ 2025	BAN AREAP PANNING ear 2026	FY 2024/ F 2027	2025- Project Le	1,393,69 1,393,69 ength: 0.00 All Years
PLANNING / RESPONSIBLE AGE Fund PL-METRO PLAN (85% Code: FA; 15% OTHER) Item: 439331 4 Totals tem Number: 439331 5 District: 05 County: MARION Phase / Responsible Agency PLANNING / RESPONSIBLE AGE Fund PL-METRO PLAN (85%	Project Ty 2023 NCY NOT A	723,984 723,984 rect Descriptio pe of Work: T	669,715 669,715 n: OCALA/N 2025 RANSPOR	MARION UR /2026 UPWI TATION PL/ Fiscal Y	BAN AREAP PANNING ear 2026	FY 2024/ F 2027	2025- Project Le	1,393,69 1,393,69 ength: 0.00

Phase / Responsible Agency	<2023	2023	2024	Fiscal You		2027	>2027 All Years
			2024	2025	2026	2027	>2027 All Years
PLANNING / RESPONSIBLE AGE	NCY NOT A	VAILABLE	I	I			<u> </u>
Fund PL-METRO PLAN (85% Code: FA; 15% OTHER)						683,366	683,360
Item: 439331 6 Totals						683,366	
		702.004	CCO 745	676 470	602.266		
Project Totals		723,984		676,473	683,366	683,366	3,436,904
			TENANCE				
Item Number: 413615 3		•	Description		AGREEME	INTS	
District: 05 County: M	IARION	Туре	of Work: L	LIGHTING		Pro	pject Length: 0.000
				Fiscal Y	ear		
Phase / Responsible Agency	<2023	2023	2024	2025	2026	2027	>2027 All Years
BRDG/RDWY/CONTRACT MAINT	/ MANAGED	BY FDOT					
Fund D-UNRESTRICTED							
Code: STATE PRIMARY	2,254,886	433,240	441,220	454,457	468,088	487,617	4,539,508
DDR-DISTRICT							
DEDICATED REVENUE	3,169,391						3,169,391
Phase: BRDG/RDWY/CONTRACT							
MAINT Totals		433,240	441,220	454,457	468,088	487,617	7,708,899
Item: 413615 3 Totals	5,424,277	433,240	441,220	454,457	468,088	487,617	
Project Totals	5,424,277	433,240	441,220	454,457	468,088	487,617	7,708,899
Item Number: 418107 1		Project De	scription: N	ARION PR	IMARY IN-F	HOUSE	
District: 05 County: MARIO	N T	ype of Work	-				ject Length: 0.000
District: 05 Gounty: WARTO		ypc or work	. ROOTINE	IVI/AIIVI LIV/	WOL		Jeet Length. 0.000
				Fiscal Y	nar .		
Phase / Responsible Agency	<2023	2023	2024	2025		2027	>2027 All Years
			2024	2025	2026	2021	>2021 All fears
BRDG/RDWY/CONTRACT MAINT	/ WANAGED	BIFDOI	I	I			
Fund D-UNRESTRICTED	40 420 004	1 021 072	1 021 072	1 021 072	1 021 072	1 021 072	40 500 760
Code: STATE PRIMARY	40,439,904		1,831,973				
Item: 418107 1 Totals	· ·		1,831,973		1,831,973		
Project Totals	40,439,904	1,831,973	1,831,973	1,831,973	1,831,973	1,831,973	49,599,769
Item Number: 423391 2	Project	Description:	ASPHALT	RESURFAC	ING VARIO	US LOCAT	IONS
District: 05 County: MARIO	N T	Type of Work	: ROUTINE	MAINTENA	ANCE	Pro	ject Length: 0.000
Extra Description:		SIT	E SPECIFIC	C E5M43			
-							
				Fiscal Y	ear		
Phase / Responsible Agency	<2023	2023	2024	2025	2026	2027	>2027 All Years
BRDG/RDWY/CONTRACT MAINT				1-2-2	,]	j. 2021 p 100.10
Fund D-UNRESTRICTED							
Code: STATE PRIMARY	4,542,202	200,000					4,742,202
Item: 423391 2 Totals							
11em. 423391 2 Totals							
Ductost Totale							4,742,202
Project Totals							4,742,202
		200,000					
Item Number: 429178 1	4,542,202	200,000 Project Des	scription: U				4,742,202
	4,542,202	200,000	scription: U				
Item Number: 429178 1	4,542,202	200,000 Project Des	scription: U				4,742,202
Item Number: 429178 1	4,542,202	200,000 Project Des	scription: U		ANCE		4,742,202
Item Number: 429178 1	4,542,202	200,000 Project Des	scription: U x: ROUTINE	MAINTENA	ANCE ear		4,742,202
Item Number: 429178 1 District: 05 County: MARIO	4,542,202 N 1 <2023	200,000 Project Des Type of Work	scription: U x: ROUTINE	MAINTENA Fiscal Y	ANCE ear	Pro	4,742,202 Dject Length: 0.000
Item Number: 429178 1 District: 05 County: MARIO Phase / Responsible Agency BRDG/RDWY/CONTRACT MAINT	4,542,202 N 1 <2023	200,000 Project Des Type of Work	scription: U x: ROUTINE	MAINTENA Fiscal Y	ANCE ear	Pro	4,742,202 Dject Length: 0.000
Item Number: 429178 1 District: 05 County: MARIO Phase / Responsible Agency BRDG/RDWY/CONTRACT MAINT Fund D-UNRESTRICTED	4,542,202 N T <2023 / MANAGED	200,000 Project Des Type of Work 2023 BY FDOT	scription: U c: ROUTINE	MAINTENA Fiscal Y	ANCE ear	Pro	4,742,202 Dject Length: 0.000 >2027 All Years
Item Number: 429178 1 District: 05 County: MARIO Phase / Responsible Agency BRDG/RDWY/CONTRACT MAINT Fund D-UNRESTRICTED Code: STATE PRIMARY	4,542,202 N T <2023 / MANAGED	200,000 Project Des Type of Work 2023 BY FDOT 220,000	scription: U c: ROUTINE	MAINTENA Fiscal Y	ANCE ear	Pro	4,742,202 Dject Length: 0.000 >2027 All Years
Item Number: 429178 1 District: 05 County: MARIO Phase / Responsible Agency BRDG/RDWY/CONTRACT MAINT Fund D-UNRESTRICTED Code: STATE PRIMARY Item: 429178 1 Totals	4,542,202 N T <2023 / MANAGED 1,564,038 1,564,038	200,000 Project Des Type of Work 2023 BY FDOT 220,000 220,000	scription: U c: ROUTINE	MAINTENA Fiscal Y	ANCE ear	Pro	2027 All Years 1,784,038
Item Number: 429178 1 District: 05 County: MARIO Phase / Responsible Agency BRDG/RDWY/CONTRACT MAINT Fund D-UNRESTRICTED Code: STATE PRIMARY	4,542,202 N T <2023 / MANAGED 1,564,038 1,564,038	200,000 Project Des Type of Work 2023 BY FDOT 220,000 220,000	scription: U c: ROUTINE	MAINTENA Fiscal Y	ANCE ear	Pro	4,742,202 Dject Length: 0.000 >2027 All Years
Item Number: 429178 1 District: 05 County: MARIO Phase / Responsible Agency BRDG/RDWY/CONTRACT MAINT Fund D-UNRESTRICTED Code: STATE PRIMARY Item: 429178 1 Totals Project Totals	4,542,202 N T <2023 / MANAGED 1,564,038 1,564,038	200,000 Project Des Type of Work 2023 BY FDOT 220,000 220,000 220,000	cription: Ut: ROUTINE	Fiscal You	ANCE ear 2026	2027	2027 All Years 1,784,038
Item Number: 429178 1 District: 05 County: MARIO Phase / Responsible Agency BRDG/RDWY/CONTRACT MAINT Fund D-UNRESTRICTED Code: STATE PRIMARY Item: 429178 1 Totals Project Totals Item Number: 442738 1	4,542,202 N T <2023 / MANAGED 1,564,038 1,564,038	200,000 Project Des Type of Work 2023 BY FDOT 220,000 220,000 Projec	cription: U c: ROUTINE 2024 t Descriptio	Fiscal You 2025 Don: CITY OF	ear 2026	2027 DA	4,742,202 Dject Length: 0.000 >2027 All Years 1,784,038 1,784,038
Item Number: 429178 1 District: 05 County: MARIO Phase / Responsible Agency BRDG/RDWY/CONTRACT MAINT Fund D-UNRESTRICTED Code: STATE PRIMARY Item: 429178 1 Totals Project Totals	4,542,202 N T <2023 / MANAGED 1,564,038 1,564,038	200,000 Project Des Type of Work 2023 BY FDOT 220,000 220,000 220,000	cription: U c: ROUTINE 2024 t Descriptio	Fiscal You 2025 Dn: CITY OF	ear 2026	2027 DA	2027 All Years 1,784,038
Item Number: 429178 1 District: 05 County: MARIO Phase / Responsible Agency BRDG/RDWY/CONTRACT MAINT Fund D-UNRESTRICTED Code: STATE PRIMARY Item: 429178 1 Totals Project Totals Item Number: 442738 1	4,542,202 N T <2023 / MANAGED 1,564,038 1,564,038	200,000 Project Des Type of Work 2023 BY FDOT 220,000 220,000 Projec	cription: U c: ROUTINE 2024 t Descriptio	Fiscal You 2025 on: CITY OF	ear 2026 FOCALA MOANCE	2027 DA	4,742,202 Dject Length: 0.000 >2027 All Years 1,784,038 1,784,038
Item Number: 429178 1 District: 05 County: MARIO Phase / Responsible Agency BRDG/RDWY/CONTRACT MAINT Fund D-UNRESTRICTED Code: STATE PRIMARY Item: 429178 1 Totals Project Totals	4,542,202 N T <2023 / MANAGED 1,564,038 1,564,038	200,000 Project Des Type of Work 2023 BY FDOT 220,000 220,000 Projec	cription: U c: ROUTINE 2024 t Descriptio	Fiscal You 2025 Dn: CITY OF	ear 2026 FOCALA MOANCE	2027 DA	4,742,200 pject Length: 0.000 >2027 All Years 1,784,036 1,784,036

	<2023			2025	2026	2027	>2027 All Years
BRDG/RDWY/CONTRACT MAINT	/ MANAGED	BY CITY OF	OCALA	-		1	1
Fund D-UNRESTRICTED	00.050		50.000			50.000	400.0
Code: STATE PRIMARY	92,850		50,000			50,000	
Item: 442738 1 Totals	- ,		50,000 50,000			50,000	
Project Totals	92,850		50,000			50,000	192,8
Item Number: 446691 1		Project C	los crintion:	AESTHETI	CS ADEA V	VIDE	
		-	-				signat Langeth, 0.0
District: 05 County: MARIO	IN I	ype of Work	: ROUTINE	IVIAINTENA	INCE	Pro	pject Length: 0.0
				Fiscal Ye	ar		
Phase / Responsible Agency	<2023	2023	2024		2026	2027	>2027 All Years
BRDG/RDWY/CONTRACT MAINT			LULT	2023	2020	LULI	ZOZI All TCals
Fund D-UNRESTRICTED							
Code: STATE PRIMARY	1,721,305	850,000					2,571,3
Item: 446691 1 Totals	1,721,305	850,000					2,571,3
Project Totals	1,721,305	850,000					2,571,3
							•
Item Number: 446910 1	Proj	ect Descripti	on: ASSET	MAINTENA	NCE MARI	ON COUNT	Υ
District: 05 County: MARIO	N T	ype of Work	: ROUTINE	MAINTENA	NCE	Pro	ject Length: 0.0
·							,
				Fiscal Ye	ear		
Phase / Responsible Agency	<2023		2024	2025	2026	2027	>2027 All Years
BRDG/RDWY/CONTRACT MAINT	/ MANAGED	BY FDOT					
Fund D-UNRESTRICTED							
Code: STATE PRIMARY	3,964,905			3,132,596			
Item: 446910 1 Totals	· · ·	-		3,132,596			
				2 422 506		1 2 422 EDG	1 10 627 0
Project Totals Item Number: 450165 1 District: 05 County: MARIC	Projec	t Description	BU	PERATION: JILDINGS	S CENTER	DEMO OF (
Item Number: 450165 1	Projec	t Description	: OCALA O BL	PERATION: JILDINGS APITAL OUT	S CENTER	DEMO OF (OLD
Item Number: 450165 1 District: 05 County: MARIC	Project	t Description	: OCALA O BL s: FIXED CA	PERATION: JILDINGS APITAL OUT Fiscal Ye	S CENTER LAY	DEMO OF (OLD pject Length: 0.0
Item Number: 450165 1 District: 05 County: MARIC Phase / Responsible Agency	Project	t Description Type of Work	: OCALA O BL s: FIXED CA	PERATION: JILDINGS APITAL OUT Fiscal Ye	S CENTER LAY	DEMO OF (OLD
Item Number: 450165 1 District: 05 County: MARIC Phase / Responsible Agency BRDG/RDWY/CONTRACT MAINT	Project	t Description Type of Work	: OCALA O BL s: FIXED CA	PERATION: JILDINGS APITAL OUT Fiscal Ye	S CENTER LAY	DEMO OF (OLD pject Length: 0.0
Item Number: 450165 1 District: 05 County: MARIC Phase / Responsible Agency	Project	t Description Type of Worl	: OCALA O BL s: FIXED CA	PERATIONS JILDINGS APITAL OUT Fiscal Ye 2025	S CENTER LAY	DEMO OF (OLD pject Length: 0.0
Item Number: 450165 1 District: 05 County: MARIC Phase / Responsible Agency BRDG/RDWY/CONTRACT MAINT Fund D-UNRESTRICTED	Project ON - <2023 / MANAGED	t Description Type of Worl	: OCALA O BL s: FIXED CA 2024	PERATIONS JILDINGS APITAL OUT Fiscal Ye 2025	S CENTER LAY	DEMO OF (OLD pject Length: 0.0
Item Number: 450165 1 District: 05 County: MARIC Phase / Responsible Agency BRDG/RDWY/CONTRACT MAINT Fund D-UNRESTRICTED Code: STATE PRIMARY	Project	t Description Type of Worl	2024	PERATION: JILDINGS APITAL OUT Fiscal Ye 2025	S CENTER LAY	DEMO OF (OLD pject Length: 0.0 >2027 All Years 100,0
Item Number: 450165 1 District: 05 County: MARIC Phase / Responsible Agency BRDG/RDWY/CONTRACT MAINT Fund D-UNRESTRICTED Code: STATE PRIMARY Item: 450165 1 Totals	Project	t Description Type of Work 2023 BY FDOT	2024 100,000 100,000	PERATION: JILDINGS APITAL OUT Fiscal Ye 2025	S CENTER LAY	DEMO OF (OLD pject Length: 0.0 >2027 All Years 100,0 100,0
Item Number: 450165 1 District: 05 County: MARIC Phase / Responsible Agency BRDG/RDWY/CONTRACT MAINT Fund D-UNRESTRICTED Code: STATE PRIMARY Item: 450165 1 Totals Project Totals	Project	t Description Type of Work 2023 BY FDOT	100,000 100,000 AVIATION 100 MARIO	PERATION: JILDINGS APITAL OUT Fiscal Ye 2025	S CENTER LAY ear 2026	DEMO OF (OLD pject Length: 0.0 >2027 All Years 100,0 100,0
Item Number: 450165 1 District: 05 County: MARIC Phase / Responsible Agency BRDG/RDWY/CONTRACT MAINT Fund D-UNRESTRICTED Code: STATE PRIMARY Item: 450165 1 Totals Project Totals Item Number: 438417 1	Project ON <2023 / MANAGED Proj	Type of Work 2023 BY FDOT FLP: ect Description	100,000 100,000 AVIATION IMPR	PERATION: JILDINGS APITAL OUT Fiscal Ye 2025 N-MARION OVEMENTS	S CENTER LAY ear 2026 CO AIRPOI	DEMO OF (Pro 2027	OLD >2027 All Years 100,0 100,0 100,0 100,0 Y
Item Number: 450165 1 District: 05 County: MARIC Phase / Responsible Agency BRDG/RDWY/CONTRACT MAINT Fund D-UNRESTRICTED Code: STATE PRIMARY Item: 450165 1 Totals Project Totals	Project ON <2023 / MANAGED Proj	t Description Type of Work 2023 BY FDOT FLP:	100,000 100,000 AVIATION IMPR	PERATION: JILDINGS APITAL OUT Fiscal Ye 2025 N-MARION OVEMENTS	S CENTER LAY ear 2026 CO AIRPOI	DEMO OF (Pro 2027	OLD pject Length: 0.0 >2027 All Years 100,0 100,0
Item Number: 450165 1 District: 05 County: MARIC Phase / Responsible Agency BRDG/RDWY/CONTRACT MAINT Fund D-UNRESTRICTED Code: STATE PRIMARY Item: 450165 1 Totals Project Totals Item Number: 438417 1	Project ON <2023 / MANAGED Proj	Type of Work 2023 BY FDOT FLP: ect Description	100,000 100,000 AVIATION IMPR	PERATIONS JILDINGS APITAL OUT Fiscal Ye 2025 N-MARION OVEMENTS ERVATION	S CENTER LAY 2026 CO AIRPOI S PROJECT	DEMO OF (Pro 2027	OLD >2027 All Years 100,0 100,0 100,0 100,0 Y
Item Number: 450165 1 District: 05 County: MARIC Phase / Responsible Agency BRDG/RDWY/CONTRACT MAINT Fund D-UNRESTRICTED Code: STATE PRIMARY Item: 450165 1 Totals Project Totals Item Number: 438417 1 District: 05 County: MARION	Project ON <2023 / MANAGED Proj	EDESCRIPTION Type of Work 2023 BY FDOT FLP: ect Description	2024 100,000 100,000 100,000 AVIATION ON: MARIO IMPR TION PRES	PERATIONS JILDINGS APITAL OUT Fiscal Ye 2025 N-MARION OVEMENTS ERVATION Fiscal Ye	CO AIRPOIS PROJECT	DEMO OF 0 Pro 2027 RT RUNWA	OLD pject Length: 0.0 >2027 All Years 100,0 100,0 100,0 Y pject Length: 0.0
Item Number: 450165 1 District: 05 County: MARIC Phase / Responsible Agency BRDG/RDWY/CONTRACT MAINT Fund D-UNRESTRICTED Code: STATE PRIMARY Item: 450165 1 Totals Project Totals Item Number: 438417 1 District: 05 County: MARION Phase / Responsible Agency	Project ON <2023 / MANAGED Proj Type of	PLP: ect Description Work: AVIA	2024 100,000 100,000 100,000 AVIATION ON: MARIO IMPR TION PRES	PERATIONS JILDINGS APITAL OUT Fiscal Ye 2025 N-MARION OVEMENTS ERVATION Fiscal Ye	CO AIRPOIS PROJECT	DEMO OF (Pro 2027	OLD >2027 All Years 100,0 100,0 100,0 100,0 Y
Item Number: 450165 1 District: 05 County: MARIC Phase / Responsible Agency BRDG/RDWY/CONTRACT MAINT Fund D-UNRESTRICTED Code: STATE PRIMARY Item: 450165 1 Totals Project Totals Item Number: 438417 1 District: 05 County: MARION Phase / Responsible Agency CAPITAL / RESPONSIBLE AGENCY	Project ON <2023 / MANAGED Proj Type of	PLP: ect Description Work: AVIA	2024 100,000 100,000 100,000 AVIATION ON: MARIO IMPR TION PRES	PERATIONS JILDINGS APITAL OUT Fiscal Ye 2025 N-MARION OVEMENTS ERVATION Fiscal Ye	CO AIRPOIS PROJECT	DEMO OF 0 Pro 2027 RT RUNWA	OLD pject Length: 0.0 >2027 All Years 100,0 100,0 100,0 Y pject Length: 0.0
Item Number: 450165 1 District: 05 County: MARIC Phase / Responsible Agency BRDG/RDWY/CONTRACT MAINT Fund D-UNRESTRICTED Code: STATE PRIMARY Item: 450165 1 Totals Project Totals Item Number: 438417 1 District: 05 County: MARION Phase / Responsible Agency CAPITAL / RESPONSIBLE AGENCY Fund DDR-DISTRICT	Project ON <2023 / MANAGED Proj Type of	PLP: ect Description Work: AVIA	100,000 100,000 100,000 100,000 100,000 TION ON: MARIO IMPR TION PRES	PERATIONS JILDINGS APITAL OUT Fiscal Ye 2025 N-MARION OVEMENTS ERVATION Fiscal Ye 2025	CO AIRPOIS PROJECT	DEMO OF 0 Pro 2027 RT RUNWA	OLD pject Length: 0.0 >2027 All Years 100,0 100,0 100,0 Y >2027 All Years >2027 All Years
Item Number: 450165 1 District: 05 County: MARIC Phase / Responsible Agency BRDG/RDWY/CONTRACT MAINT Fund D-UNRESTRICTED Code: STATE PRIMARY Item: 450165 1 Totals Project Totals Item Number: 438417 1 District: 05 County: MARION Phase / Responsible Agency CAPITAL / RESPONSIBLE AGENCY Fund DDR-DISTRICT Code: DEDICATED REVENUE	Project ON <2023 / MANAGED Proj Type of	PLP: ect Description Work: AVIA	100,000 100,000 100,000 100,000 100,000 AVIATION On: MARIO IMPR TION PRES	PERATIONS JILDINGS APITAL OUT Fiscal Ye 2025 N-MARION OVEMENTS ERVATION Fiscal Ye 2025	CO AIRPOIS PROJECT	DEMO OF 0 Pro 2027 RT RUNWA	OLD pject Length: 0.0 >2027 All Years 100,0 100,0 100,0 Y pject Length: 0.0 >2027 All Years 350,0
Item Number: 450165 1 District: 05 County: MARIC Phase / Responsible Agency BRDG/RDWY/CONTRACT MAINT Fund D-UNRESTRICTED Code: STATE PRIMARY Item: 450165 1 Totals Project Totals Item Number: 438417 1 District: 05 County: MARION Phase / Responsible Agency CAPITAL / RESPONSIBLE AGENCY Fund DDR-DISTRICT Code: DEDICATED REVENUE LF-LOCAL FUNDS	Project ON <2023 / MANAGED Type of <2023 CY NOT AVA	PLP: ect Description Work: AVIA	100,000 100,000 100,000 100,000 100,000 TION PRES 2024 350,000 87,500	PERATION: JILDINGS APITAL OUT Fiscal Ye 2025 N-MARION OVEMENTS ERVATION Fiscal Ye 2025	CO AIRPOIS PROJECT	DEMO OF 0 Pro	OLD pject Length: 0.0 >2027 All Years 100,0 100,0 100,0 2027 All Years 350,0 87,5
Item Number: 450165 1 District: 05	Project ON <2023 / MANAGED Type of <2023 CY NOT AVA	PLP: ect Description Work: AVIA	100,000 100,000 100,000 100,000 100,000 AVIATION On: MARIO IMPR TION PRES 2024 350,000 87,500 437,500	PERATION: JILDINGS APITAL OUT Fiscal Ye 2025 N-MARION OVEMENTS ERVATION Fiscal Ye 2025	CO AIRPOIS PROJECT	DEMO OF 0 Pro	>2027 All Years 100,0 100,0 100,0 100,0
Item Number: 450165 1 District: 05	Project ON <2023 / MANAGED Proj Type of <2023 CY NOT AVA	PLP: ect Description Work: AVIA	100,000 100,000 100,000 100,000 AVIATION On: MARIO IMPR TION PRES 2024 350,000 87,500 437,500	PERATION: JILDINGS APITAL OUT Fiscal Ye 2025 N-MARION OVEMENTS ERVATION Fiscal Ye 2025	CO AIRPOIS PROJECT	DEMO OF 0 Pro	>2027 All Years 100,0 100,0 100,0 100,0
Item Number: 450165 1 District: 05	Project ON <2023 / MANAGED Proj Type of <2023 CY NOT AVA	PLP: ect Description Work: AVIA	100,000 100,000 100,000 100,000 100,000 AVIATION On: MARIO IMPR TION PRES 2024 350,000 87,500 437,500	PERATION: JILDINGS APITAL OUT Fiscal Ye 2025 N-MARION OVEMENTS ERVATION Fiscal Ye 2025	CO AIRPOIS PROJECT	DEMO OF 0 Pro	>2027 All Years 100,0 100,0 100,0 100,0
Item Number: 450165 1 District: 05	Project ON <2023 / MANAGED Proj Type of <2023 CY NOT AVA	Type of Work 2023 BY FDOT FLP: ect Descripti Work: AVIA	100,000 100,000 100,000 100,000 AVIATION On: MARIO IMPR TION PRES 2024 350,000 87,500 437,500 437,500	PERATION: JILDINGS APITAL OUT Fiscal Ye 2025 N-MARION OVEMENTS ERVATION Fiscal Ye 2025	CO AIRPOIS PROJECT	DEMO OF (Pro 2027 RT RUNWA Pro 2027	>2027 All Years 100,0 100,0 100,0 100,0
Item Number: 450165 1 District: 05	Project Project Project	Type of Work 2023 BY FDOT FLP: ect Description Work: AVIA	2024 100,000 100,000 100,000 AVIATION On: MARIO IMPR TION PRES 2024 350,000 87,500 437,500 437,500 MARION A	PERATION: JILDINGS APITAL OUT Fiscal Ye 2025 N-MARION OVEMENTS ERVATION Fiscal Ye 2025	CO AIRPOIS PROJECT Par 2026	DEMO OF (Pro 2027 RT RUNWA Pro 2027	Diect Length: 0.0 >2027 All Years 100,0 100,0 100,0 2027 All Years 350,0 87,5 437,5 437,5 ENTS
Item Number: 450165 1 District: 05	Project Project Project	Type of Work 2023 BY FDOT FLP: ect Descripti Work: AVIA	2024 100,000 100,000 100,000 AVIATION On: MARIO IMPR TION PRES 2024 350,000 87,500 437,500 437,500 MARION A	PERATION: JILDINGS APITAL OUT Fiscal Ye 2025 N-MARION OVEMENTS ERVATION Fiscal Ye 2025	CO AIRPOIS PROJECT Par 2026	DEMO OF (Pro 2027 RT RUNWA Pro 2027	>2027 All Years 100,0 100,0 100,0 100,0
Item Number: 450165 1 District: 05	Project Project Project	Type of Work 2023 BY FDOT FLP: ect Description Work: AVIA	2024 100,000 100,000 100,000 AVIATION On: MARIO IMPR TION PRES 2024 350,000 87,500 437,500 437,500 MARION A	PERATION: JILDINGS APITAL OUT Fiscal Ye 2025 N-MARION OVEMENTS ERVATION FISCAL Ye 2025	CO AIRPOIS PROJECT Par 2026 VEMENT II PROJECT	DEMO OF (Pro 2027 RT RUNWA Pro 2027	Diect Length: 0.0 >2027 All Years 100,0 100,0 100,0 2027 All Years 350,0 87,5 437,5 437,5 ENTS
Item Number: 450165 1 District: 05	Project Type of Project Type of	FLP: ect Description Work: AVIA 2023 BY FDOT FLP: ect Description: Work: AVIA	2024 100,000 100,000 100,000 100,000 MARION On: MARIO IMPR TION PRES 2024 350,000 87,500 437,500 437,500 MARION A TION PRES	PERATIONS JILDINGS APITAL OUT Fiscal Ye 2025 N-MARION OVEMENTS ERVATION Fiscal Ye 2025 JIRFIELD PA ERVATION Fiscal Ye	CO AIRPOIS PROJECT Par VEMENT II PROJECT	Pro 2027 RT RUNWA Pro 2027	2027 All Years 100,0 100,0 100,0 100,0 100,0 2027 All Years 350,0 87,5 437,5 437,5 437,5 ENTS Dject Length: 0.0
Item Number: 450165 1 District: 05	Project Type of Project Type of 2023	FLP: ect Description Work: AVIA 2023 BY FDOT FLP: ect Description: Work: AVIA 2023 Description: Work: AVIA	2024 100,000 100,000 100,000 100,000 MARION On: MARIO IMPR TION PRES 2024 350,000 87,500 437,500 437,500 MARION A TION PRES	PERATIONS JILDINGS APITAL OUT Fiscal Ye 2025 N-MARION OVEMENTS ERVATION Fiscal Ye 2025 JIRFIELD PA ERVATION Fiscal Ye	CO AIRPOIS PROJECT Par VEMENT II PROJECT	DEMO OF (Pro 2027 RT RUNWA Pro 2027	Diect Length: 0.0 >2027 All Years 100,0 100,0 100,0 2027 All Years 350,0 87,5 437,5 437,5 ENTS

Fund DPTO-STATE - PTO Code:				200,000			200,000
FAA-FEDERAL AVIATION ADMIN				2,250,000			2,250,000
LF-LOCAL FUNDS							+ ' '
				50,000			50,000
Phase: CAPITAL Totals				2,500,000			2,500,000
Item: 438427 1 Totals				2,500,000			2,500,000
Project Totals				2,500,000			2,500,000
Item Number: 438477 1 District: 05 County: MARION	-	-	n: MARION-O				NTS ect Length: 0.000
				Fiscal Ye	ear		
Phase / Responsible Agency	<2023	2023	2024	2025	2026	2027	2027 All Years
CAPITAL / MANAGED BY CITY O	F OCALA						
Fund DDR-DISTRICT Code: DEDICATED REVENUE					520,000		520,000
FAA-FEDERAL AVIATION					E 950 000		E 950 000
ADMIN					5,850,000		5,850,000
LF-LOCAL FUNDS					130,000		130,000
Phase: CAPITAL Totals					6,500,000		6,500,000
Item: 438477 1 Totals					6,500,000		6,500,000
Project Totals					6,500,000	1	6,500,000
Phase / Responsible Agency	<2023	2023	2024	Fiscal Ye	ear 2026	2027	-2027 All Years
CAPITAL / MANAGED BY CITY O		2020	LULT			2027	-ZOZI All Tours
Fund DDR-DISTRICT	OOALA	1					
Code: DEDICATED REVENUE			1,200,000				1,200,000
LF-LOCAL FUNDS			300,000				300,000
Phase: CAPITAL Totals	<u> </u>		1,500,000				1,500,000
Item: 440780 1 Totals			1,500,000			 	1,500,000
Project Totals			1,500,000				1,500,000
	l		1,000,000				1,000,000
Item Number: 444877 1 District: 05 County: MARION	Туре о	-	escription: M. /IATION REVE		RATIONAL		ect Length: 0.000
Phase / Responsible Agency	<2023	2023	2024	2025	2026	2027	2027 All Years
CAPITAL / MANAGED BY CITY O	FOCALA						
Fund DDR-DISTRICT							
Code: DEDICATED REVENUE				1,000,000			1,000,000
LF-LOCAL FUNDS				250,000			250,000
Phase: CAPITAL Totals				1,250,000			1,250,000
Item: 444877 1 Totals				1,250,000			1,250,000
Project Totals				1,250,000			1,250,000
Item Number: 448575 1	Pro	oject Desc	ription: MARI	ON-OCALA	INTL ARFF	BUILDING	
District: 05 County: MARION	l Ty _l	pe of Work	c: AVIATION S	AFETY PR	OJECT	Proj	ect Length: 0.000
				Fiscal Ye	ear		
Phase / Responsible Agency	<2023	2023	2024	2025	2026	2027	2027 All Years
CAPITAL / RESPONSIBLE AGEN	CY NOT AVA	ILABLE					
Fund DDR-DISTRICT							
Code: DEDICATED REVENUE						800,000	800,000
LF-LOCAL FUNDS							
						200,000	200,000
Phase: CAPITAL Totals						200,000 1,000,000	200,000 1,000,000

Fiscal Year	PRT FUEL SYSTEM FIONAL Project Length: 0.000 26 2027 >2027 All Years 250,000 62,500 312,500	tem Number: 449760 1 Project Description: MARION CO AIRPORT FUEL SYSTEM District: 05 County: MARION Type of Work: AVIATION REVENUE/OPERATIONAL Project Length: 0. Fiscal Year	em Number: 449760 1 Project Description: MARION CO AIRPORT FUEL SYSTEM strict: 05 County: MARION Type of Work: AVIATION REVENUE/OPERATIONAL Project Length: (Fiscal Year	n Number: 449760 1 Project Description: MARION CO AIRPORT FUEL SYSTEM trict: 05 County: MARION Type of Work: AVIATION REVENUE/OPERATIONAL Project Length: 0.0 Fiscal Year	m Number: 449760 1 Project Description: MARION CO AIRPORT FUEL SYSTEM strict: 05 County: MARION Type of Work: AVIATION REVENUE/OPERATIONAL Project Length: 0.	em Number: 449760 1 Project Description: MARION CO AIRPORT FUEL SYSTEM Type of Work: AVIATION REVENUE/OPERATIONAL Project Length:	m Number: 449760 1		I	İ	1	I	□ 1 000 000	1	1 000 0	
Project Phase Responsible Agency	Project Length: 0.00 26 2027 >2027 All Years 250,00 62,50 312,50	District: 05 County: MARION Type of Work: AVIATION REVENUE/OPERATIONAL Project Length: 0. Fiscal Year	strict: 05 County: MARION Type of Work: AVIATION REVENUE/OPERATIONAL Project Length: 05 Fiscal Year	trict: 05 County: MARION Type of Work: AVIATION REVENUE/OPERATIONAL Project Length: 0.0	strict: 05 County: MARION Type of Work: AVIATION REVENUE/OPERATIONAL Project Length: 0.	District: 05 County: MARION Type of Work: AVIATION REVENUE/OPERATIONAL Project Length:							1,000,000		1,000,0	
Project Phase Responsible Agency Code: Project Pund DDR-DISTRICT DEDICATED REVENUE DEDIC	Project Length: 0.00 26 2027 >2027 All Years 250,00 62,50 312,50	District: 05 County: MARION Type of Work: AVIATION REVENUE/OPERATIONAL Project Length: 0. Fiscal Year	strict: 05 County: MARION Type of Work: AVIATION REVENUE/OPERATIONAL Project Length: 05 Fiscal Year	trict: 05 County: MARION Type of Work: AVIATION REVENUE/OPERATIONAL Project Length: 0.0	strict: 05 County: MARION Type of Work: AVIATION REVENUE/OPERATIONAL Project Length: 0.	District: 05 County: MARION Type of Work: AVIATION REVENUE/OPERATIONAL Project Length:				4' MAD	1011 00 115	DODT FUE	LOVOTEN			
Fiscal Year	26 2027 >2027 All Years 250,00 62,50 312,50	Fiscal Year	Fiscal Year	Fiscal Year			trict: 05									
Phase Responsible Agency <2023 2023 2024 2025 2026 2027 >2026 >2026 >2027 >202	26 2027 >2027 All Years 250,00 62,50 312,50				Fiscal Voor		00 Ounity: WARION	Type of	f Work: AVIA	ATION REVI	ENUE/OPEI	RATIONAL	Pro	ject Le	ength: 0.0	
Phase Responsible Agency <2023 2023 2024 2025 2026 2027 >2026 >2026 >2027 >2026 >2026 >2027 >2026 >2026 >2027 >2026 >2027 >2026	26 2027 >2027 All Years 250,00 62,50 312,50				Fiscal Voor		г									
CAPITAL / RESPONSIBLE AGENCY NOT AVAILABLE Fund DDR-DISTRICT Code: DEDICATED REVENUE 250,000 LF-LOCAL FUNDS 62,500 Phase: CAPITAL Totals 312,500	250,00 62,50 312,50	Near 1 Page 1 1 1 1 1 1 1 1 1 1 1 1 1 1 1 1 1 1 1		00 / Decreasible Agency 2000 1000												
Fund DDR-DISTRICT Code: DEDICATED REVENUE 250,000 LF-LOCAL FUNDS 62,500 Phase: CAPITAL Totals 312,500	62,50 312,50				ase / Responsible Agency <2023 2023 2024 2025 2026 2027 >2027 All Year					2024	2025	2026	2027	>2027	All Years	
Code: DEDICATED REVENUE 250,000 LF-LOCAL FUNDS 62,500 Phase: CAPITAL Totals 312,500	62,50 312,50					hase / Responsible Agency <2023 2023 2024 2025 2026 2027 >2027 All Ye		Y NOT AVA	ILABLE							
LF-LOCAL FUNDS 62,500 Phase: CAPITAL Totals 312,500	62,50 312,50		Fund DDR-DISTRICT		APITAL / RESPONSIBLE AGENCY NOT AVAILABLE	hase / Responsible Agency <2023 2023 2024 2025 2026 2027 >2027 All Ye										
Phase: CAPITAL Totals 312,500	312,50	Fund DDR-DISTRICT		und DDR-DISTRICT	APITAL / RESPONSIBLE AGENCY NOT AVAILABLE Fund DDR-DISTRICT	hase / Responsible Agency <2023 2023 2024 2025 2026 2027 >2027 All Ye APITAL / RESPONSIBLE AGENCY NOT AVAILABLE Fund DDR-DISTRICT Image: Control of the property of the pr										
· · · · · · · · · · · · · · · · · · ·		Fund DDR-DISTRICT Code: DEDICATED REVENUE 250,000 250,	Code: DEDICATED REVENUE 250,000 250	und DDR-DISTRICT ode: DEDICATED REVENUE 250,000 250,0	APITAL / RESPONSIBLE AGENCY NOT AVAILABLE Fund DDR-DISTRICT code: DEDICATED REVENUE 250,000 250	hase / Responsible Agency <2023 2023 2024 2025 2026 2027 >2027 All Ye APITAL / RESPONSIBLE AGENCY NOT AVAILABLE Fund DDR-DISTRICT Code: DEDICATED REVENUE 250,000 25										
Item: 449760 1 Totals 312 500 312 500	1 1 020 52	Fund DDR-DISTRICT Code: DEDICATED REVENUE 250,000 LF-LOCAL FUNDS 62,500	Code: DEDICATED REVENUE 250,000 250 LF-LOCAL FUNDS 62,500 62	und DDR-DISTRICT ode: DEDICATED REVENUE 250,000 LF-LOCAL FUNDS 62,500	APITAL / RESPONSIBLE AGENCY NOT AVAILABLE	hase / Responsible Agency <2023 2023 2024 2025 2026 2027 >2027 All Ye APITAL / RESPONSIBLE AGENCY NOT AVAILABLE Fund DDR-DISTRICT Code: DEDICATED REVENUE 250,000 25 LF-LOCAL FUNDS 62,500 62,500 62,500 62,500 62,500										
· · · · · · · · · · · · · · · · · · ·		Fund DDR-DISTRICT 250,000 250, Code: DEDICATED REVENUE 250,000 62,500 LF-LOCAL FUNDS 62,500 62, Phase: CAPITAL Totals 312,500 312,	Code: DEDICATED REVENUE 250,000 250 LF-LOCAL FUNDS 62,500 62 Phase: CAPITAL Totals 312,500 312	und DDR-DISTRICT 250,000 ide: DEDICATED REVENUE 250,000 LF-LOCAL FUNDS 62,500 Phase: CAPITAL Totals 312,500 312,500 312,500	APITAL / RESPONSIBLE AGENCY NOT AVAILABLE	hase / Responsible Agency <2023 2023 2024 2025 2026 2027 >2027 All Ye APITAL / RESPONSIBLE AGENCY NOT AVAILABLE Fund DDR-DISTRICT Code: DEDICATED REVENUE 250,000 250,000 25 LF-LOCAL FUNDS 62,500 62,500 312,500 <td rows<="" td=""><td></td><td></td><td></td><td></td><td></td><td></td><td></td><td></td><td></td></td>	<td></td> <td></td> <td></td> <td></td> <td></td> <td></td> <td></td> <td></td> <td></td>									
Project Totals 312,500	312,50	Fund DDR-DISTRICT Code: 250,000 250, LF-LOCAL FUNDS 62,500 62, Phase: CAPITAL Totals 312,500 312, Item: 449760 1 Totals 312,500 312,	Code: DEDICATED REVENUE 250,000 250 LF-LOCAL FUNDS 62,500 62 Phase: CAPITAL Totals 312,500 312 Item: 449760 1 Totals 312,500 312	und DDR-DISTRICT ide: DEDICATED REVENUE 250,000 LF-LOCAL FUNDS 62,500 Phase: CAPITAL Totals 312,500 Item: 449760 1 Totals 312,500 312,500 312,500	APITAL / RESPONSIBLE AGENCY NOT AVAILABLE	Name Responsible Agency <2023 2023 2024 2025 2026 2027 >2027 All Yeta APITAL RESPONSIBLE AGENCY NOT AVAILABLE	Project Totals		312,500						312,5	
		Fund DDR-DISTRICT 250,000 Code: DEDICATED REVENUE 250,000 LF-LOCAL FUNDS 62,500 Phase: CAPITAL Totals 312,500 Item: 449760 1 Totals 312,500 312,500 312,500	Code: DEDICATED REVENUE 250,000 250 LF-LOCAL FUNDS 62,500 62 Phase: CAPITAL Totals 312,500 312 Item: 449760 1 Totals 312,500 312	und DDR-DISTRICT ide: DEDICATED REVENUE 250,000 LF-LOCAL FUNDS 62,500 Phase: CAPITAL Totals 312,500 Item: 449760 1 Totals 312,500 312,500 312,500	APITAL / RESPONSIBLE AGENCY NOT AVAILABLE	Name Responsible Agency <2023 2023 2024 2025 2026 2027 >2027 All Yeta APITAL RESPONSIBLE AGENCY NOT AVAILABLE										
Item Number: 449774 1 Project Description: MARION COUNTY AIRPORT HANGAR		Fund DDR-DISTRICT 250,000 250, Code: DEDICATED REVENUE 250,000 62, LF-LOCAL FUNDS 62,500 62, Phase: CAPITAL Totals 312,500 312, Item: 449760 1 Totals 312,500 312, Project Totals 312,500 312,	DEDICATED REVENUE 250,000 250	und DDR-DISTRICT ide: DEDICATED REVENUE 250,000 LF-LOCAL FUNDS 62,500 Phase: CAPITAL Totals 312,500 Item: 449760 1 Totals 312,500 Project Totals 312,500 312,5	APITAL / RESPONSIBLE AGENCY NOT AVAILABLE	Nase Responsible Agency <2023 2023 2024 2025 2026 2027 >2027 All Yeta APITAL RESPONSIBLE AGENCY NOT AVAILABLE	ก Number: 449774 1	Pro	oject Descrip	ption: MAR	ION COUNT	TY AIRPOR	T HANGAR			
District: 05 County: MARION Type of Work: AVIATION REVENUE/OPERATIONAL Project	AIKPUKT HANGAK	Fund DDR-DISTRICT 250,000 250, Code: DEDICATED REVENUE 250,000 62, LF-LOCAL FUNDS 62,500 312, Phase: CAPITAL Totals 312,500 312, Item: 449760 1 Totals 312,500 312, Project Totals 312,500 312,	DEDICATED REVENUE 250,000 250	und DDR-DISTRICT ide: DEDICATED REVENUE 250,000 LF-LOCAL FUNDS 62,500 Phase: CAPITAL Totals 312,500 Item: 449760 1 Totals 312,500 Project Totals 312,500 312,5	APITAL / RESPONSIBLE AGENCY NOT AVAILABLE	Nase Responsible Agency <2023 2023 2024 2025 2026 2027 >2027 All Yeta APITAL RESPONSIBLE AGENCY NOT AVAILABLE	trict: 05 County: MARION	Type of	f Work: AVIA	ATION REVI	ENUE/OPEI	RATIONAL	Pro	ject Le	ength: 0.0	
		Fund DDR-DISTRICT Code: 250,000 250,000 LF-LOCAL FUNDS 62,500 62, Phase: CAPITAL Totals 312,500 312, Item: 449760 1 Totals 312,500 312, Project Totals 312,500 312, Item Number: 449774 1 Project Description: MARION COUNTY AIRPORT HANGAR	DEDICATED REVENUE 250,000 250	und DDR-DISTRICT 250,000 250,0 ide: DEDICATED REVENUE 250,000 LF-LOCAL FUNDS 62,500 62,5 Phase: CAPITAL Totals 312,500 312,5 Item: 449760 1 Totals 312,500 312,5 Project Totals 312,500 312,5 In Number: 449774 1 Project Description: MARION COUNTY AIRPORT HANGAR	APITAL / RESPONSIBLE AGENCY NOT AVAILABLE	Name Responsible Agency <2023 2023 2024 2025 2026 2027 >2027 All Yeta APITAL RESPONSIBLE AGENCY NOT AVAILABLE	-							-	•	
Fiscal Year		Fund DDR-DISTRICT Code: 250,000 250,000 LF-LOCAL FUNDS 62,500 62, Phase: CAPITAL Totals 312,500 312, Item: 449760 1 Totals 312,500 312, Project Totals 312,500 312, Item Number: 449774 1 Project Description: MARION COUNTY AIRPORT HANGAR	DEDICATED REVENUE 250,000 250	und DDR-DISTRICT 250,000 250,0 ide: DEDICATED REVENUE 250,000 LF-LOCAL FUNDS 62,500 62,5 Phase: CAPITAL Totals 312,500 312,5 Item: 449760 1 Totals 312,500 312,5 Project Totals 312,500 312,5 In Number: 449774 1 Project Description: MARION COUNTY AIRPORT HANGAR	APITAL / RESPONSIBLE AGENCY NOT AVAILABLE	Name Responsible Agency <2023 2023 2024 2025 2026 2027 >2027 All Yeta APITAL RESPONSIBLE AGENCY NOT AVAILABLE	Γ				Fiscal Y	ear				
Phase / Responsible Agency <2023 2023 2024 2025 2026 2027 >202	FIONAL Project Length: 0.00	Fund DDR-DISTRICT Code: 250,000 250,000 250,000 250,000 62,500 62,500 312,500 </td <td> DEDICATED REVENUE 250,000 250</td> <td>und ode: DDR-DISTRICT ode: 250,000 250,000 250,000 250,000 250,000 250,000 62,500 62,500 62,500 312,500</td> <td> APITAL / RESPONSIBLE AGENCY NOT AVAILABLE</td> <td> Nase Responsible Agency <2023 2023 2024 2025 2026 2027 >2027 All Yeth APITAL RESPONSIBLE AGENCY NOT AVAILABLE </td> <td>ase / Responsible Agency</td> <td><2023</td> <td>2023</td> <td>2024</td> <td>2025</td> <td>2026</td> <td>2027</td> <td>>2027</td> <td>All Years</td>	DEDICATED REVENUE 250,000 250	und ode: DDR-DISTRICT ode: 250,000 250,000 250,000 250,000 250,000 250,000 62,500 62,500 62,500 312,500	APITAL / RESPONSIBLE AGENCY NOT AVAILABLE	Nase Responsible Agency <2023 2023 2024 2025 2026 2027 >2027 All Yeth APITAL RESPONSIBLE AGENCY NOT AVAILABLE	ase / Responsible Agency	<2023	2023	2024	2025	2026	2027	>2027	All Years	
	FIONAL Project Length: 0.00	Fund DDR-DISTRICT Code: 250,000 250, 250, 250, 250, 250, 250, 250, 250,	DEDICATED REVENUE 250,000 256 250	und DDR-DISTRICT 250,000 250,0 bde: DEDICATED REVENUE 250,000 62,5 LF-LOCAL FUNDS 62,500 62,5 Phase: CAPITAL Totals 312,500 312,5 Item: 449760 1 Totals 312,500 312,5 Project Totals 312,500 312,5 In Number: 449774 1 Project Description: MARION COUNTY AIRPORT HANGAR Type of Work: AVIATION REVENUE/OPERATIONAL Project Length: 0.0 Fiscal Year	NOTE CONTINUE CO	Name Responsible Agency <2023 2023 2024 2025 2026 2027 >2027 All Yeth APITAL RESPONSIBLE AGENCY NOT AVAILABLE		Y NOT AVA	ILABLE		•					
	FIONAL Project Length: 0.00	Fund DDR-DISTRICT Code: 250,000 250,000 LF-LOCAL FUNDS 62,500 62, Phase: CAPITAL Totals 312,500 312, Item: 449760 1 Totals 312,500 312, Project Totals 312,500 312, Item Number: 449774 1 Project Description: MARION COUNTY AIRPORT HANGAR District: 05 County: MARION Fiscal Year	DEDICATED REVENUE 250,000 256 LF-LOCAL FUNDS 62,500 312 Phase: CAPITAL Totals 312,500 312 Item: 449760 1 Totals 312,500 312 Project Totals 312,500 312 Project Totals 312,500 312 Project Totals 70 Project Description: MARION COUNTY AIRPORT HANGAR Strict: 05 County: MARION Type of Work: AVIATION REVENUE/OPERATIONAL Project Length: 0 Fiscal Year 1 All Year 1 Project Description: MARION Project Length: 0 Project Length	DDR-DISTRICT DEDICATED REVENUE 250,000	Project Description: MARION COUNTY AIRPORT HANGAR Strict: 05 County: MARION Type of Work: AVIATION REVENUE County: MARION County County: Marion	Name Responsible Agency <2023 2023 2024 2025 2026 2027 >2027 All Yeth APITAL RESPONSIBLE AGENCY NOT AVAILABLE										
	FIONAL Project Length: 0.00	Fund DDR-DISTRICT 250,000 250, 250	DEDICATED REVENUE 250,000 256 LF-LOCAL FUNDS 62,500 312 Phase: CAPITAL Totals 312,500 312 Item: 449760 1 Totals 312,500 312 Project Totals 312,500 72 Project Description: MARION COUNTY AIRPORT HANGAR Strict: 05 County: MARION Type of Work: AVIATION REVENUE/OPERATIONAL Project Length: 0 P	und DDR-DISTRICT 250,000 250,000 LF-LOCAL FUNDS 62,500 62,5 Phase: CAPITAL Totals 312,500 312,5 Item: 449760 1 Totals 312,500 312,5 Project Totals 312,500 312,5 In Number: 449774 1 Project Description: MARION COUNTY AIRPORT HANGAR Project Length: 0.0 In Number: 449774 1 Type of Work: AVIATION REVENUE/OPERATIONAL Project Length: 0.0 Fiscal Year Fiscal Year Isse / Responsible Agency <2023	APITAL / RESPONSIBLE AGENCY NOT AVAILABLE	Name Responsible Agency <2023 2024 2025 2026 2027 >2027 All Yest APITAL RESPONSIBLE AGENCY NOT AVAILABLE					1,237,596				1,237,5	
DPTO-STATE - PTO 762,404	Project Length: 0.00	Fund DDR-DISTRICT 250,000 250, 250	DEDICATED REVENUE 250,000 256 LF-LOCAL FUNDS 62,500 312 Phase: CAPITAL Totals 312,500 312 Item: 449760 1 Totals 312,500 312 Project Totals 312,500 312	DDR-DISTRICT DEDICATED REVENUE 250,000	NOT A COUNTY COUN	Nase Responsible Agency <2023 2023 2024 2025 2026 2027 >2027 All Yeth April All Agency <2023 2023 2024 2025 2026 2027 >2027 All Yeth April All Agency <2023 2023 2024 2025 2026 2027 >2027 All Yeth April All Agency <2023 2024 2025 2026 2027 >2027 All Yeth April All Agency <2023 2024 2025 2026 2027 >2027 All Yeth April All Agency <2023 2024 2025 2026 2027 >2027 All Yeth April All Agency <2023 2023 2024 2025 2026 2027 >2027 All Yeth April All Agency <2023 2023 2024 2025 2026 2027 >2027 All Yeth April All Agency <2023 2023 2024 2025 2026 2027 >2027 All Yeth April All Agency <2023 2024 2025 2026 2027 >2027 All Yeth April All Agency <2023 2024 2025 2026 2027 >2027 All Yeth April All Agency <2023 2024 2025 2026 2027 >2027 All Yeth April All Agency <2023 2024 2025 2026 2027 >2027 All Yeth April All Agency <2023 2024 2025 2026 2027 >2027 All Yeth April All Agency <2023 2024 2025 2026 2027 >2027 All Yeth April All Agency <2023 2024 2025 2026 2027 >2027 All Yeth April All Agency <2023 2024 2025 2026 2027 >2027 All Yeth April All Agency <2023 2024 2025 2026 2027 >2027 All Yeth April All Agency <2025 2026 2027 >2027 All Yeth April All Agency <2025 2026 2027 >2027 All Yeth April All Agency <2025 2026 2027 >2027 All Yeth April All Agency <2025 2026 2027 >2027 All Yeth April <2025 2026 2027 >2027 All Yeth April All Agency <2025 2026 2027 >2027 All Yeth April All Agency <2025 2026 2027 >2027 All Yeth April <2025 2026 2027 >2027 All Yeth April <2025 2026 2027 >2027 All Yeth April <2025 2026 2027 >2026 2027 >2027 All Yeth April <2025 2026 2027 >2026 <2026 2027 >2026 2027 >2026 <2027 >2027 All Yeth	DPTO-STATE - PTO				762,404					
	Project Length: 0.00 26 2027 >2027 All Years	Fund DDR-DISTRICT 250,000 250, 250	DEDICATED REVENUE 250,000 256 250 256 250 256	und DDR-DISTRICT 250,000 250,000 LF-LOCAL FUNDS 62,500 62,5 Phase: CAPITAL Totals 312,500 312,5 Item: 449760 1 Totals 312,500 312,5 Project Totals 312,500 312,5 In Number: 449774 1 Project Description: MARION COUNTY AIRPORT HANGAR Type of Work: AVIATION REVENUE/OPERATIONAL Project Length: 0.0 In See / Responsible Agency <2023	APITAL / RESPONSIBLE AGENCY NOT AVAILABLE	Name Responsible Agency <2023 2024 2025 2026 2027 >2027 All Yeth APITAL RESPONSIBLE AGENCY NOT AVAILABLE	LF-LOCAL FUNDS									
	Project Length: 0.00 26 2027 >2027 All Years 1,237,59 762,40	Fund DDR-DISTRICT 250,000 250, 250	DEDICATED REVENUE 250,000 256 LF-LOCAL FUNDS 62,500 312 Phase: CAPITAL Totals 312,500 312 Item: 449760 1 Totals 312,500 312 Project Totals 312,500 312	Unid DDR-DISTRICT	Code DEDICATED REVENUE 250,000 250	Name										
	Project Length: 0.00 26 2027 >2027 All Years 1,237,59 762,40 500,00	Fund DDR-DISTRICT 250,000 250, 250	DEDICATED REVENUE 250,000 256 250 256 250 256 250 256 250 256 250 256 250 256	DR-DISTRICT 250,000	APITAL / RESPONSIBLE AGENCY NOT AVAILABLE	Name Responsible Agency <2023 2023 2024 2025 2026 2027 >2027 All Year					2.500.000				2.500. 0	
	Project Length: 0.00 26 2027 >2027 All Years 1,237,59 762,40 500,00 2,500,00	Fund DDR-DISTRICT 250,000 250, 2500,	DEDICATED REVENUE 250,000 256	DR-DISTRICT 250,000	APITAL / RESPONSIBLE AGENCY NOT AVAILABLE	Name Responsible Agency <2023 2023 2024 2025 2026 2027 >2027 All Year	וסנמוא ו איניסדו									
Project Totals 2 500 000	Project Length: 0.00 26 2027 >2027 All Years 1,237,59	Fund DDR-DISTRICT 250,000 250, 2500,	DEDICATED REVENUE 250,000 256	DR-DISTRICT 250,000 250,000 250,000 250,000 250,000 250,000 250,000 250,000 250,000 250,000 250,000 250,000 250,000 250,000 250,000 250,000 250,000 250,0000 250,000 250,000 250,000 250,000 250,000 250,000 2500,00	APITAL / RESPONSIBLE AGENCY NOT AVAILABLE	Name Responsible Agency					2,500,000				2,500,0	
DEVELOPMENT	Project Length: 0.00 26 2027 >2027 All Years 1,237,59 762,40 500,00 2,500,00 2,500,00 2,500,00 2,500,00 2,500,00 1,	Fund DDR-DISTRICT 250,000 250, 250	DEDICATED REVENUE 250,000 250	DR-DISTRICT DEDICATED REVENUE 250,000	APITAL / RESPONSIBLE AGENCY NOT AVAILABLE	Name Responsible Agency <2023 2023 2024 2025 2026 2027 >2027 All Yeta	Project Totals m Number: 449858 1	•	•	DEV	2,500,000 2,500,000 / OCALA IN ELOPMENT	NTERNATIO			2,500,0 2,500,0	
Item Number: 449858 1 Project Description: MARION / OCALA INTERNATIONAL HANGER DEVELOPMENT District: 05 County: MARION Type of Work: AVIATION CAPACITY PROJECT Project	Project Length: 0.00 26 2027 >2027 All Years 1,237,59 762,40 500,00 2,500,00 2,500,00 2,500,00 3,500,00 4,500,00 5,500,00 7,500,00 7,500,00 8,500,00 9,500,00 1,000 1,	Fund DDR-DISTRICT Code: DEDICATED REVENUE 250,000 250,	DEDICATED REVENUE 250,000 250	Description	NPITAL / RESPONSIBLE AGENCY NOT AVAILABLE	Name Responsible Agency 2023 2023 2024 2025 2026 2027 >2027 All Yero	Project Totals m Number: 449858 1	•	•	DEV	2,500,000 2,500,000 I / OCALA IN ELOPMENT APACITY PR	TERNATIC ROJECT			2,500,0 2,500,0	
Item Number: 449858 1 Project Description: MARION / OCALA INTERNATIONAL HANGER DEVELOPMENT Type of Work: AVIATION CAPACITY PROJECT Project Fiscal Year	Project Length: 0.00 26 2027 >2027 All Years 1,237,59 762,40 500,00 2,500,00 2,500,00 2,500,00 2,500,00 2,500,00 ERNATIONAL HANGER JECT Project Length: 0.00	Project Description: MARION COUNTY AIRPORT HANGAR Project Length: 0.	DEDICATED REVENUE 250,000 256	Unid DDR-DISTRICT DEDICATED REVENUE 250,000 250,000 250,000 250,000 250,000 250,000 250,000 250,000 250,000 250,000 250,000 2500,000	APITAL / RESPONSIBLE AGENCY NOT AVAILABLE	Name Responsible Agency <2023 2023 2024 2025 2026 2027 >2027 All Yero	Project Totals m Number: 449858 1 strict: 05 County: MARION	Туре	e of Work: A	DEV	2,500,000 2,500,000 I / OCALA IN ELOPMENT APACITY PI Fiscal Yo	NTERNATIO ROJECT	Pro	ject Le	2,500,0 2,500,0 ength: 0.0	
Item Number: 449858 1 Project Description: MARION / OCALA INTERNATIONAL HANGER DEVELOPMENT District: 05 County: MARION Type of Work: AVIATION CAPACITY PROJECT Project Fiscal Year Phase / Responsible Agency <2023 2023 2024 2025 2026 2027 >2026	Project Length: 0.00 26 2027 >2027 All Years 1,237,59 762,40 500,00 2,500,00 2,500,00 2,500,00 ERNATIONAL HANGER Froject Length: 0.00	Fund DDR-DISTRICT Code: DEDICATED REVENUE 250,000 62,500,000 62,500,000 62,	Code DEDICATED REVENUE 250,000 250	Lind DDR-DISTRICT DEDICATED REVENUE 250,000 250,0	PITAL / RESPONSIBLE AGENCY NOT AVAILABLE	Name Responsible Agency <2023 2023 2024 2025 2026 2027 >2027 All Ye	Project Totals m Number: 449858 1 strict: 05 County: MARION ase / Responsible Agency	Туре <2023	e of Work: A	DEV	2,500,000 2,500,000 I / OCALA IN ELOPMENT APACITY PI Fiscal Yo	NTERNATIO ROJECT	Pro	ject Le	2,500,0 2,500,0 ength: 0.0	
Item Number: 449858 1 Project Description: MARION / OCALA INTERNATIONAL HANGER DEVELOPMENT District: 05 County: MARION Type of Work: AVIATION CAPACITY PROJECT Project Fiscal Year Phase / Responsible Agency <2023 2023 2024 2025 2026 2027 >2026 >2027 >2026 >2027 >	Project Length: 0.00 26 2027 >2027 All Years 1,237,59 762,40 500,00 2,500,00 2,500,00 2,500,00 ERNATIONAL HANGER JECT Project Length: 0.00	Project Description: MARION COUNTY AIRPORT HANGAR Project Length: 0.	Code: DEDICATED REVENUE 250,000 25	DDR-DISTRICT DEDICATED REVENUE 250,000 250,0 62,500 62	NPITAL / RESPONSIBLE AGENCY NOT AVAILABLE	Name Responsible Agency 2023 2023 2024 2025 2026 2027 >2027 All Year	Project Totals m Number: 449858 1 strict: 05 County: MARION ase / Responsible Agency < PITAL / RESPONSIBLE AGENCY	Туре <2023	e of Work: A	DEV	2,500,000 2,500,000 I / OCALA IN ELOPMENT APACITY PI Fiscal Yo	NTERNATIO ROJECT	Pro	ject Le	2,500,0 2,500,0 ength: 0.0	
Item Number: 449858 1 Project Description: MARION / OCALA INTERNATIONAL HANGER DEVELOPMENT District: 05 County: MARION Type of Work: AVIATION CAPACITY PROJECT Project Fiscal Year Phase / Responsible Agency <2023 2023 2024 2025 2026 2027 >202 CAPITAL / RESPONSIBLE AGENCY NOT AVAILABLE Fund DDR-DISTRICT	Project Length: 0.00 26 2027 >2027 All Years 1,237,59 762,40 500,00 2,500,00 2,500,00 2,500,00 ERNATIONAL HANGER Froject Length: 0.00 26 2027 >2027 All Years	Page DEPLICATED REVENUE 250,000 250,	Code: DEDICATED REVENUE 250,000 256 LF-LOCAL FUNDS 62,500 66 EP-LOCAL FUNDS 62,500 311 Item: 449760 1 Totals 312,500 311 Item: 449760 1 Totals 312,500 311 EP-LOCAL FUNDS 312,500 311 EP-LOCAL FUNDS 312,500 311 EP-LOCAL FUNDS 312,500 311 EP-LOCAL FUNDS 2023 2024 2025 2026 2027 Project Length: (10,000 10,000	DDR-DISTRICT DEDICATED REVENUE 250,000 250,0	Internation	Name Responsible Agency 2023 2023 2024 2025 2026 2027 >2027 All Ye	Project Totals m Number: 449858 1 strict: 05 County: MARION ase / Responsible Agency < PITAL / RESPONSIBLE AGENCY Fund DDR-DISTRICT	Туре <2023	2023	DEV VIATION CA 2024	2,500,000 2,500,000 I / OCALA IN ELOPMENT APACITY PI Fiscal Yo	NTERNATIO ROJECT	Pro	ject Le	2,500,0 2,500,0 ength: 0.0	
Item Number: 449858 1 Project Description: MARION / OCALA INTERNATIONAL HANGER DEVELOPMENT District: 05 County: MARION Type of Work: AVIATION CAPACITY PROJECT Project Fiscal Year Phase / Responsible Agency <2023 2023 2024 2025 2026 2027 >202 CAPITAL / RESPONSIBLE AGENCY NOT AVAILABLE Fund DDR-DISTRICT Code: DEDICATED REVENUE 1,500,000	Project Length: 0.00 26 2027 >2027 All Years 1,237,59 762,40 500,00 2,500,00 2,500,00 2,500,00 ERNATIONAL HANGER Froject Length: 0.00 2027 >2027 All Years 1,500,00	Page DEDICATED REVENUE 250,000 250,	Code: DEDICATED REVENUE 250,000 256 LF-LOCAL FUNDS 62,500 66 Phase: CAPITAL Totals 312,500 311 Item: 449760 1 Totals 312,500 311 Project Totals 312,500 311 Project Totals 312,500 311 Project Description: MARION COUNTY AIRPORT HANGAR Strict: 05	DR-DISTRICT 250,000	Internation	Name Responsible Agency 2023 2023 2024 2025 2026 2027 >2027 All Yeapital / RESPONSIBLE AGENCY NOT AVAILABLE	Project Totals m Number: 449858 1 strict: 05 County: MARION ase / Responsible Agency < PITAL / RESPONSIBLE AGENCY Fund DDR-DISTRICT ode: DEDICATED REVENUE	Туре <2023	2023 ILABLE	DEV VIATION CA 2024	2,500,000 2,500,000 I / OCALA IN ELOPMENT APACITY PI Fiscal Yo	NTERNATIO ROJECT	Pro	ject Le	2,500,0 2,500,0 ength: 0.0 All Years	
Item Number: 449858 1 Project Description: MARION / OCALA INTERNATIONAL HANGER DEVELOPMENT District: 05 County: MARION Type of Work: AVIATION CAPACITY PROJECT Project Fiscal Year Phase / Responsible Agency <2023 2023 2024 2025 2026 2027 >202 CAPITAL / RESPONSIBLE AGENCY NOT AVAILABLE Fund DDR-DISTRICT	Project Length: 0.00 26 2027 >2027 All Years 1,237,59 762,40 500,00 2,500,00 2,500,00 2,500,00 2,500,00 2,500,00 2,500,00 2,500,00 2,500,00 375,00 375,00	Pund DDR-DISTRICT 250,000 250, 250	Code: DEDICATED REVENUE 250,000 256 25	Unid DDR-DISTRICT 250,000 250,000 250,000 250,000 2,500,000 2,	Internal Project Pro	Name Responsible Agency 2023 2023 2024 2025 2026 2027 >2027 All Yeap All Yeap	Project Totals m Number: 449858 1 strict: 05 County: MARION ase / Responsible Agency < PITAL / RESPONSIBLE AGENCY Fund DDR-DISTRICT ode: DEDICATED REVENUE LF-LOCAL FUNDS	Туре <2023	2023 IILABLE 1,500,000 375,000	DEV VIATION CA 2024	2,500,000 2,500,000 I / OCALA IN ELOPMENT APACITY PI Fiscal Yo	NTERNATIO ROJECT	Pro	ject Le	2,500,0 2,500,0 ength: 0.0 All Years 1,500,0 375,0	
Item Number: 449858 1 Project Description: MARION / OCALA INTERNATIONAL HANGER DEVELOPMENT District: 05 County: MARION Type of Work: AVIATION CAPACITY PROJECT Project Fiscal Year Phase / Responsible Agency <2023 2023 2024 2025 2026 2027 >202 CAPITAL / RESPONSIBLE AGENCY NOT AVAILABLE Fund DDR-DISTRICT	Project Length: 0.00 26 2027 >2027 All Years 1,237,59 762,40 500,00 2,500,00 2,500,00 2,500,00 2,500,00 2,500,00 2,500,00 2,500,00 1,500,00 375,00 1,875,00	Fund DDR-DISTRICT 250,000 250,	Code: DEDICATED REVENUE 250,000 256	Inde DDR-DISTRICT	PITAL / RESPONSIBLE AGENCY NOT AVAILABLE	Name Responsible Agency <2023 2023 2024 2025 2026 2027 >2027 All Year	Project Totals m Number: 449858 1 strict: 05 County: MARION ase / Responsible Agency < PITAL / RESPONSIBLE AGENCY Fund DDR-DISTRICT ode: DEDICATED REVENUE LF-LOCAL FUNDS Phase: CAPITAL Totals	Type <2023 CY NOT AVA	2023 ILABLE 1,500,000 375,000 1,875,000	DEV VIATION CA 2024	2,500,000 2,500,000 I / OCALA IN ELOPMENT APACITY PI Fiscal Yo	NTERNATIO ROJECT	Pro	ject Le	2,500,0 2,500,0 ength: 0.0 All Years 1,500,0 375,0 1,875,0	
Project Description: MARION / OCALA INTERNATIONAL HANGER DEVELOPMENT District: 05 County: MARION Type of Work: AVIATION CAPACITY PROJECT Project Fiscal Year Phase / Responsible Agency <2023 2023 2024 2025 2026 2027 >202 CAPITAL / RESPONSIBLE AGENCY NOT AVAILABLE Fund DDR-DISTRICT	Project Length: 0.00 26 2027 >2027 All Years 1,237,59 762,40 500,00 2,500,00 2,500,00 2,500,00 2,500,00 2,500,00 2,500,00 2,500,00 1,500,00 375,00 1,875,00	Fund DDR-DISTRICT 250,000 250,	Code: DEDICATED REVENUE 250,000 256	Inde DDR-DISTRICT	PITAL / RESPONSIBLE AGENCY NOT AVAILABLE	Name Responsible Agency <2023 2023 2024 2025 2026 2027 >2027 All Year	Project Totals m Number: 449858 1 strict: 05 County: MARION ase / Responsible Agency < PITAL / RESPONSIBLE AGENCY Fund DDR-DISTRICT ode: DEDICATED REVENUE LF-LOCAL FUNDS Phase: CAPITAL Totals	Type <2023 CY NOT AVA	2023 ILABLE 1,500,000 375,000 1,875,000	DEV VIATION CA 2024	2,500,000 2,500,000 I / OCALA IN ELOPMENT APACITY PI Fiscal Yo	NTERNATIO ROJECT	Pro	ject Le	2,500,0 2,500,0 ength: 0.0 All Years 1,500,0 375,0 1,875,0	
Project Description: MARION / OCALA INTERNATIONAL HANGER DEVELOPMENT District: 05	Project Length: 0.00 26 2027 >2027 All Years 1,237,59 762,40 500,00 2,500,00 2,500,00 2,500,00 2,500,00 2,500,00 2,500,00 2,500,00 1,500,00 1,875,00 1,875,00 1,875,00	Pund DDR-DISTRICT 250,000 250, 250	Code: DEDICATED REVENUE 250,000 256 LF-LOCAL FUNDS 62,500 65 65 Phase: CAPITAL Totals 312,500 311 Item: 449760 1 Totals 312,500 312,500 311 Item: 449761 1 Totals 312,500 312,500 311 Item: 449774 1	Und DDR-DISTRICT	PITAL / RESPONSIBLE AGENCY NOT AVAILABLE 250,000 250	Name Responsible Agency <2023 2023 2024 2025 2026 2027 >2027 All Year	Project Totals m Number: 449858 1 strict: 05 County: MARION ase / Responsible Agency < PITAL / RESPONSIBLE AGENCY fund DDR-DISTRICT ode: DEDICATED REVENUE LF-LOCAL FUNDS Phase: CAPITAL Totals Item: 449858 1 Totals	Type <2023 CY NOT AVA	2023 ILABLE 1,500,000 375,000 1,875,000 1,875,000 1,875,000	DEV VIATION CA 2024	2,500,000 2,500,000 I / OCALA IN ELOPMENT APACITY PI Fiscal Yo	NTERNATIO ROJECT	Pro	ject Le	2,500,0 2,500,0 ength: 0.0 All Years 1,500,0 375,0 1,875,0 1,875,0	
Project Description: MARION / OCALA INTERNATIONAL HANGER DEVELOPMENT District: 05	Project Length: 0.00 26 2027 >2027 All Years 1,237,59 762,40 500,00 2,500,00 2,500,00 2,500,00 2,500,00 2,500,00 1,500,00 375,00 1,875,00 1,875,00	Pund DDR-DISTRICT 250,000 250, 250	Code: DEDICATED REVENUE 250,000 256 LF-LOCAL FUNDS 62,500 65 65 Phase: CAPITAL Totals 312,500 311 Item: 449760 1 Totals 312,500 312,500 311 Item: 449761 1 Totals 312,500 312,500 311 Item: 449774 1	Und DDR-DISTRICT	PITAL / RESPONSIBLE AGENCY NOT AVAILABLE 250,000 250	Name Responsible Agency <2023 2023 2024 2025 2026 2027 >2027 All Year	Project Totals m Number: 449858 1 strict: 05 County: MARION ase / Responsible Agency < PITAL / RESPONSIBLE AGENCY fund DDR-DISTRICT ode: DEDICATED REVENUE LF-LOCAL FUNDS Phase: CAPITAL Totals Item: 449858 1 Totals	Type <2023 CY NOT AVA	2023 ILABLE 1,500,000 375,000 1,875,000 1,875,000 1,875,000	DEV VIATION CA 2024	2,500,000 2,500,000 I / OCALA IN ELOPMENT APACITY PI Fiscal Yo	NTERNATIO ROJECT	Pro	ject Le	2,500,0 2,500,0 ength: 0.0 All Years 1,500,0 375,0 1,875,0 1,875,0	
Project Description: MARION / OCALA INTERNATIONAL HANGER DEVELOPMENT District: 05	Project Length: 0.00 26 2027 >2027 All Years 1,237,59 762,40 500,00 2,500,00 2,500,00 2,500,00 2,500,00 2,500,00 1,500,00 375,00 1,875,00 1,875,00 1,875,00	Fund DDR-DISTRICT 250,000 250, 250	Code: DEDICATED REVENUE 250,000 256 LF-LOCAL FUNDS 62,500 66 62,500 312,500,500 32,500,50	Und DDR-DISTRICT	Internal DR-DISTRICT	Name Responsible Agency 2023 2023 2024 2025 2026 2027 >2027 All Year	Project Totals m Number: 449858 1 strict: 05	Type <2023 CY NOT AVA	2023 ILABLE 1,500,000 375,000 1,875,000 1,875,000 1,875,000 FLP:	DEV VIATION CA 2024 TRANSIT	2,500,000 2,500,000 I / OCALA IN ELOPMENT APACITY PI Fiscal Yo 2025	TERNATIO ROJECT ear 2026	2027	>2027	2,500,0 2,500,0 ength: 0.0 All Years 1,500,0 375,0 1,875,0 1,875,0	
Project Description: MARION / OCALA INTERNATIONAL HANGER DEVELOPMENT District: 05	Project Length: 0.00 26 2027 >2027 All Years 1,237,59 762,40 500,00 2,500,00 2,500,00 2,500,00 2,500,00 2,500,00 2,500,00 1,500,00 1,875,00 1,875,00 1,875,00 1,875,00 N URB.CAP/OPER. FIXED	Fund DDR-DISTRICT 250,000 250, 250	Code: DEDICATED REVENUE 250,000 256 LF-LOCAL FUNDS 62,500 66 62,500 311 16 16 16 16 16 16 1	Und DDR-DISTRICT	PITAL / RESPONSIBLE AGENCY NOT AVAILABLE	Name Responsible Agency <2023 2023 2024 2025 2026 2027 >2027 All Year	Project Totals m Number: 449858 1 strict: 05	Type <2023 CY NOT AVA	2023 ILABLE 1,500,000 375,000 1,875,000 1,875,000 FLP: escription: S	DEV VIATION CA 2024 TRANSIT SUNTRAN/O	2,500,000 2,500,000 I / OCALA IN ELOPMENT APACITY PR Fiscal You 2025	ROJECT ear 2026	2027	>2027	2,500,0 2,500,0 ength: 0.0 All Years 1,500,0 375,0 1,875,0 1,875,0	
Project Description: MARION / OCALA INTERNATIONAL HANGER DEVELOPMENT District: 05	Project Length: 0.00 26 2027 >2027 All Years 1,237,59 762,40 500,00 2,500,00 2,500,00 2,500,00 2,500,00 2,500,00 1,500,00 1,500,00 1,875,00 1,875,00 1,875,00 1,875,00 1,875,00 1,875,00 1,875,00	Fund DDR-DISTRICT 250,000 250, 250	DEDICATED REVENUE 250,000 256 161 162 162 163 164	Und DDR-DISTRICT	Internation	Name Responsible Agency 2023 2023 2024 2025 2026 2027 >2027 All Year Project Description: MARION COUNTY AIRPORT HANGAR Project Totals 1,237,596	Project Totals m Number: 449858 1 strict: 05	Type <2023 CY NOT AVA Project Do	2023 ILABLE 1,500,000 375,000 1,875,000 1,875,000 FLP: escription: \$	DEV VIATION CA 2024 TRANSIT SUNTRAN/COUTE FTA	2,500,000 2,500,000 I / OCALA IN ELOPMENT APACITY PR Fiscal You 2025 DCALA/MAR SECTION 5	ROJECT ear 2026 RION URB.0	2027 CAP/OPER.	>2027	2,500,0 2,500,0 ength: 0.0 All Years 1,500,0 375,0 1,875,0 1,875,0	
Project Description: MARION / OCALA INTERNATIONAL HANGER DEVELOPMENT	26 2027 >2027 All Years 1,237,59 762,40 500,00 2,5	Fund DDR-DISTRICT 250,000 250, 250	DEDICATED REVENUE 250,000 25 LF-LOCAL FUNDS 62,500 63,500 31; Item: 449760 1 Totals 312,500 31; Item: 449760 1 Totals 312,500 31; Project Description: MARION COUNTY AIRPORT HANGAR 10; Strict: 05 County: MARION Type of Work: AVIATION REVENUE/OPERATIONAL Project Length: (10,000) 10; Project Description: MARION REVENUE/OPERATIONAL Project Length: (10,000) 10; Project DEDICATED REVENUE 1,237,596 1,23; DPTO-STATE - PTO 762,404 76; LF-LOCAL FUNDS 500,000 50; Project Totals 2,500,000 2,50; Project Totals 3,500 3,50; Project Description: MARION / CALA INTERNATIONAL HANGER DEVELOPMENT 1,500,000 1,50; LF-LOCAL FUNDS 375,000 1,80; LF-LOCAL FUNDS 1,875,000 1,80; Project Totals 1,875,000 1,80; LF-LOCAL FUNDS 1,875,000 1,80; LF-LOCAL FUNDS 1,80; LF-	Indic DDR-DISTRICT	Internal Company Com	Name	m Number: 449858 1 strict: 05 County: MARION ase / Responsible Agency < PITAL / RESPONSIBLE AGENCY Fund DDR-DISTRICT ode: DEDICATED REVENUE LF-LOCAL FUNDS Phase: CAPITAL Totals Item: 449858 1 Totals Project Totals m Number: 427188 2 strict: 05 County: MARION	Type <2023 CY NOT AVA Project Do	2023 ILABLE 1,500,000 375,000 1,875,000 1,875,000 FLP: escription: S	DEV VIATION CA 2024 TRANSIT SUNTRAN/C OUTE FTA C CAPITAL FC	2,500,000 2,500,000 1 / OCALA IN ELOPMENT APACITY PR Fiscal You 2025 DCALA/MAR SECTION 5 OR FIXED F	RION URB.C	2027 CAP/OPER.	>2027	2,500,0 2,500,0 ength: 0.0 All Years 1,500,0 375,0 1,875,0 1,875,0	
Project Description: MARION / OCALA INTERNATIONAL HANGER DEVELOPMENT District: 05	26 2027 >2027 All Years 1,237,59 762,40 500,00 2,5	Fund DDR-DISTRICT 250,000 250, 250	DEDICATED REVENUE 250,000 25 LF-LOCAL FUNDS 62,500 63,500 31; Item: 449760 1 Totals 312,500 31; Item: 449760 1 Totals 312,500 31; Project Description: MARION COUNTY AIRPORT HANGAR 10; Strict: 05 County: MARION Type of Work: AVIATION REVENUE/OPERATIONAL Project Length: (10,000) 10; Project Description: MARION REVENUE/OPERATIONAL Project Length: (10,000) 10; Project DEDICATED REVENUE 1,237,596 1,23; DPTO-STATE - PTO 762,404 76; LF-LOCAL FUNDS 500,000 50; Project Totals 2,500,000 2,50; Project Totals 3,500 3,50; Project Description: MARION / CALA INTERNATIONAL HANGER DEVELOPMENT 1,500,000 1,50; LF-LOCAL FUNDS 375,000 1,80; LF-LOCAL FUNDS 1,875,000 1,80; Project Totals 1,875,000 1,80; LF-LOCAL FUNDS 1,875,000 1,80; LF-LOCAL FUNDS 1,80; LF-	Indic DDR-DISTRICT	Internal Company Com	Name	m Number: 449858 1 strict: 05 County: MARION ase / Responsible Agency < PITAL / RESPONSIBLE AGENCY Fund DDR-DISTRICT ode: DEDICATED REVENUE LF-LOCAL FUNDS Phase: CAPITAL Totals Item: 449858 1 Totals Project Totals m Number: 427188 2 strict: 05 County: MARION	Type <2023 CY NOT AVA Project Do	2023 ILABLE 1,500,000 375,000 1,875,000 1,875,000 FLP: escription: S	DEV VIATION CA 2024 TRANSIT SUNTRAN/C OUTE FTA C CAPITAL FC	2,500,000 2,500,000 1 / OCALA IN ELOPMENT APACITY PR Fiscal You 2025 DCALA/MAR SECTION 5 OR FIXED F	RION URB.C	2027 CAP/OPER.	>2027	2,500,0 2,500,0 ength: 0.0 All Years 1,500,0 375,0 1,875,0 1,875,0	
Project Description: MARION / OCALA INTERNATIONAL HANGER DEVELOPMENT District: 05 County: MARION Type of Work: AVIATION CAPACITY PROJECT Project	26 2027 >2027 All Years 1,237,59 762,40 500,00 2,5	Fund DR-DISTRICT	Code	Und DDR-DISTRICT		hase / Responsible Agency <2023 2023 2024 2025 2026 2027 >2027 All Ye APITAL / RESPONSIBLE AGENCY NOT AVAILABLE	m Number: 449858 1 strict: 05 County: MARION ase / Responsible Agency < PITAL / RESPONSIBLE AGENCY Fund DDR-DISTRICT ode: DEDICATED REVENUE LF-LOCAL FUNDS Phase: CAPITAL Totals Item: 449858 1 Totals Project Totals m Number: 427188 2 strict: 05 County: MARION	Type <2023 CY NOT AVA Project Do	2023 ILABLE 1,500,000 375,000 1,875,000 1,875,000 FLP: escription: S	DEV VIATION CA 2024 TRANSIT SUNTRAN/C OUTE FTA C CAPITAL FC	2,500,000 2,500,000 1/OCALA IN ELOPMENT APACITY PR Fiscal You 2025 DCALA/MAF SECTION 5 OR FIXED F DPERATING	RION URB.C 307-2009 ROUTE S AND CAPI	2027 CAP/OPER.	>2027	2,500,0 2,500,0 ength: 0.0 All Years 1,500,0 375,0 1,875,0 1,875,0	
Rem Number: 449858 1 Project Description: MARION / OCALA INTERNATIONAL HANGER DEVELOPMENT District: 05 County: MARION Type of Work: AVIATION CAPACITY PROJECT Project Fiscal Year Phase / Responsible Agency <2023 2023 2024 2025 2026 2027 >202 CAPITAL / RESPONSIBLE AGENCY NOT AVAILABLE Fund DDR-DISTRICT Code: DEDICATED REVENUE LF-LOCAL FUNDS 775,000 Rem: 449858 1 Totals 1,875,000 Rem: 449858 1 Totals 1,875,000 Project Totals 1,875,000 FLP: TRANSIT Project Description: SUNTRAN/OCALA/MARION URB.CAP/OPER. FIXE ROUTE FTA SECTION 5307-2009 District: 05 County: MARION Type of Work: CAPITAL FOR FIXED ROUTE Project Extra Description: AGENCY USES THEIR FUNDS FOR BOTH OPERATING AND CAPITAL.	1,237,59	Fund DDR-DISTRICT 250,000 250, 250	DEDICATED REVENUE 250,000 25 LF-LOCAL FUNDS 62,500 311 Phase: CAPITAL Totals 312,500 311 Project Description: MARION COUNTY AIRPORT HANGAR Type of Work: AVIATION REVENUE/OPERATIONAL Project Length: (1 to 1 t	Und DDR-DISTRICT	INTIAL / RESPONSIBLE AGENCY NOT AVAILABLE	Nase / Responsible Agency	Project Totals m Number: 449858 1 strict: 05	ZY NOT AVA Project Do Type	2023 ILABLE 1,500,000 375,000 1,875,000 1,875,000 FLP: escription: S R(pe of Work:	DEV VIATION CA 2024 TRANSIT SUNTRAN/COUTE FTA CAPITAL FOOR BOTH CO	2,500,000 2,500,000 1/OCALA IN ELOPMENT APACITY PF Fiscal Ye 2025 DCALA/MAF SECTION 5 OR FIXED F DPERATING	RION URB.C 307-2009 ROUTE AND CAPI	2027 CAP/OPER. Pro	>2027	2,500,0 2,500,0 ength: 0.0 All Years 1,500,0 375,0 1,875,0 1,875,0	
Project Description: MARION / OCALA INTERNATIONAL HANGER DEVELOPMENT District: 05	1,237,59	Fund DDR-DISTRICT	DEDICATED REVENUE 250,000 256 LF-LOCAL FUNDS 62,500 311 Prase: CAPITAL Totals 312,500 311 Item: 449760 1 Totals 312,500 311 Project Totals 312,500 311 Strict: 05	Lind DDR-DISTRICT 250,000		Nase / Responsible Agency <2023 2023 2024 2025 2026 2027 >2027 All Ye APITAL / RESPONSIBLE AGENCY NOT AVAILABLE	Project Totals m Number: 449858 1 strict: 05	Type <2023 CY NOT AVA Project Do Typ USES THEI <2023	2023 	DEV VIATION CA 2024 TRANSIT SUNTRAN/COUTE FTA CAPITAL FOOR BOTH CO	2,500,000 2,500,000 1/OCALA IN ELOPMENT APACITY PF Fiscal Ye 2025 DCALA/MAF SECTION 5 OR FIXED F DPERATING	RION URB.C 307-2009 ROUTE AND CAPI	2027 CAP/OPER. Pro	>2027	2,500,0 2,500,0 ength: 0.0 All Years 1,500,0 375,0 1,875,0 1,875,0	
Project Description: MARION / OCALA INTERNATIONAL HANGER DEVELOPMENT District: 05	1,237,59	Fund DR-DISTRICT	DEDICATED REVENUE 250,000 256 LF-LOCAL FUNDS 62,500 311 Phase: CAPITAL Totals 312,500 311 Item: 449760 1 Totals 312,500 311 Project Totals 312,500 311 Item: 449774 1 Project Description: MARION COUNTY AIRPORT HANGAR Strict: 05	und DDR-DISTRICT de: DEDICATED REVENUE		Nase / Responsible Agency	Project Totals m Number: 449858 1 strict: 05	Type <2023 CY NOT AVA Project Do Typ USES THEI <2023	2023 	DEV VIATION CA 2024 TRANSIT SUNTRAN/COUTE FTA CAPITAL FOOR BOTH CO	2,500,000 2,500,000 1/OCALA IN ELOPMENT APACITY PF Fiscal Ye 2025 DCALA/MAF SECTION 5 OR FIXED F DPERATING	RION URB.0 307-2009 ROUTE AND CAPI	2027 CAP/OPER. Pro	>2027	2,500,0 2,500,0 ength: 0.0 All Years 1,500,0 375,0 1,875,0 1,875,0	
Project Description: MARION / OCALA INTERNATIONAL HANGER DEVELOPMENT District: 05	1,237,59	Fund DDR-DISTRICT	DEDICATED REVENUE 250,000 256	Und DDR-DISTRICT		hase / Responsible Agency 2023 2024 2025 2026 2027 >2027 All Ye	Project Totals m Number: 449858 1 strict: 05	Project Do Type VICTOR OF TYPE VICT	2023 	DEV VIATION CA 2024 TRANSIT SUNTRAN/COUTE FTA CAPITAL FOOR BOTH COUTE 2024	2,500,000 2,500,000 1 / OCALA IN ELOPMENT APACITY PF Fiscal Ye 2025 DCALA/MAF SECTION 5 OR FIXED F DPERATING Fiscal Ye 2025	RION URB.C 307-2009 ROUTE AND CAPI	2027 CAP/OPER. Pro TAL.	>2027 FIXED pject Le	2,500,0 2,500,0 2,500,0 ength: 0.0 375,0 1,875,0 1,875,0 ength: 0.0	
Project Description: MARION / OCALA INTERNATIONAL HANGER DEVELOPMENT District: 05 County: MARION Type of Work: AVIATION CAPACITY PROJECT Project	Project Length: 0.00	Fund DDR-DISTRICT	DEDICATED REVENUE 250,000 255 256 262	Und DDR-DISTRICT		Name Responsible Agency 2023 2024 2025 2026 2027 >2027 All Ye APITAL / RESPONSIBLE AGENCY NOT AVAILABLE Fund DDR-DISTRICT 250,000 250	Project Totals m Number: 449858 1 strict: 05	Project Do Type Value of the control of the contro	2023 	DEV VIATION CA 2024 TRANSIT SUNTRAN/COUTE FTA CAPITAL FC OR BOTH CO 2024 2,541,196	2,500,000 2,500,000 1 / OCALA IN ELOPMENT APACITY PR Fiscal YO 2025 DCALA/MAF SECTION 5 OR FIXED F DPERATING Fiscal YO 2025	RION URB.C 307-2009 ROUTE AND CAPI	2027 CAP/OPER. Pro TAL. 2027	>2027 FIXED pject Le	2,500,0 2,500,0 2,500,0 ength: 0.0 375,0 1,875,0 1,875,0 ength: 0.0	
Project Description: MARION / OCALA INTERNATIONAL HANGER DEVELOPMENT District: 05 County: MARION Type of Work: AVIATION CAPACITY PROJECT Project	1,237,59	Fund DOR-DISTRICT	DEDICATED REVENUE 250,000 255	und DDR-DISTRICT de: DEDICATED REVENUE		Name Responsible Agency 2023 2024 2025 2026 2027 >2027 All Ye APITAL / RESPONSIBLE AGENCY NOT AVAILABLE	Project Totals m Number: 449858 1 strict: 05	7ype <2023 CY NOT AVA Project Do Typ USES THEI <2023 N COUNTY T 16,221,737 4,055,434	2023 	DEV VIATION CA 2024 TRANSIT SUNTRAN/COUTE FTA CAPITAL FC OR BOTH CO 2024 2,541,196 635,299	2,500,000 2,500,000 1/OCALA IN ELOPMENT APACITY PR Fiscal Y 2025 DCALA/MAF SECTION 5 OR FIXED F DPERATING Fiscal Y 2025	RION URB.C 307-2009 ROUTE AND CAPI 2026 2,617,431 654,398	2027 CAP/OPER. Pro TAL. 2027 2,617,431 654,398	>2027 FIXED pject Le	2,500,0 2,500,0 2,500,0 ength: 0.0 375,0 1,875,0 1,875,0 4,875,0 ength: 0.0	
Item Number: 449858 1	Project Length: 0.00	Fund DDR-DISTRICT	Dept	und DDR-DISTRICT del DEDICATED REVENUE 250,000 250,000 250,000 62,100 6		hase / Responsible Agency 2023 2024 2025 2026 2027 >2027 All Ye APITAL / RESPONSIBLE AGENCY NOT AVAILABLE Fund DDR-DISTRICT 250,000 225 2026 2027 >2027 All Ye APITAL / RESPONSIBLE AGENCY NOT AVAILABLE 250,000 225 2026 2027 >2027 All Ye APITAL / RESPONSIBLE AGENCY NOT AVAILABLE 250,000 225 2026 2027 >2027 All Ye APITAL / RESPONSIBLE AGENCY NOT AVAILABLE 200,000 225 2026 2027 >2027 All Ye APITAL / RESPONSIBLE AGENCY NOT AVAILABLE 2,500,000 2,55 2,500,0	Project Totals m Number: 449858 1 strict: 05 County: MARION ase / Responsible Agency < PITAL / RESPONSIBLE AGENCY ode: DEDICATED REVENUE LF-LOCAL FUNDS Phase: CAPITAL Totals Item: 449858 1 Totals Project Totals m Number: 427188 2 strict: 05 County: MARION tra Description: AGENCY ase / Responsible Agency < PITAL / MANAGED BY MARION cund FTA-FEDERAL TRANSIT ode: ADMINISTRATION LF-LOCAL FUNDS Phase: CAPITAL Totals	7ype <2023 CY NOT AVA Project Do Type (USES THEI <2023 N COUNTY T 16,221,737 4,055,434 20,277,171	2023 	DEV VIATION CA 2024 TRANSIT SUNTRAN/O OUTE FTA CAPITAL FO OR BOTH C 2024 2,541,196 635,299 3,176,495	2,500,000 2,500,000 1 / OCALA IN ELOPMENT APACITY PR Fiscal You 2025 DCALA/MAR SECTION 5 OR FIXED R DPERATING Fiscal You 2025 2,617,431 654,398 3,271,829	RION URB.C 307-2009 ROUTE 6 AND CAPI ear 2026 2,617,431 654,398 3,271,829	2027 CAP/OPER. Pro TAL. 2027 2,617,431 654,398 3,271,829	>2027 FIXED pject Le	2,500,0 2,500,0 2,500,0 ength: 0.0 375,0 1,875,0 1,875,0 1,875,0 ength: 0.0 All Years	
Project Description: MARION / OCALA INTERNATIONAL HANGER DEVELOPMENT District: 05 County: MARION Type of Work: AVIATION CAPACITY PROJECT Project	Project Length: 0.00 26 2027 >2027 All Years 1,237,59 762,40 500,00 2,500,00 2,500,00 2,500,00 2,500,00 2,500,00 2,500,00 2,500,00 2,500,00 2,500,00 2,500,00 1,875,	Fund DDR-DISTRICT		und DDR-DISTRICT 250,000 250,000 250,000 26,200 312,500	PITAL / RESPONSIBLE AGENCY NOT AVAILABLE	hase / Responsible Agency	Project Totals m Number: 449858 1 strict: 05	7ype <2023 CY NOT AVA Project Do Type (USES THEI <2023 N COUNTY T 16,221,737 4,055,434 20,277,171 20,277,171	2023 	DEV VIATION CA 2024 TRANSIT SUNTRAN/O OUTE FTA CAPITAL FO OR BOTH C 2024 2,541,196 635,299 3,176,495 3,176,495	2,500,000 2,500,000 2,500,000 1 / OCALA IN ELOPMENT APACITY PF Fiscal Y 2025 CCALA/MAF SECTION 5 OR FIXED F DPERATING Fiscal Y 2025 2,617,431 654,398 3,271,829 3,271,829	RION URB.C 307-2009 ROUTE AND CAPI ear 2026 2,617,431 654,398 3,271,829 3,271,829	2027 CAP/OPER. Pro TAL. 2027 2,617,431 654,398 3,271,829 3,271,829	>2027 FIXED oject Le	2,500,0 2,500,0 2,500,0 ength: 0.0 375,0 1,875,0 1,875,0 1,875,0 4,875,0 29,082,4 7,270,7 36,353,1 36,353,1	
· · · · · · · · · · · · · · · · · · ·		DDR-DISTRICT DEDICATED REVENUE 250,000 250,	DEDICATED REVENUE 250,000 250	DDR-DISTRICT DEDICATED REVENUE 250,000 250,0	AL / RESPONSIBLE AGENCY NOT AVAILABLE	Responsible Agency <2023 2023 2024 2025 2026 2027 >2027 All Ye AL / RESPONSIBLE AGENCY NOT AVAILABLE DDR-DISTRICT DEDICATED REVENUE 250,000 25										
Phase: CAPITAL Totals 312,500	312,500	Fund DDR-DISTRICT		und DDR-DISTRICT	APITAL / RESPONSIBLE AGENCY NOT AVAILABLE Fund DDR-DISTRICT	hase / Responsible Agency <2023 2023 2024 2025 2026 2027 >2027 All Ye APITAL / RESPONSIBLE AGENCY NOT AVAILABLE Fund DDR-DISTRICT Image: Control of the property of the pr										
LF-LOCAL FUNDS 62,500 Phase: CAPITAL Totals 312,500	62,50 312,50		Fund DDR-DISTRICT	PITAL / RESPONSIBLE AGENCY NOT AVAILABLE		hase / Responsible Agency <2023 2023 2024 2025 2026 2027 >2027 All Ye										
Code: DEDICATED REVENUE 250,000 LF-LOCAL FUNDS 62,500 Phase: CAPITAL Totals 312,500	62,50 312,50							Y NOT AVA	ILABLE				J.			
CAPITAL / RESPONSIBLE AGENCY NOT AVAILABLE Fund DDR-DISTRICT Code: DEDICATED REVENUE 250,000 LF-LOCAL FUNDS 62,500 Phase: CAPITAL Totals 312,500	62,50 312,50	nase / Responsible Agency <2023 2024 2025 2026 2027 >2027 All Year	nase / Responsible Agency <2023 2023 2024 2025 2026 2027 >2027 All Yea	ise <i>i</i> responsible Agency <2023 2023 2024 2025 2026 2027 >2027 All Years	ase / Responsible Agency <2023 2023 2024 2025 2026 2027 >2027 All Year		ase / Responsible Agency	<2023	2023	2024	2025	2026	2027	>2027	All Years	
CAPITAL / RESPONSIBLE AGENCY NOT AVAILABLE Fund DDR-DISTRICT 250,000 Code: DEDICATED REVENUE 250,000 250,000 250,000 250,000 250,000 250,000 250,000	250,00 62,50 312,50	hara / Day		20 / Decembraible Agency 2002 2002 2004 2005 2007 2007	ı istal Ital	Fiscal Year	Γ				Fiscal Y	ear				
Phase Responsible Agency <2023 2023 2024 2025 2026 2027 >2026 >2026 >2027 >2026 >2026 >2027 >2026 >2026 >2027 >2026 >2027 >2026	26 2027 >2027 All Years 250,00 62,50 312,50				Fical Vaar		July 100	i ypc oi	i Work. Avia	VIIOIVINE VI	LINOL/OI LI	VATIONAL		Joor L	inguii o.c	
Fiscal Year Phase / Responsible Agency <2023 2023 2024 2025 2026 2027 >2026 >2027 >2026 >2027	26 2027 >2027 All Years 250,00 62,50 312,50	Fiscal Year	Fiscal Year	Fiscal Year			County: MARION							iect Le	enath: 0.0	
Fiscal Year Phase / Responsible Agency <2023 2023 2024 2025 2026 2027 >202	26 2027 >2027 All Years 250,00 62,50 312,50	Fiscal Year	Fiscal Year	Fiscal Year			County: MARION							ject l	ength: 0 0	
Fiscal Year hase / Responsible Agency <2023 2023 2024 2025 2026 2027 >2028	26 2027 >2027 All Years 250,0 62,5 312,5	Fiscal Year	Fiscal Year	Fiscal Year			OJ County: MARION							ject Le	ength: 0.0	
hase / Responsible Agency <2023 2023 2024 2025 2026 2027 >202 APITAL / RESPONSIBLE AGENCY NOT AVAILABLE Fund DDR-DISTRICT 250,000 250,00	26 2027 >2027 All Years 250,0 62,5 312,5				Fig.al Voar		oo county: MARION	Type of	f Work: AVIA	ATION REVI	ENUE/OPE	RATIONAL	Pro	ject Le	ength: 0.0	
hase / Responsible Agency <2023 2023 2024 2025 2026 2027 >202 APITAL / RESPONSIBLE AGENCY NOT AVAILABLE Fund DDR-DISTRICT 250,000 250,00	26 2027 >2027 All Years 250,0 62,5 312,5				Fiscal Vear		00 Ounty. WARION	i ype oi	I WOIR. AVIA	ALION KEVI	LINUE/UPEI	VA LIONAL	FIC	/J e ct Le	angui. O.C	
Fiscal Year hase / Responsible Agency <2023 2023 2024 2025 2026 2027 >2028 APITAL / RESPONSIBLE AGENCY NOT AVAILABLE Fund DDR-DISTRICT Code: DEDICATED REVENUE 250,000 LF-LOCAL FUNDS 62,500 Phase: CAPITAL Totals 312,500	26 2027 >2027 All Years 250,0 62,5 312,5	Fiscal Year	Fiscal Year	Fiscal Year										iect Le	enath: 0.0	
Fiscal Year	26 2027 >2027 All Years 250,00 62,50 312,50	Fiscal Year	Fiscal Year	Fiscal Year			SUILL TEST TO SUINES MADION							vione I -	nath. 0 0	
Fiscal Year hase / Responsible Agency <2023 2023 2024 2025 2026 2027 >2028 APITAL / RESPONSIBLE AGENCY NOT AVAILABLE Fund DDR-DISTRICT Code: DEDICATED REVENUE 250,000 LF-LOCAL FUNDS 62,500 Phase: CAPITAL Totals 312,500	26 2027 >2027 All Years 250,0 62,5 312,5	Fiscal Year	Fiscal Year	Fiscal Year			SUBSTITUTE OF STREET							iect I z	anath• ∩ ∩	
hase / Responsible Agency <2023 2023 2024 2025 2026 2027 >202 APITAL / RESPONSIBLE AGENCY NOT AVAILABLE Fund DDR-DISTRICT 250,000 250,00	26 2027 >2027 All Years 250,0 62,5 312,5				Figgal Voor		County: MARION	Type of	f Work: AVIA	ATION REVI	ENUE/OPE	RATIONAL	Pro	ject Le	ength: 0.0	
hase / Responsible Agency <2023 2023 2024 2025 2026 2027 >202 APITAL / RESPONSIBLE AGENCY NOT AVAILABLE Fund DDR-DISTRICT 250,000 250,00	26 2027 >2027 All Years 250,0 62,5 312,5				Fical Vaar			71			- ,			, _ ·	J	
hase / Responsible Agency <2023 2023 2024 2025 2026 2027 >202 APITAL / RESPONSIBLE AGENCY NOT AVAILABLE Fund DDR-DISTRICT 250,000 250,00	26 2027 >2027 All Years 250,0 62,5 312,5				Fical Vasr		oo county: MARION	Type of	f Work: AVIA	ATION REVI	ENUE/OPE	RATIONAL	Pro	ject Le	ength: 0.0	
Fiscal Year	26 2027 >2027 All Years 250,0 62,5 312,5	Fiscal Year	Fiscal Year	Fiscal Year			oo county: MARION							ject Le	ength: 0.0	
Fiscal Year Phase / Responsible Agency <2023 2023 2024 2025 2026 2027 >2026	26 2027 >2027 All Years 250,0 62,5 312,5	Fiscal Year	Fiscal Year	Fiscal Year			COUNTY MARION							ject L	enath• ^ (
Fiscal Year	26 2027 >2027 All Years 250,0 62,5 312,5	Fiscal Year	Fiscal Year	Fiscal Year			COUNTY MARION							ject I 4	enath•∩(
Fiscal Year hase / Responsible Agency <2023 2023 2024 2025 2026 2027 >2028	26 2027 >2027 All Years 250,0 62,5 312,5	Fiscal Year	Fiscal Year	Fiscal Year			COUNTY MARION							ject I 4	enath•∩(
Nase Responsible Agency <2023 2023 2024 2025 2026 2027 >2028	26 2027 >2027 All Years 250,0 62,5 312,5				Fig.al Voar		00 Ounty: MARION	ı ype ol	I WOFK: AVIA	ALION KEVI	LINUE/UPE	VA LIONAL	Pro	Ject Le	angtn: 0.0	
Name Responsible Agency <2023 2023 2024 2025 2026 2027 >2026 >2027 >2026 >2027 >2026 >2027 >2026 >2027 >2026 >2027 >2026 >2027 >2026 >2027 >2026 >2027 >2026 >2027 >2026 >2027 >2026 >2027 >2026 >2027 >2026 >2027 >2026 >2027 >2026 >2027 >2026 >2027 >2026 >2027 >2026 >2027 >2026 >2026 >2027 >2026 >2026 >2027 >2026 >2026 >2027 >2026 >2026 >2027 >2026 >2026 >2027 >2026 >2026 >2027 >2026 >2026 >2027 >2026 >2026 >2027 >2026 >2026 >2027 >2026 >2026 >2027 >2026 >2026 >2027 >2026 >2026 >2027 >2026 >2026 >2027 >2026 >2026 >2027 >2026 >2026 >2027 >2026 >2026 >2027 >2026 >2026 >2027 >2026 >2026 >2027 >2026 >2026 >2026 >2026 >2026 >2026 >2026 >2026 >2026 >2026 >2026 >2026 >2026 >2026 >2026 >2026 >2026 >2026 >2026 >2026 >2026 >2026 >2026 >2026 >2026 >2026 >2026 >2026 >2026 >	26 2027 >2027 All Years 250,0 62,5 312,5				Fig.al Voar		00 County: IVIARION	i ype of	T WORK: AVIA	ATION REVI	ENUE/OPEI	KATIONAL	Pro	ject Le	engtn: 0.0	
Fiscal Year	26 2027 >2027 All Years 250,0 62,5 312,5	Fiscal Year	Fiscal Year	Fiscal Year			oo county: MARION	Type of	f Work: AVIA	ATION REVI	ENUE/OPEI	RATIONAL	Pro	ject Le	ength: 0.0	
Fiscal Year	26 2027 >2027 All Years 250,0 62,5 312,5	Fiscal Year	Fiscal Year	Fiscal Year				Type of	f Work: AVIA	ATION REVI	FNUF/OPFI	RATIONAL	Pro	iect Le	enath: 0.0	
Fiscal Year	26 2027 >2027 All Years 250,0 62,5 312,5	Fiscal Year	Fiscal Year	Fiscal Year			THEFT IS AUSSIE MADION							الممداء		
Fiscal Year	26 2027 >2027 All Years 250,0 62,5 312,5	Fiscal Year	Fiscal Year	Fiscal Year				Type of	f Work: AVIA	ATION REVI	FNUF/OPFI	RATIONAL	Pro	iect Le	enath: 0.0	
Name Responsible Agency <2023 2023 2024 2025 2026 2027 >2026 >2027 >2026 >	26 2027 >2027 All Years 250,0 62,5 312,5				Fiscal Vear			.,,,,						,		
Name Responsible Agency <2023 2023 2024 2025 2026 2027 >2026 >2027 >2028 >2028 >2028 >2028 >2028 >2028 >2028 >2028 >2028 >2028 >2028 >2028 >2028 >2028 >2028 >2028 >2028 >2028 >2028 >2028 >2028 >2028 >2028 >2028 >2028 >2028 >2028 >2028 >2028 >2028 >2028 >2028 >2028 >2028 >2028 >2028 >2028 >2028 >2028 >2028 >2028 >2028 >2028 >2028 >2028 >2028 >2028 >2028 >2028 >2028 >2028 >2028 >2028 >2028 >2028 >2028 >2028 >2028 >2028 >2028 >2028 >2028 >2028 >2028 >2028 >2028 >2028 >2028 >2028 >2028 >2028 >2028 >2028 >2028 >2028 >2028 >2028 >2028 >2028 >2028 >2028 >2028 >2028 >2028 >2028 >2028 >2028 >2028 >2028 >2028 >2028 >2028 >	26 2027 >2027 All Years 250,0 62,5 312,5				Fiscal Voar											
hase / Responsible Agency <2023 2023 2024 2025 2026 2027 >202 APITAL / RESPONSIBLE AGENCY NOT AVAILABLE Fund DDR-DISTRICT 250,000 250,00	26 2027 >2027 All Years 250,0 62,5 312,5				Fical Vaar											
hase / Responsible Agency <2023 2023 2024 2025 2026 2027 >202 APITAL / RESPONSIBLE AGENCY NOT AVAILABLE Fund DDR-DISTRICT 250,000 250,00	26 2027 >2027 All Years 250,0 62,5 312,5				Fiscal Voar											
Nase Responsible Agency <2023 2023 2024 2025 2026 2027 >2026 >2027 >2026 >2027 >2026 >2027 >2026 >2027 >2026 >2027 >2026 >2027 >2026 >2027 >2026 >2027 >2026 >2027 >2026 >2027 >2026 >2027 >2026 >2027 >2026 >2027 >2026 >2027 >2026 >2027 >2026 >2027 >2026 >2027 >2026 >2027 >2026 >2026 >2027 >2026 >2026 >2027 >2026 >2026 >2027 >2026 >2026 >2027 >2026 >2026 >2027 >2026 >2026 >2027 >2026 >2026 >2027 >2026 >2026 >2027 >2026 >2026 >2027 >2026 >2026 >2027 >2026 >2026 >2027 >2026 >2026 >2027 >2026 >2026 >2027 >2026 >2026 >2027 >2026 >2026 >2027 >2026 >2026 >2027 >2026 >2026 >2027 >2026 >2026 >2027 >2026 >2026 >2026 >2027 >2026 >2026 >2026 >2027 >2026 >2026 >2026 >2026 >2026 >2026 >2026 >2026 >2026 >2026 >2026 >2026 >2026 >2026 >2026 >2027 >2026 >2026 >2026 >2026 >2026 >2026 >2026 >2027 >2026 >2026 >2026 >2026 >2026 >2026 >2026 >2026 >2026 >2026 >2026 >2026 >2026 >2026 >2026 >20	26 2027 >2027 All Years 250,0 62,5 312,5				Fiscal Voor		30 Jounty. WARION	i ype oi	T WORK: AVIA	ATION REVI	ENUE/OPE	RATIONAL	Pro	ject Le	ength: O.C	
hase / Responsible Agency <2023 2023 2024 2025 2026 2027 >202 APITAL / RESPONSIBLE AGENCY NOT AVAILABLE Fund DDR-DISTRICT 250,000 250,00	26 2027 >2027 All Years 250,0 62,5 312,5				Fical Vaar											
hase / Responsible Agency	26 2027 >2027 All Years 250,0 62,5 312,5				Figoal Voor		30 County: W/ WOIN	i ypc oi	i Work. Avir	VIIOIVINE VI	LINOL/OI LI	THOMAL		Jeer L	ingtin. o.c	
Name Responsible Agency <2023 2023 2024 2025 2026 2027 >2026 >2027 >2028 >2028 >2028 >2028 >2028 >2028 >2028 >2028 >2028 >2028 >2028 >2028 >2028 >2028 >2028 >2028 >2028 >2028 >2028 >2028 >2028 >2028 >2028 >2028 >2028 >2028 >2028 >2028 >2028 >2028 >2028 >2028 >2028 >2028 >2028 >2028 >2028 >2028 >2028 >2028 >2028 >2028 >2028 >2028 >2028 >2028 >2028 >2028 >2028 >2028 >2028 >2028 >2028 >2028 >2028 >2028 >2028 >2028 >2028 >2028 >2028 >2028 >2028 >2028 >2028 >2028 >2028 >2028 >2028 >2028 >2028 >2028 >2028 >2028 >2028 >2028 >2028 >2028 >2028 >2028 >2028 >2028 >2028 >2028 >2028 >2028 >2028 >2028 >2028 >2028 >2028 >2028 >	26 2027 >2027 All Years 250,0 62,5 312,5				Fical Vasr		OO OOUIILY. IVIAKIUN	i ype oi	t Work: AVIA	ATION REVI	ENUE/OPEI	RATIONAL	Pro	ject Le	engtn: O.C	
Fiscal Year	26 2027 >2027 All Years 250,0 62,5 312,5	Fiscal Year	Fiscal Year	Fiscal Year			County: MARION	Type of	f Work: AVIA	ATION REVI	ENUE/OPEI	RATIONAL	Pro	iect Le	enath: 0.0	
Fiscal Year	26 2027 >2027 All Years 250,0 62,5 312,5	Fiscal Year	Fiscal Year	Fiscal Year			COUNTY MARION	Type of	f Work: A\/IA	TION REVI	ENLIE/OPEI	ΕΔΙΙΟΝΙΔΙ	Pro	iect I d	anath: 0 C	
Fiscal Year	26 2027 >2027 All Years 250,0 62,5 312,5	Fiscal Year	Fiscal Year	Fiscal Year			SUBSTITUTE LIGHT MARION	Type of	f Work: A\/IA	ATION REVI	ENITE/ODE	ΡΑΤΙΟΝΙΑΙ	Dro	viact I d	anath: 0 0	
Fiscal Year	26 2027 >2027 All Years 250,0 62,5 312,5	Fiscal Year	Fiscal Year	Fiscal Year			COUNTY MARION							iect I a	enath. 0 (
Fiscal Year	26 2027 >2027 All Years 250,1 62,1 312,1	Fiscal Year	Fiscal Year	Fiscal Year			WILL US - SHIPMS MADION							vioct I -	nath: 0 '	
Fiscal Year	26 2027 >2027 All Years 250,1 62,1 312,1	Fiscal Year	Fiscal Year	Fiscal Year			THET: US MADION									
Fiscal Year	26 2027 >2027 All Years 250,0 62,5 312,5	Fiscal Year	Fiscal Year	Fiscal Year			SUIGE TO COUNTY MADION							siont I d	nath. ∩ (
Fiscal Year	26 2027 >2027 All Years 250,0 62,5 312,5	Fiscal Year	Fiscal Year	Fiscal Year			COUNTY MARION	Type of	f Work: A\/IA	TION REVI	ENLIE/OPEI	RATIONAL	Pro	iect I e	enath: 0 (
Fiscal Year	26 2027 >2027 All Years 250,0 62,5 312,5	Fiscal Year	Fiscal Year	Fiscal Year				Type of	f Work: AVIA	ATION REVI	FNUF/OPFI	RATIONAL	Pro	iect Le	enath: 0.0	
Name Responsible Agency <2023 2024 2025 2026 2027 >2026	26 2027 >2027 All Years 250,0 62,5 312,5				Fical Vasr	· · · · · · · · · · · · · · · · · · ·	oo county: MARION	Type of	f Work: AVIA	ATION REVI	ENUE/OPEI	RATIONAL	Pro	ject Le	ength: 0.0	
Name Responsible Agency <2023 2024 2025 2026 2027 >2026	26 2027 >2027 All Years 250,0 62,5 312,5				Fignal Vaar		OO County: MARION	Type of	f Work: AVIA	ATION REVI	ENUE/OPEI	RATIONAL	Pro	ject Le	ength: 0.0	
Name Responsible Agency <2023 2023 2024 2025 2026 2027 >2026 >2027 >2026 >2027 >2026 >2027 >2026 >2027 >2026 >2027 >2026 >2027 >2026 >2027 >2026 >2027 >2026 >2027 >2026 >2027 >2026 >2027 >2026 >2027 >2026 >2027 >2026 >2027 >2026 >2027 >2026 >2027 >2026 >2027 >2026 >2027 >2026 >2026 >2027 >2026 >2026 >2027 >2026 >2026 >2027 >2026 >2026 >2027 >2026 >2026 >2027 >2026 >2026 >2027 >2026 >2026 >2027 >2026 >2026 >2027 >2026 >2026 >2027 >2026 >2026 >2027 >2026 >2026 >2027 >2026 >2026 >2027 >2026 >2026 >2027 >2026 >2026 >2027 >2026 >2026 >2027 >2026 >2026 >2027 >2026 >2026 >2027 >2026 >2026 >2027 >2026 >2026 >2026 >2026 >2026 >2026 >2026 >2026 >2026 >2026 >2026 >2026 >2026 >2026 >2026 >2026 >2026 >2026 >2026 >2026 >2026 >2026 >2026 >2026 >2026 >2026 >2026 >2026 >2026 >	26 2027 >2027 All Years 250,1 62,1 312,1				Fig.al Voar		55 Sounty: IVIARION	i ype of	T WORK: AVIA	ATION REVI	ENUE/OPEI	KATIONAL	Pro	ject Le	engtn: 0.0	
Name Responsible Agency <2023 2023 2024 2025 2026 2027 >2026 >2027 >2028 >2028 >2028 >2028 >2028 >2028 >2028 >2028 >2028 >2028 >2028 >2028 >2028 >2028 >2028 >2028 >2028 >2028 >2028 >2028 >2028 >2028 >2028 >2028 >2028 >2028 >2028 >2028 >2028 >2028 >2028 >2028 >2028 >2028 >2028 >2028 >2028 >2028 >2028 >2028 >2028 >2028 >2028 >2028 >2028 >2028 >2028 >2028 >2028 >2028 >2028 >2028 >2028 >2028 >2028 >2028 >2028 >2028 >2028 >2028 >2028 >2028 >2028 >2028 >2028 >2028 >2028 >2028 >2028 >2028 >2028 >2028 >2028 >2028 >2028 >2028 >2028 >2028 >2028 >2028 >2028 >2028 >2028 >2028 >2028 >2028 >2028 >2028 >2028 >2028 >2028 >2028 >	26 2027 >2027 All Years 250,1 62,1 312,1				Fiscal Voor		County: MARION	ı ype ol	I WOLK: AVIA	ALION KEVI	LINUE/UPEI	VA LIONAL	Pro	Ject Le	angtn: 0.0	
Name Responsible Agency <2023 2023 2024 2025 2026 2027 >2026 >2027 >2026 >2027 >2026 >2027 >2026 >2027 >2026 >2027 >2026 >2027 >2026 >2027 >2026 >2027 >2026 >2027 >2026 >2027 >2026 >2027 >2026 >2027 >2026 >2027 >2026 >2027 >2026 >2027 >2026 >2027 >2026 >2027 >2026 >2027 >2026 >2026 >2027 >2026 >2026 >2027 >2026 >2026 >2027 >2026 >2026 >2027 >2026 >2026 >2027 >2026 >2026 >2027 >2026 >2026 >2027 >2026 >2026 >2027 >2026 >2026 >2027 >2026 >2026 >2027 >2026 >2026 >2027 >2026 >2026 >2027 >2026 >2026 >2027 >2026 >2026 >2027 >2026 >2026 >2027 >2026 >2026 >2027 >2026 >2026 >2027 >2026 >2026 >2027 >2026 >2026 >2026 >2026 >2026 >2026 >2026 >2026 >2026 >2026 >2026 >2026 >2026 >2026 >2026 >2026 >2026 >2026 >2026 >2026 >2026 >2026 >2026 >2026 >2026 >2026 >2026 >2026 >2026 >	26 2027 >2027 All Years 250,1 62,1 312,5				Fiscal Vear		Joung: Writion	. , pc 01			_,,,,,,,,,,,,,,,,,,,,,,,,,,,,,,,,,,,,,,	STITOTAL		,,,,,,,,		
Nase Responsible Agency <2023 2023 2024 2025 2026 2027 >2028	26 2027 >2027 All Years 250,0 62,5 312,5				Fiscal Vaar		-									
Nase Responsible Agency <2023 2023 2024 2025 2026 2027 >2028	26 2027 >2027 All Years 250,0 62,5 312,5				Fical Vaar		Journal of Country in Michigan	i ypc o.	1 1101K. 7(VI)	(1101 1 11L11	LITOL/OI LI	O TO TO TO		,,000 =0	inguii o.c	
APITAL / RESPONSIBLE AGENCY NOT AVAILABLE Fund DDR-DISTRICT 250,000 Code: DEDICATED REVENUE 250,000 LF-LOCAL FUNDS 62,500 Phase: CAPITAL Totals 312,500	250,1 62,5 312,5	Name / Park		20 / Decrenciale Agency 2002 2002 2004 2005 2005 2007 2007							Fiscal Y	ear				
Fund DDR-DISTRICT Code: DEDICATED REVENUE 250,000 LF-LOCAL FUNDS 62,500 Phase: CAPITAL Totals 312,500	62,t 312,t	nase / Responsible Agency <2023 2023 2024 2025 2026 2027 >2027 All Year	nase / Responsible Agency <2023 2023 2024 2025 2026 2027 >2027 All Yea	se / responsible Agency <2023 2024 2025 2026 2027 >2027 All Years			ase / Responsible Agency	<2023	2023	2024			2027	>2027	All Years	
CAPITAL / RESPONSIBLE AGENCY NOT AVAILABLE Fund DDR-DISTRICT Code: DEDICATED REVENUE 250,000 LF-LOCAL FUNDS 62,500 Phase: CAPITAL Totals 312,500	250, 62, 312,	Page / Mornoncible Agency 1,0000 local	agen / Poenancible Agency (2000)	19094 19095 19097 19007 19007 19007 19007 19007 19007 19007 19007 19007 19007 19007 19007 19007 19007 19007 19007			aco / Boon - ""		2022	200.1			200-	. 00	VII	
CAPITAL / RESPONSIBLE AGENCY NOT AVAILABLE Fund DDR-DISTRICT Code: DEDICATED REVENUE 250,000 LF-LOCAL FUNDS 62,500 Phase: CAPITAL Totals 312,500	250 62 312	nase / Kesponsible Agency 2002 2002	nase / Responsible Agency 2022 2022	SC / RESPONSIBLE AGENCY 127072 19974 19995 19995 19997 19997			ase / Responsit	<2022	2022	2024			2027	>2	– انام	

District: 05 County: MARION	Туре	of Work: Of					
				Fiscal Y			
Phase / Responsible Agency	<u> </u>	2023	2024	2025	2026	2027	>2027 All Years
OPERATIONS / MANAGED BY OC	CALA	1					
Fund Code: DPTO-STATE - PTO		733,602	755,610	778,278	801,626	825,675	3,894,791
LF-LOCAL FUNDS		733,602					3,895,792
Phase: OPERATIONS Totals						1,651,350	7,790,583
Item: 442455 1 Totals						1,651,350	7,790,583
Project Totals			1,511,220				7,790,583
Item Number: 442460 1 District: 05 County: MARION	-	Description: 53 of Work: OP	311 RURAL	TRANSPO	RTATION		FION Fject Length: 0.000
				Fiscal Y	aar		
Phase / Responsible Agency	<2023	2023	2024	2025		2027	>2027 All Years
OPERATIONS / MANAGED BY MA				2023	2020	LULI	-LULI AII I Cais
DU-STATE	111014 0001	TITINANSI	•				
Fund PRIMARY/FEDERAL							
Code: REIMB			909,849	937,146	965,259	993,939	3,806,193
LF-LOCAL FUNDS			909,849	937,146	965,259	993,939	3,806,193
Phase: OPERATIONS Totals			1,819,698	1,874,292	1,930,518	1,987,878	7,612,386
Item: 442460 1 Totals			1,819,698	1,874,292	1,930,518	1,987,878	7,612,386
Project Totals			1,819,698	1,874,292	1,930,518	1,987,878	7,612,386
Item Number: 426179 1 District: 05 County: MARION	_	MISCE t Description of Work: MIS	В	SPRINGS S' RIDGES			
Item Number: 426179 1 District: 05 County: MARION	Туре с	t Description of Work: MIS	n: SILVER S B CELLANEO	PRINGS S RIDGES US CONST	RUCTION	Pro	eject Length: 0.000
Item Number: 426179 1 District: 05 County: MARION Phase / Responsible Agency	Type o	t Description of Work: MIS	n: SILVER S B CELLANEO	SPRINGS S RIDGES US CONST	RUCTION		
Item Number: 426179 1 District: 05 County: MARION Phase / Responsible Agency PRELIMINARY ENGINEERING / M	Type o	t Description of Work: MIS	n: SILVER S B CELLANEO	PRINGS S RIDGES US CONST	RUCTION	Pro	eject Length: 0.000
Item Number: 426179 1 District: 05 County: MARION Phase / Responsible Agency	Type o	t Description of Work: MIS 2023 7 FDOT	n: SILVER S B CELLANEO	PRINGS S RIDGES US CONST	RUCTION	Pro	pject Length: 0.000
Item Number: 426179 1 District: 05 County: MARION Phase / Responsible Agency PRELIMINARY ENGINEERING / M Fund TALL-TRANSPORTATION Code: ALTS-<200K TALN-TRANSPORTATION	<2023 ANAGED BY 264,445	t Description of Work: MIS 2023 7 FDOT	n: SILVER S B CELLANEO	PRINGS S RIDGES US CONST	RUCTION	Pro	pject Length: 0.000
Item Number: 426179 1 District: 05 County: MARION Phase / Responsible Agency PRELIMINARY ENGINEERING / M Fund TALL-TRANSPORTATION Code: ALTS- < 200K	Type of control of the control of	t Description of Work: MIS 2023 7 FDOT	n: SILVER S B CELLANEO	PRINGS S RIDGES US CONST	RUCTION	Pro	>2027 All Years
Item Number: 426179 1 District: 05 County: MARION Phase / Responsible Agency PRELIMINARY ENGINEERING / M Fund TALL-TRANSPORTATION Code: ALTS- < 200K TALN-TRANSPORTATION ALTS- < 5K TALT-TRANSPORTATION	Type of <2023 ANAGED BY 264,445 287,347	t Description of Work: MIS 2023 7 FDOT	n: SILVER S B CELLANEO	PRINGS S RIDGES US CONST	RUCTION	Pro	>2027 All Years 264,445
Item Number: 426179 1 District: 05 County: MARION Phase / Responsible Agency PRELIMINARY ENGINEERING / M Fund TALL-TRANSPORTATION Code: ALTS- <200K TALN-TRANSPORTATION ALTS- < 5K TALT-TRANSPORTATION ALTS- ANY AREA Phase: PRELIMINARY	Type o <2023 ANAGED B 264,445 287,347 883,075	t Description of Work: MIS 2023 / FDOT	n: SILVER S B CELLANEO	PRINGS S RIDGES US CONST	RUCTION	Pro	>2027 All Years 264,445 287,347
Item Number: 426179 1 District: 05 County: MARION Phase / Responsible Agency PRELIMINARY ENGINEERING / M Fund TALL-TRANSPORTATION Code: ALTS- < 200K TALN-TRANSPORTATION ALTS- < 5K TALT-TRANSPORTATION ALTS- ANY AREA	Type o <2023 ANAGED B 264,445 287,347 883,075	t Description of Work: MIS 2023 / FDOT	n: SILVER S B CELLANEO	PRINGS S RIDGES US CONST	RUCTION	Pro	eject Length: 0.000
Item Number: 426179 1 District: 05 County: MARION Phase / Responsible Agency PRELIMINARY ENGINEERING / M Fund TALL-TRANSPORTATION Code: ALTS- <200K TALN-TRANSPORTATION ALTS- < 5K TALT-TRANSPORTATION ALTS- ANY AREA Phase: PRELIMINARY	2023 ANAGED BY 264,445 287,347 883,075	t Description of Work: MIS 2023 / FDOT	n: SILVER S B CELLANEO	PRINGS S RIDGES US CONST	RUCTION	Pro	>2027 All Years 264,445 287,347
Item Number: 426179 1 District: 05 County: MARION Phase / Responsible Agency PRELIMINARY ENGINEERING / M Fund TALL-TRANSPORTATION Code: ALTS- <200K TALN-TRANSPORTATION ALTS- < 5K TALT-TRANSPORTATION ALTS- ANY AREA Phase: PRELIMINARY ENGINEERING Totals CONSTRUCTION / MANAGED BY Fund DIH-STATE IN-HOUSE	2023 ANAGED BY 264,445 287,347 883,075	t Description of Work: MIS 2023 / FDOT	n: SILVER S B CELLANEO	PRINGS S' RIDGES US CONST Fiscal You 2025	RUCTION	Pro	>2027 All Years 264,445 287,347 883,075
Item Number: 426179 1 District: 05 County: MARION Phase / Responsible Agency PRELIMINARY ENGINEERING / M Fund TALL-TRANSPORTATION Code: ALTS- <200K TALN-TRANSPORTATION ALTS- < 5K TALT-TRANSPORTATION ALTS- ANY AREA Phase: PRELIMINARY ENGINEERING Totals CONSTRUCTION / MANAGED BY Fund DIH-STATE IN-HOUSE Code: PRODUCT SUPPORT	2023 ANAGED BY 264,445 287,347 883,075	t Description of Work: MIS 2023 / FDOT	n: SILVER S B CELLANEO	PRINGS S' RIDGES US CONST Fiscal You 2025	RUCTION	Pro	>2027 All Years 264,445 287,347 883,075 1,434,867
Item Number: 426179 1 District: 05 County: MARION Phase / Responsible Agency PRELIMINARY ENGINEERING / M Fund TALL-TRANSPORTATION Code: ALTS- <200K TALN-TRANSPORTATION ALTS- < 5K TALT-TRANSPORTATION ALTS- ANY AREA Phase: PRELIMINARY ENGINEERING Totals CONSTRUCTION / MANAGED BY Fund DIH-STATE IN-HOUSE Code: PRODUCT SUPPORT SL-STP, AREAS <= 200K	2023 ANAGED BY 264,445 287,347 883,075	t Description of Work: MIS 2023 / FDOT	n: SILVER S B CELLANEO	PRINGS S' RIDGES US CONST Fiscal You 2025	RUCTION	Pro	>2027 All Years 264,445 287,347 883,075 1,434,867
Item Number: 426179 1 District: 05 County: MARION Phase / Responsible Agency PRELIMINARY ENGINEERING / M Fund TALL-TRANSPORTATION Code: ALTS- <200K TALN-TRANSPORTATION ALTS- < 5K TALT-TRANSPORTATION ALTS- ANY AREA Phase: PRELIMINARY ENGINEERING Totals CONSTRUCTION / MANAGED BY Fund DIH-STATE IN-HOUSE Code: PRODUCT SUPPORT	2023 ANAGED BY 264,445 287,347 883,075	t Description of Work: MIS 2023 / FDOT	n: SILVER S B CELLANEO	PRINGS S' RIDGES US CONST Fiscal You 2025	RUCTION	Pro	264,445 287,347 883,075 1,434,867
Item Number: 426179 1 District: 05 County: MARION Phase / Responsible Agency PRELIMINARY ENGINEERING / M Fund TALL-TRANSPORTATION Code: ALTS- <200K TALN-TRANSPORTATION ALTS- < 5K TALT-TRANSPORTATION ALTS- ANY AREA Phase: PRELIMINARY ENGINEERING Totals CONSTRUCTION / MANAGED BY Fund DIH-STATE IN-HOUSE Code: PRODUCT SUPPORT SL-STP, AREAS <= 200K TALL-TRANSPORTATION ALTS- <200K TALN-TRANSPORTATION	2023 ANAGED BY 264,445 287,347 883,075 1,434,867	t Description of Work: MIS 2023 / FDOT	5,280 1,872,596	PRINGS S' RIDGES US CONST Fiscal You 2025	RUCTION	Pro	264,445 287,347 883,075 1,434,867 5,280 1,872,596
Item Number: 426179 1 District: 05	2023 ANAGED BY 264,445 287,347 883,075 1,434,867	t Description of Work: MIS 2023 / FDOT	5,280 1,872,596	PRINGS S' RIDGES US CONST Fiscal You 2025	RUCTION	Pro	264,445 287,347 883,075 1,434,867 5,280 1,872,596
Item Number: 426179 1 District: 05 County: MARION Phase / Responsible Agency PRELIMINARY ENGINEERING / M Fund TALL-TRANSPORTATION Code: ALTS- <200K TALN-TRANSPORTATION ALTS- < 5K TALT-TRANSPORTATION ALTS- ANY AREA Phase: PRELIMINARY ENGINEERING Totals CONSTRUCTION / MANAGED BY Fund DIH-STATE IN-HOUSE Code: PRODUCT SUPPORT SL-STP, AREAS <= 200K TALL-TRANSPORTATION ALTS- <200K TALN-TRANSPORTATION	2023 ANAGED BY 264,445 287,347 883,075 1,434,867	t Description of Work: MIS 2023 / FDOT	5,280 1,872,596	PRINGS S' RIDGES US CONST Fiscal You 2025	RUCTION	Pro	>2027 All Years 264,445 287,347
Item Number: 426179 1 District: 05	2023 ANAGED BY 264,445 287,347 883,075 1,434,867	t Description of Work: MIS 2023 / FDOT	5,280 1,872,596 11,289	PRINGS S' RIDGES US CONST Fiscal You 2025	RUCTION	Pro	264,445 287,347 883,075 1,434,867 5,280 1,872,596 11,285 166,133 1,610,141
Item Number: 426179 1 District: 05 County: MARION Phase / Responsible Agency PRELIMINARY ENGINEERING / M Fund TALL-TRANSPORTATION Code: ALTS- <200K TALN-TRANSPORTATION ALTS- < 5K TALT-TRANSPORTATION ALTS- ANY AREA Phase: PRELIMINARY ENGINEERING Totals CONSTRUCTION / MANAGED BY Fund DIH-STATE IN-HOUSE Code: PRODUCT SUPPORT SL-STP, AREAS <= 200K TALL-TRANSPORTATION ALTS- <200K TALN-TRANSPORTATION ALTS- < 5K TALT-TRANSPORTATION ALTS- ANY AREA Phase: CONSTRUCTION Totals	2023 ANAGED BY 264,445 287,347 883,075 1,434,867	t Description of Work: MIS 2023 / FDOT	5,280 1,872,596 11,289 1,610,141	PRINGS S' RIDGES US CONST Fiscal You 2025	RUCTION	Pro	264,445 287,347 883,075 1,434,867 5,280 1,872,596 11,285 166,133 1,610,141
Item Number: 426179 1 District: 05 County: MARION Phase / Responsible Agency PRELIMINARY ENGINEERING / M Fund TALL-TRANSPORTATION Code: ALTS- <200K TALN-TRANSPORTATION ALTS- < 5K TALT-TRANSPORTATION ALTS- ANY AREA Phase: PRELIMINARY ENGINEERING Totals CONSTRUCTION / MANAGED BY Fund DIH-STATE IN-HOUSE Code: PRODUCT SUPPORT SL-STP, AREAS <= 200K TALL-TRANSPORTATION ALTS- <200K TALL-TRANSPORTATION ALTS- < 5K TALT-TRANSPORTATION ALTS- < 5K TALT-TRANSPORTATION ALTS- ANY AREA Phase: CONSTRUCTION Totals ENVIRONMENTAL / MANAGED B	2023 ANAGED BY 264,445 287,347 883,075 1,434,867	t Description of Work: MIS 2023 / FDOT	5,280 1,872,596 11,289 1,610,141	PRINGS S' RIDGES US CONST Fiscal You 2025	RUCTION	Pro	264,445 287,347 883,075 1,434,867 5,280 1,872,596 11,285 166,133 1,610,141
Item Number: 426179 1 District: 05	2023 ANAGED BY 264,445 287,347 883,075 1,434,867 FDOT	t Description of Work: MIS 2023 / FDOT	5,280 1,872,596 11,289 1,610,141	PRINGS S' RIDGES US CONST Fiscal You 2025	RUCTION	Pro	264,445 287,347 883,075 1,434,867 5,280 1,872,596 11,285 166,133 1,610,147 3,665,435
Item Number: 426179 1 District: 05 County: MARION Phase / Responsible Agency PRELIMINARY ENGINEERING / M Fund TALL-TRANSPORTATION Code: ALTS- <200K TALN-TRANSPORTATION ALTS- < 5K TALT-TRANSPORTATION ALTS- ANY AREA Phase: PRELIMINARY ENGINEERING Totals CONSTRUCTION / MANAGED BY Fund DIH-STATE IN-HOUSE Code: PRODUCT SUPPORT SL-STP, AREAS <= 200K TALL-TRANSPORTATION ALTS- <200K TALL-TRANSPORTATION ALTS- < 5K TALT-TRANSPORTATION ALTS- < 5K TALT-TRANSPORTATION ALTS- ANY AREA Phase: CONSTRUCTION Totals ENVIRONMENTAL / MANAGED B Fund Code: SA-STP, ANY AREA	2023 ANAGED BY 264,445 287,347 883,075 1,434,867 FDOT Y FDOT 50,000	t Description of Work: MIS 2023 / FDOT	5,280 1,872,596 11,289 166,133 1,610,141 3,665,439	FISCAL YOUR SENSON OF THE PRINGS SENSON OF THE PRINGS SENSON OF THE PRINCE SENSON OF THE PRIN	RUCTION	Pro	264,445 287,347 883,075 1,434,867 5,280 1,872,596 11,289 166,133 1,610,141 3,665,439
Item Number: 426179 1 District: 05	Type c <2023 ANAGED BY 264,445 287,347 883,075 1,434,867 FDOT Y FDOT 50,000 1,484,867	t Description of Work: MIS 2023 / FDOT	5,280 1,872,596 11,289 1,610,141	FISCAL YOUR STANDS STAN	RUCTION	Pro	264,445 287,347 883,075 1,434,867 5,280 1,872,596 11,289

This site is maintained by the Office of Work Program and Budget, located at 605 Suwannee Street, MS 21, Tallahassee, Florida 32399.

For additional information please e-mail questions or comments to:
Federal Aid Management
Cynthia Lorenzo @dot.state.fl.us Or call 850-414-4448

Reload STIP Selection Page

Office Home: Office of Work Program
Employee Portal

APPENDIX K: Roll Forward TIP Amendment Report



Website: Ocalamariontpo.org

Transportation Improvement Program

Fiscal Years 2023 to 2027

Roll Forward Amendment

Approved on August 23, 2022



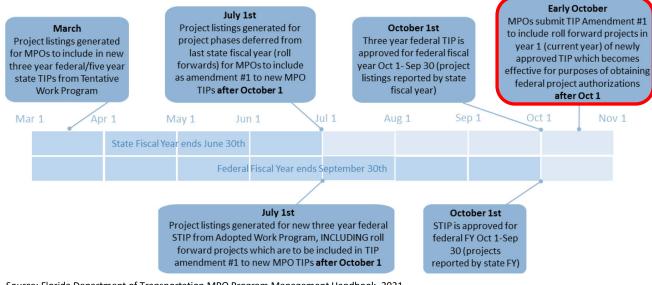
Roll Forward TIP Amendment

PURPOSE

The TPO's FY 2023 to FY 2027 Transportation Improvement Program (TIP) was adopted by the Board on June 28, 2022. The purpose of the TIP Roll Forward Amendment is to ensure full consistency by October 1 each year between the Ocala/Marion County Transportation Planning Organization (TPO) Transportation Improvement Program (TIP) and the Florida Department of Transportation (FDOT) Work Program.

In some cases, project funding programmed in the previous fiscal year of the prior TIP document was not authorized and encumbered prior to June 30. These projects then roll-forward in the FDOT Work Program for year one (FY 2023), but not into the TPO's TIP to meet the timeline for annual adoption. As a result, the TPO's TIP must be amended each year to include roll-forward projects in the current fiscal year to ensure consistency with the FDOT Work Program. Hence, the process is called the Roll Forward TIP Amendment.

Unlike all other projects, Federal Transit Administration (FTA) projects to not automatically roll-forward in the FDOT Work Program. The TPO coordinates with SunTran to verify that project funding is appropriately accounted for in the Roll Forward TIP Amendment. The following graphic displays the Roll Forward process and all key milestones.



Source: Florida Department of Transportation MPO Program Management Handbook, 2021

Roll Forward Summary

The following tables summarize roll forward projects for the FY 2023 to FY 2027 TIP. The table includes current FY 2023 project funding, amount of funding rolled forward, and revised FY 2023 project funding.

Project FM #	Project Name	Work Type	Phase(s)	Current TIP FY 2023	Amount Rolled Forward	Revised TIP FY 2023
			PE	\$0	\$275,665	\$275,665
238648-1	SR 45 (US 41) From SW 110th Street to North of SR 40	Add Lanes and Reconstruction	ROW	\$0	\$4,666	\$4,666
			Total:	\$0	\$280,331	\$280,331
238677-4	SR 35/Belleview Bypass from US 27/441 to SR 35	New Road Construction	PE	\$0	\$1,196	\$1,196
	SP 2E/Pasalina Pand from SE 02PL/Pallavious Pyrass		DB	\$0	\$7,399	\$7,399
238693-1	SR 35/Baseline Road from SE 92PL/Belleview Bypass to SR 464/Maricamp	Add Lanes and Reconstruction	PE	\$0	\$4,467	\$4,467
	to 3K 464/ Maricamp		Total:	\$0	\$11,866	\$11,866
238719-1	SR 40 from CR 328 to SW 80th Ave(CR 225A)	Add Lanes, Reconstruction	ROW	\$0	\$4,605	\$4,605
		Due lineiro de Francis de Aria de Fran	PE	\$0	\$16,570	\$16,570
410674-3	SR 40 From East Of CR 314 To East Of CR 314A	Preliminary Engineering for	ROW	\$0	\$6,841,000	
		Future Capacity	Total:	\$0	\$6,857,570	\$6,857,570
			CST	\$0	\$9,798	\$9,798
411256-5	SR 35 (US 301) Dallas Pond Redesign	Drainage Improvements	PE	\$0	\$1,772	\$1,772
411230-3		Dramage improvements	ROW	\$0	\$1,291	\$1,291
			Total:	\$0	\$12,861	\$12,861
430655-1	SR 492 SR25/200/500 US301/441 to SR 40	Roadway Resurfacing	CST	\$0	\$3,490	\$3,490
431797-2	NE 25th Avenue From NE 14th Street (SR 492) TO NE 24th Street	Add Lanes and Reconstruction	PE	\$0	\$991	\$991
431797-3	NE 25th Avenue From NE 24th Street To NE 35th Street	Add Lanes and Reconstruction	PE	\$0	\$8,063	\$8,063
			CST	\$0	\$19,833	\$19,833
433651-1	ICR 484 From SW 20th Avenue To CR 475A	Interchange Improvements	PE	\$0	\$12,912	\$12,912
455051-1	CK 404 FIUITI 3W ZULII AVEITUE TU CK 4/3A	interchange improvements	ROW	\$0	\$41,012	\$41,012
			Total:	\$0	\$73,757	\$73,757

(continued next page)

Project FM #	Project Name	Work Type	Phase(s)	Current TIP FY 2023	Amount Rolled Forward	Revised TIP FY 2023
			CST	\$179,725	\$0	\$179,725
433651-4	CR 484 From SW 20th Avenue To CR 475A	Landscaping Improvements	PE	\$0	\$5,000	\$5,000
			Total:	\$179,725	\$5,000	\$184,725
			CST	\$0	\$102,257	\$102,257
443170-1	SR 93 (I-75) From Sumter County To SR 200	Resurfacing of Interstate	PE	\$0	\$36,043	\$36,043
			Total:	\$0	\$138,300	\$138,300
			CST	\$0	\$10,000	\$10,000
445800-1	E SR 40 @ SR 492	Traffic Signals	PE	\$0	\$12,423	\$12,423
			Total:	\$0	\$22,423	\$22,423
434408-1	SR 40 Fort Brooks Road From East of NE 10th Street Road to East of NE 145TH Avenue Road	Resurfacing of Roadway	PE	\$0	\$2,684	\$2,684
435057-1	I-75 (SR 93) At CR 484, SR 326, CR 318	Lighting	PE	\$0	\$4,945	\$4,945
435466-1	I-75 2 Locations	Landscaping Improvements	CST	\$0	\$51,689	\$51,689
435492-2	SR 40 Intersection Improvements at Martin Luther King Boulevard	Intersection Improvements	CST	\$0	\$9,380	\$9,380
	CD 200/CM/Callege Boad From Fast of CM/C0th		CST	\$0	\$13,622	\$13,622
437344-1	SR 200/SW College Road From East of SW 60th Avenue to East of SW 38th Court	Resurfacing of Roadway	PE	\$0	\$4,886	\$4,886
	Avenue to East of SW 38th Court		Total:	\$0	\$18,508	\$18,508
	SR 326 From SR 326 RXR Crossing 627142B To East Of		CST	\$0	\$37,318	\$37,318
435660-2	CR 25A (NW Gainesville Road)	Addition of Turn lanes	ROW	\$0	\$23,888	\$23,888
	CR 23A (NW damesville Road)		Total:	\$0	\$61,206	\$61,206
			CST	\$0	\$51,654	\$51,654
435686-1	SR 500 /US 441 @SE 98th Lane	Addition of Left Turn Lane	PE	\$0	\$13,291	\$13,291
			Total:	\$0	\$64,945	\$64,945
	ISR 200 From South Of CR 484 To South Of SW 60th		CST	\$0	\$55	\$55
436879-1	Avenue	Resurfacing of Roadway	PE	\$0	\$7,587	\$7,587
	Avenue		Total:	\$0	\$7,642	\$7,642
			CST	\$0	\$24,916	\$24,916
437339-1	SR 500 /US 27 From Levy County Line To CR 326	Resurfacing of Roadway	PE	\$0	\$2,862	\$2,862
			Total:	\$0	\$27,778	\$27,778
437818-1	I-75 @ CR 318 Interchange	Landscaping Improvements	CST	\$0	\$12,971	\$12,971

(continued next page)

Project FM #	Project Name	Work Type	Phase(s)	Current TIP FY 2023	Amount Rolled Forward	Revised TIP FY 2023
437828-1	I-75 @ SW 20thStreet & I-75 @ SW 43rd Street	Landscaping Improvements	CST	\$0	\$15,243	\$15,243
440880-1	Marion Oaks Sunrise/Horizon-Marion Oaks Golf Way To Marion Oaks Manor	Sidewalk	PE	\$0	\$648	\$648
	 SR25/SR200/US301/US441 From CR 25A To US		CST	\$0	\$58,119	\$58,119
441136-1	301/US441 Interchange	Resurfacing of Roadway	PE	\$0	\$33,820	\$33,820
	00-7, 00 - 12		Total:	\$0	\$91,939	\$91,939
			CST	\$0	\$6,010	\$6,010
443270-1	SR 25 / 200 To Alachua Bridges 360025 & 360026	Bridge Repair/Rehabilitation	PE	\$0	\$6,957	\$6,957
			Total:	\$0	\$12,967	\$12,967
445607.4	US 41 N / S Williams Street From Brittan Alexander	Cofoto Danio et	CST	\$0	\$29,963	\$29,963
445687-1	Bridge To Rirver Road	Safety Project	PE	\$0 \$0	\$18,206	\$18,206
			Total:	\$0	\$48,169 \$0	\$48,169
448924-1	 SR-492 Over CSX Railroad	Bridge Repair/Rehabilitation	CST PE	\$389,249 \$0	\$2,000	\$389,249 \$2,000
440324-1	JAN 432 OVEL CSA Namodu	bridge Repair/Remadification	Total:	\$389,249	\$2,000 \$ 2,000	\$391,249
450506-1	Marion County I-75 Three Dynamic Message Signs	ITS Surveillance System	CST	\$0	\$559,945	\$559,945
418107-1	Marion County Primary In-House	Routine Maintenance	CRT MTN	\$1,831,973	\$0	\$1,831,973
			ENV	\$0	\$50,000	\$50,000
426179-1	Silver Springs State Park Pedestrian Bridges	Micellaneous Construction	PE	\$0	\$103,650	\$103,650
			Total:	\$0	\$153,650	\$153,650
436474-2	Saddlewood Elementary School Sidewalks	New Sidewalks	CST	\$0	\$4,455	\$4,455
436474-4	Saddlewood Elementary School Sidewalks	New Sidewalks	CST	\$0	\$14,365	\$14,365
436474-5	Legacy Elementary School Sidewalks	New Sidewalks	CST	\$0	\$44,424	\$44,424
439310-1	Osceola Avenue Trail From SE 3rd Street To NE 5th Street	Bike Path/Trail	PE	\$0	\$101	\$101
			CST	\$0	\$78,201	\$78,201
431798-3	NE 36th Avenue From NE 20th Place to North of NE	Rail Capacity Project	RRU	\$0	\$266,191	\$266,191
	25th Street		Total:	\$0	\$344,392	\$344,392
427188-2	SunTran/Ocala/Marion Urban CAP/OPER. Fixed Route Section 5307-2009	Capital for Fixed Route	САР	\$3,083,976	\$20,277,171	\$23,361,147
445377-1	Marion Ocala Section 5399 Small Urban Capital	Capital for Fixed Route	CAP	\$0	\$1,231,367	\$1,231,367
448170-1	Marion/Ocala Section 5339 Small Urban Capital	Capital for Fixed Route	CAP	\$0	\$470,711	\$470,711
449238-1	Marion-Ocala SunTran Section 5307 ARP Small Urban	Capital for Fixed Route	САР	\$0	\$783,759	\$783,759

Roll Forward Totals: \$5,484,923 \$31,737,507 \$37,222,430

Project Phase Acronym Description

CAP Capital

CRT MTN Contract Routine Maintenance

CST Construction

DB Design Build

ENV Environmental

OPS Operations

PE Preliminary Engineering

ROW Right of Way

RRU Railroad and Utilities



RON DESANTIS GOVERNOR 605 Suwannee Street Tallahassee, FL 32399-0450 JARED W. PERDUE, P.E. SECRETARY

July 11, 2022

Ocala Marion TPO ATTN: Rob Balmes, Executive Director 2710 E Silver Springs Blvd Ocala FL 34470

RE: Request to Amend Fiscal Year (FY) 2022/23-2026/27 Transportation Improvement Program (TIP) – Annual Roll Forward

Dear Mr. Balmes:

The purpose of this letter is to request Ocala Marion TPO amend the FY 2022/23-2026/27 TIP with the Annual Roll-Forward Report. The Roll Forward report reconciles differences between the TIP and Florida Department of Transportation's (FDOT) Adopted Five-Year Work Program. This is annual process is routine and assists the MPO with identifying projects using federal funds that were not committed during the previous state fiscal year (FY 2021/2022). These projects have automatically "rolled forward" in the FDOT Adopted Five-Year Work Program as of July 1, 2022. This amendment ensures that year one of the TIP matches year one of FDOT's Adopted Five-year Work Program.

The reason for this amendment is to ensure projects with federal funding can be authorized prior to the new Federal Fiscal Year (FFY) beginning on October 1 each year. Until then, Federal Highway Administration (FHWA) and Federal Transit Administration (FTA) continue to recognize the FY 2021/22 – 2025/26 TIP as the effective document. Adopting the Roll Forward Report and amending it into the TIP ensure projects will continue to be authorized without interruption.

The affected projects are listed in the attached Roll-Forward Report dated July 5, 2022. The MPO is requested to add this report to the FY 2022/23-2026/27 TIP in its entirety.

Feel free to contact the Liaison Group at D5-MPOLiaisons@dot.state.fl.us.

Sincerely,

DocuSigned by:

Rakinya Hinson

— DF5360D3FA644A8...

Anna Taylor Government Liaison Administrator FDOT District Five

c: Kellie Smith, FDOT

LESS

THAN

2023

2023

PHASE: PRELIMINARY ENGINEERING / RESPONSIBLE AGENCY: MANAGED BY FDOT

810

932

250,497

189,210

546,592

PHASE: RIGHT OF WAY / RESPONSIBLE AGENCY: MANAGED BY FDOT

2024

4,467

0

Ω

0

FIIND

CODE

DIH

DDR

DTH

DS

FLORIDA DEPARTMENT OF TRANSPORTATION OFFICE OF WORK PROGRAM MPO ROLLFORWARD REPORT

DATE RUN: 07/05/2022 TIME RUN: 10.53.54

GREATER

ATıTı

0

0

0

0

0

YEARS

254,964

189,210

546,592

810

932

THAN

2027

0

0

0

MBRMPOTP

HIGHWAYS

HIGHWAYS

ITEM NUMBER: 238648 1 PROJECT DESCRIPTION: SR 45 (US 41) FROM SW 110TH ST TO NORTH OF SR 40 *NON-SIS* TYPE OF WORK: ADD LANES & RECONSTRUCT COUNTY: MARION DISTRICT: 05 ROADWAY ID:36060000 PROJECT LENGTH: 4.146MI LANES EXIST/IMPROVED/ADDED: 4/ 2/ 2 LESS GREATER FUND THAN THAN ALL 2025 2027 YEARS CODE 2023 2023 2024 2026 2027 PHASE: P D & E / RESPONSIBLE AGENCY: MANAGED BY FDOT DIH 143,104 0 0 0 0 0 0 143.104 HPP 682,728 0 0 0 0 0 0 682,728 SA 987,634 0 0 0 0 0 987,634 PHASE: PRELIMINARY ENGINEERING / RESPONSIBLE AGENCY: MANAGED BY FDOT ACSA 38,000 Ω 0 0 0 0 38,000 Ω DDR 547,588 0 547,588 0 0 0 0 DTH 372,283 0 0 0 0 0 0 372,283 DS 114,967 0 0 0 0 0 0 114,967 EB 6,851 0 0 0 0 0 Ω 6,851 205,655 GESL 0 0 0 0 0 Ω 205,655 GFSN 30,330 0 0 0 30,330 0 0 0 SA 19.684 665 0 0 0 0 0 20,349 SL 213,966 30,000 0 0 0 243,966 SN 207,000 0 2,435,547 Ω Ω Ω Ω 2,642,547 PHASE: RIGHT OF WAY / RESPONSIBLE AGENCY: MANAGED BY FDOT 0 DDR 10,337,582 Ω Ω 0 0 Ω 10,337,582 DIH 975,343 4,666 0 0 0 0 0 980,009 DS 3,121,944 3,121,944 0 0 0 0 0 0 HPP 90,955 0 0 0 0 90,955 2,070,206 2,070,206 SA 0 Ω 0 0 0 Ω SL 5,718,406 0 0 0 0 0 0 5,718,406 TOTAL 238648 1 28,074,773 280,331 0 0 0 0 0 28,355,104 TOTAL PROJECT: 28,074,773 28,355,104 280,331 0 0 0 O n ITEM NUMBER:238677 4 PROJECT DESCRIPTION:SR 35 / BELLEVIEW BYPASS FROM US 27/441 TO SR 35 *NON-STS* TYPE OF WORK: NEW ROAD CONSTRUCTION DISTRICT:05 COUNTY: MARION ROADWAY ID:36050000 PROJECT LENGTH: LANES EXIST/IMPROVED/ADDED: 0/ 0/ 0 .001MT LESS GREATER FUND THAN THAN ALL CODE 2023 2024 2025 2026 2027 2027 YEARS PHASE: PRELIMINARY ENGINEERING / RESPONSIBLE AGENCY: MANAGED BY FDOT DTH 26,621 1,196 Ω 0 0 Ω 0 27.817 TOTAL 238677 4 26,621 0 0 1,196 0 0 0 27,817 TOTAL PROJECT: 26,621 1,196 0 0 0 0 27,817 0 ITEM NUMBER: 238693 1 PROJECT DESCRIPTION:SR 35 BASELINE ROAD FROM SE 92PL/BELLEVIEW BY PASS TO SR 464/MARICAMP *NON-SIS* DISTRICT:05 COUNTY: MARION TYPE OF WORK: ADD LANES & RECONSTRUCT ROADWAY ID:36009000 PROJECT LENGTH: 3.758MI LANES EXIST/IMPROVED/ADDED: 2/ 2/ 2

2025

0

0

0

0

2026

0

0

0

0

0

2027

0

0

0

0

PAGE 2	FLORIDA DEPARTMENT OF TRANSPORTATION	DATE RUN: 07/05/2022
	OFFICE OF WORK PROGRAM	TIME RUN: 10.53.54
OCALA_MARION TRO	MDO DOLLEODMADD DEDODE	MRPMDOTD

OCALA-MARION TPO MBRMPOTP MPO ROLLFORWARD REPORT ______ HIGHWAYS SL 8,397,532 0 0 8,397,532 0 0 0 0 SN 1,771,589 0 1,771,589 PHASE: RAILROAD & UTILITIES / RESPONSIBLE AGENCY: MANAGED BY FDOT DDR 79,992 0 0 0 0 0 0 79,992 DS 763,589 0 0 0 0 0 0 763,589 PHASE: DESIGN BUILD / RESPONSIBLE AGENCY: MANAGED BY FDOT 0 DDR 3,560,477 0 0 0 0 0 3,560,477 DER 48,328 48,328 0 Ω 0 0 0 Ω DIH 176,683 7,399 184,082 0 0 0 0 DS 19,471,566 0 0 0 0 0 0 19,471,566 TOTAL 238693 1 35,257,797 11,866 0 0 0 0 35,269,663

TOTAL 238693 1 TOTAL PROJECT:	35,257,797	11,866	0	0	0	0	0	35,269,663
ITEM NUMBER:238719 1 DISTRICT:05 ROADWAY ID:36110000	L	PROJECT DESCRIPTION	SR 40 FROM CR 328 TO COUNTY:MAR PROJ				F WORK:ADD LANES & F ANES EXIST/IMPROVED/	
FUND CODE	LESS THAN 2023	2023	2024	2025	2026	2027	GREATER THAN 2027	ALL YEARS
PHASE: PRELIMINA	ARY ENGINEERING / RES	PONSIBLE AGENCY: MAN	NAGED BY FDOT					
DC	1,628	0	0	0	0	0	0	1,628
DDR	205,169	0	0	0	0	0	0	205,169
DIH	241,144	0	0	0	0	0	0	241,144
DS	994,290	0	0	0	0	0	0	994,290
PHASE: RIGHT OF	WAY / RESPONSIBLE AG	ENCY: MANAGED BY FDO	T					
DDR	7,024,431	0	0	0	0	0	0	7,024,433
DIH	316,085	4,605	0	0	0	0	0	320,690
PHASE: RAILROAD	& UTILITIES / RESPON	SIBLE AGENCY: MANAGE	ED BY FDOT					
DDR	23,892	0	0	0	0	0	0	23,892
PHASE: CONSTRUCT	TION / RESPONSIBLE AG	ENCY: MANAGED BY FDO	T					
DDR	1,029,553	0	0	0	0	0	0	1,029,55
DIH	608,435	0	0	0	0	0	0	608,43
DS	11,417,482	0	0	0	0	0	0	11,417,482
PHASE: ENVIRONME	ENTAL / RESPONSIBLE A	GENCY: MANAGED BY FI	OOT					
DS	6,795	0	0	0	0	0	0	6,79
TOTAL 238719 1	21,868,904	4,605	0	0	0	0	0	21,873,509
TOTAL PROJECT:	21,868,904	4,605	0	0	0	0	0	21,873,509

TRICT:05 DWAY ID:36080000			COUNTY: MARION PROJECT LENGTH: 6.140MI					OR FUTURE CAPACITY ADDED: 2/ 2/ 2
FUND CODE	LESS THAN 2023	2023	2024	2025	2026	2027	GREATER THAN 2027	ALL YEARS
	RY ENGINEERING / RES	PONSIBLE AGENCY: MAN	AGED BY FDOT					
ACSA	302,632	0	0	0	0	0	0	302,63
ART	1,549,011	0	0	0	0	0	0	1,549,01
DIH	332,564	16,570	0	0	0	0	0	349,13
				^				
DS	42,719	0	0	0	0	0	0	42,71
	42,719 136,930	0	0	0	0	0	0	42,71 136,93
DS		0 0 0	0 0 0	0	0 0	0 0 0	0 0	
DS EB SA	136,930 10,000	0 0 0	0 0 0	0 0	0 0 0	0 0 0	0 0 0	136,93
DS EB	136,930	0 0 0 0	0 0 0 0	0 0 0 0	0 0 0 0	0 0 0 0	0 0 0 0	136,93 10,00 5,416,79
DS EB SA SL SN	136,930 10,000 5,416,792	0 0 0 0 0 0	0 0 0 0	0 0 0	0 0 0 0	0 0 0 0	0 0 0 0	136,93 10,00

PROJECT DESCRIPTION: SR 40 FROM EAST OF CR 314 TO EAST OF CR 314A

SIS

ITEM NUMBER:410674 3

PAGE 3 FLORIDA DEPARTMENT OF TRANSPORTATION DATE RUN: 07/05/2022 OCTAN MADION FIRE OCTAN FIRE

OCALA-MARION TPO			MPO	ROLLFORWARD REPOR	T			MBRMPOTE		
			H	======= IGHWAYS =======						
DIH	0	841,000	0	C		0	0	0	841,000	
		AGENCY: MANAGED BY FD								
SA	1,000,000	0	0	C		0	0	0	1,000,000	
SN	37,686	0	0	C		0	0	0	37,686	
TALN TALT	150,000 850,000	0	0	C		0	0	0	150,000 850,000	
			· ·	0		•	ŭ	ŭ		
TOTAL 410674 3 TOTAL PROJECT:	9,914,914 9,914,914	6,857,570 6,857,570	23,932,000	0		0	0	0	40,704,484 40,704,484	
ITEM NUMBER:411256 5		PROJECT DESCRIPTION:	SR 35 (US 301) DAL:	LAS POND REDESIGN					*NON-SIS*	
DISTRICT:05			COUNTY: MA					RK:DRAINAGE IMPRO		
ROADWAY ID:36050000			PRO	JECT LENGTH: 1.40	4MI		LANES	EXIST/IMPROVED/A	ADDED: 4/ 0/ 0	
FUND	LESS THAN							REATER HAN	ALL	
CODE	2023	2023	2024	2025	2026	2027	20)27	YEARS	
		SPONSIBLE AGENCY: MAN								
DDR	235,004	1 772	0	C		0	0	0	235,004	
DIH DS	22,568 4,458	1,772 0	0	0		0	0 0	0	24,340 4,458	
DUNCE, DICHT OF W	AV / DESDONSTRIE AS	GENCY: MANAGED BY FDO	TT.							
DDR	223,468	DENCI: MANAGED DI PDO	0	C		0	0	0	223,468	
DIH	50,358	1,291	0	C		0	0	0	51,649	
DS	57,602	0	0	C		0	0	0	57,602	
PHASE: CONSTRUCTI	ON / RESPONSIBLE AG	GENCY: MANAGED BY FDO	Т							
DDR	285,055	0	0	C		0	0	0	285,055	
DIH	13,431	9,798	0	C		0	0	0	23,229	
DS	39,689	0	0	C		0	0	0	39,689	
TOTAL 411256 5	931,633	12,861	0	0		0	0	0	944,494	
TOTAL PROJECT:	931,633	12,861	0	0		0	0	0	944,494	
ITEM NUMBER:430655 1		PROJECT DESCRIPTION:	SR 492 SR25/200/50	0 US301/441 TO SR4	0 (SILVER SPRIM	IGS)			*NON-SIS*	
DISTRICT:05			COUNTY: MA	RION				RK:RESURFACING		
ROADWAY ID:36008000			PRO	JECT LENGTH: 3.71	9MI		LANES	EXIST/IMPROVED/A	ADDED: 4/ 4/ 0	
	LESS						GR	REATER		
FUND	THAN						TH	IAN	ALL	
CODE	2023	2023	2024	2025	2026	2027	20)27	YEARS	
——————————————————————————————————————	W ENGINEEDING / PEG	IDONGTOLD ACONGY MAN	ACED BY EDOE							
PHASE: PRELIMINAR DIH	Y ENGINEERING / RES	SPONSIBLE AGENCY: MAN 0	AGED BY FDOT	C		0	0	0	116,269	
DS	27,253	0	0	0		0	0	0	27,253	
טע	21,233	U	U	·		o .	U	U	21,233	

ITEM NUMBER:430655 1 DISTRICT:05 ROADWAY ID:36008000	1	PROJECT DESCRIPTION	COUNTY: MAI				WORK:RESURFACING	*NON-SIS* ADDED: 4/4/0
FUND CODE	LESS THAN 2023	2023	2024	2025	2026	2027	GREATER THAN 2027	ALL YEARS
		PONSIBLE AGENCY: MAI	NAGED BY FDOT					
DIH	116,269	0	0	0	0	0	0	116,269
DS	27,253	0	0	0	0	0	0	27,253
PHASE: RAILROAD &	UTILITIES / RESPONS	SIBLE AGENCY: MANAG	ED BY FDOT					
DDR	65,483	0	0	0	0	0	0	65,483
PHASE: CONSTRUCTION	N / RESPONSIBLE AG	ENCY: MANAGED BY FDO	T					
DDR	147,787	0	0	0	0	0	0	147,787
DIH	69,397	3,490	0	0	0	0	0	72,887
DS	302,671	, , ,	0	0	0	0	0	302,671
NHRE	4,159,940	0	0	0	0	0	0	4,159,940
SA	50,000	0	0	0	0	0	0	50,000
TOTAL 430655 1	4,938,800	3,490	0	0	0	0	0	4,942,290
TOTAL PROJECT:	4,938,800	3,490	0	0	0	0	0	4,942,290

PAGE 4 FLORIDA DEPARTMENT OF TRANSPORTATION OFFICE OF WORK PROGRAM
OCALA-MARION TPO MPO ROLLFORWARD REPORT

TOTAL 433651 1

19,054,198

73,757

47,520

MPO ROLLFORWARD REPOR

HIGHWAYS

DATE RUN: 07/05/2022 TIME RUN: 10.53.54 MBRMPOTP

0

19,175,475

ITEM NUMBER:431797 2	PROJECT DESCRIPTION:NE 25TH AVENUE FROM NE 14TH STREET (SR492) TO NE 24TH STREET	*NON-SIS*
DISTRICT:05	COUNTY: MARION	TYPE OF WORK: ADD LANES & RECONSTRUCT
DONDWAY TD. 2 C000041	DDO TECT I ENCRIL 75 4MT	IANEC EVICE/IMPROVED/ADDED: 2/2/2

DISTRICT:05 ROADWAY ID:36000041			COUN	TY:MARION PROJECT LENGTH	: .754M	:			WORK:ADD LANES & ES EXIST/IMPROVED	
FUND CODE	LESS THAN 2023	2023	2024	2025		2026	2027		GREATER THAN 2027	ALL YEARS
PHASE: PRELIMINAR! ACSA	Y ENGINEERING / RES	FPONSIBLE AGENCY: MA	NAGED BY FDOT	0	0		0	0	0	10,000
TOTAL 431797 2	9,009	991		0	0		0	0	0	10,000
ITEM NUMBER:431797 3 DISTRICT:05 ROADWAY ID:36000041		PROJECT DESCRIPTION		E FROM NE 24TH S FY:MARION PROJECT LENGTH			T		WORK:ADD LANES & : ES EXIST/IMPROVED	
FUND CODE	LESS THAN 2023	2023	2024	2025		2026	2027		GREATER THAN 2027	ALL YEARS
PHASE PRELIMINARY	V ENGINEERING / RES	SPONSIBLE AGENCY: MA	NAGED BY FDOT							
ACSA	1,937	8,063		0	0		0	0	0	10,00
TOTAL 431797 3	1,937	8,063		0	0		0	0	0	10,00
TOTAL PROJECT:	10,946	9,054		0	0		0	0	0	20,00
ROADWAY ID:36570000 FUND CODE	LESS THAN 2023	2023	2024	PROJECT LENGTH	: .741M]	2026	2027	LAN	ES EXIST/IMPROVED GREATER THAN 2027	/ADDED: 4/ 0/ 0 ALL YEARS
———		PONSIBLE AGENCY: MA								
ACSL	10,000	PONSIBLE AGENCY: MA	MAGED BY FDOT	0	0		0	0	0	10,00
ACSN	111,747	0		0	0		0	Ō	0	111,74
SA	131,871	12,912		0	0		0	0	0	144,78
SL	51,687	0		0	0		0	0	0	51,68
SN	2,202,713	0		0	0		0	0	0	2,202,71
		GENCY: MANAGED BY FD	OOT		_		_	_		
ACSL	150,489	0		0	0		0	0	0	150,48
ACSN GFSL	31,250 6,255	0 28,528		0	0		0	0	0	31,25 34,78
GFSL	186,511	28,528		0	0		0	0	0	186,51
SL	467,744	12,484		0	0		0	0	0	480,228
SN	1,309,489	0		0	0		0	0	0	1,309,48
		SIBLE AGENCY: MANAG	ED BY FDOT							
ACSN	1,688,285	0		0	0		0	0	0	1,688,28
GFSL GFSN	150,075 463,490	0		0	0		0	0	0	150,07 463,49
SA	241,951	0		0	0		0	0	0	241,95
SL	992,858	0		0	0		Ö	0	0	992,85
		GENCY: MANAGED BY FD								
ACFP	9,251,404	19,833	47	,520	0		0	0	0	9,318,75
ACSN	190,712	0		0	0		0	0	0	190,71
GFSA	1,004,134	0		0	0		0	0	0	1,004,13
GFSN	220,212	0		0	0		0	0	0	220,21
LF NFP	21,958 250	0		0	0		0	0	0	21,95
NFP SA	169,113	0		0	0		0	0	0	250 169,111
DA 122651 1	10 054 109	73 757	47	E20	0		0	0	0	10 175 475

0

0

TOTAL PROJECT:

2,943,858

22,423

FLORIDA DEPARTMENT OF TRANSPORTATION OFFICE OF WORK PROGRAM MPO ROLLFORWARD REPORT

DATE RUN: 07/05/2022

TIME RUN: 10.53.54

MBRMPOTP

===========

HIGHWAYS

ITEM NUMBER: 433651 4 PROJECT DESCRIPTION: CR 484 FROM SW 20TH AVENUE TO CR 475A *NON-SIS* TYPE OF WORK: LANDSCAPING DISTRICT: 05 COUNTY: MARTON ROADWAY ID:36570000 PROJECT LENGTH: LANES EXIST/IMPROVED/ADDED: 4/ 2/ 0 LESS GREATER FUND THAN THAN ALL 2025 2027 YEARS CODE 2023 2023 2024 2026 2027 PHASE: PRELIMINARY ENGINEERING / RESPONSIBLE AGENCY: MANAGED BY FDOT SN 56,067 5,000 0 0 0 0 0 61,067 PHASE: CONSTRUCTION / RESPONSIBLE AGENCY: MANAGED BY FDOT 0 SN 0 179,725 0 0 0 0 179,725 TOTAL 433651 4 56,067 184,725 0 O 0 0 ٥ 240,792 ITEM NUMBER:443170 1 PROJECT DESCRIPTION:SR 93 (I-75) FROM SUMTER COUNTY TO SR 200 *STS* DISTRICT:05 COUNTY: MARION TYPE OF WORK: RESURFACING LANES EXIST/IMPROVED/ADDED: 3/ 3/ 0 ROADWAY ID:36210000 PROJECT LENGTH: 13.993MI LESS GREATER FUND THAN THAN ALL CODE 2023 2023 2024 2025 2026 2027 2027 YEARS PHASE: PRELIMINARY ENGINEERING / RESPONSIBLE AGENCY: MANAGED BY FDOT ACNP 2,075 24,806 Ω 0 0 0 0 26,881 DDR 317,389 0 0 0 317,389 0 0 0 DTH 20,084 9,958 0 0 0 0 0 30,042 DS 44,244 0 0 0 0 0 0 44,244 NHPP 1,273,066 1,279 0 0 0 0 0 1,274,345 PHASE: CONSTRUCTION / RESPONSIBLE AGENCY: MANAGED BY FDOT ACNP 29,891,661 102,257 0 0 0 0 0 29,993,918 DDR 457,335 0 0 0 457,335 0 0 24,706 DS Ω Ω 0 0 0 0 24,706 TOTAL 443170 1 32,030,560 n ٥ ٥ n 0 32,168,860 138,300 51,585,127 TOTAL PROJECT: 51,140,825 396,782 0 0 0 ٥ 47,520 ITEM NUMBER:445800 1 PROJECT DESCRIPTION: E SR 40 @ SR 492 *NON-SIS* TYPE OF WORK: TRAFFIC SIGNALS DISTRICT:05 COUNTY: MARION ROADWAY ID:36080000 PROJECT LENGTH: .116MI LANES EXIST/IMPROVED/ADDED: 2/ 2/ 0 LESS GREATER FUND THAN THAN ATıTı CODE 2023 2023 2024 2025 2026 2027 2027 YEARS PHASE: PRELIMINARY ENGINEERING / RESPONSIBLE AGENCY: MANAGED BY FDOT ACSS 208,020 Ω 0 0 0 0 0 208,020 DIH 18,934 12,423 0 0 0 0 0 31,357 DS 7,999 0 0 0 7,999 Ω Ω Ω SA 267,327 0 0 0 0 0 0 267,327 PHASE: CONSTRUCTION / RESPONSIBLE AGENCY: MANAGED BY FDOT ACSS 1,800,655 10,000 0 0 0 0 0 1,810,655 LF 104,731 104,731 Ω 0 0 0 0 0 SA 536,192 0 0 0 0 0 536,192 TOTAL 445800 1 2,943,858 22,423 0 0 0 0 0 2,966,281

0

0

0

0

0

2,966,281

OCALA-MARION TPO ===========

FLORIDA DEPARTMENT OF TRANSPORTATION OFFICE OF WORK PROGRAM MPO ROLLFORWARD REPORT

DATE RUN: 07/05/2022 TIME RUN: 10.53.54 MBRMPOTP

HIGHWAYS

==========

ITEM NUMBER:434408 1 DISTRICT:05 ROADWAY ID:36080000	Ē	PROJECT DESCRIPTION	COUNTY: MA			NE 145TH AVE RD	TYPE OF	WORK:RESURFACING NES EXIST/IMPROVED/	*SIS* ADDED: 2/ 2/ 0
FUND CODE	LESS THAN 2023	2023	2024	2025	2026	2027		GREATER THAN 2027	ALL YEARS
PHASE: PRELIMINAR	RY ENGINEERING / RESE	PONSIBLE AGENCY: MAI	NAGED BY FDOT						
DDR DIH	171,358 22,884	0 2,684	0	0		0 0	0	0	171,358 25,568
PHASE: CONSTRUCTI	ON / RESPONSTRIE AGE	ENCY: MANAGED BY FDO	λπ·						
DDR	20,859	0	0	0		0	0	0	20,859
DS	65,344	0	0	0		0	0	0	65,344
NHRE SA	385,107 2,656	0	0	0		0	0	0	385,107 2,656
SN	24,600	0	0	0		0	0	0	24,600
TOTAL 434408 1	692,808	2,684	0	0		0	0	0	695,492
TOTAL PROJECT:	692,808	2,684	0	0		0	0	0	695,492
ITEM NUMBER:435057 1 DISTRICT:05 ROADWAY ID:36210000	F	PROJECT DESCRIPTION	COUNTY: MA					WORK:LIGHTING WES EXIST/IMPROVED/A	*SIS* ADDED: 6/ 0/ 0
FUND CODE	LESS THAN 2023	2023	2024	2025	2026	2027		GREATER THAN 2027	ALL YEARS
PHASE: PRELIMINAR DDR	RY ENGINEERING / RESE 754,972	PONSIBLE AGENCY: MAI	NAGED BY FDOT	0		0	0	0	754,972
DIH	30,088	4,945	0	0		0	Ö	0	35,033
PHASE: CONSTRUCTI		ENCY: MANAGED BY FDO							
DDR DI	82,021	0	0	0		0	0	0	82,021
DIH	2,162,021 61,476	0	0	0		0	0	0	2,162,021 61,476
DS	45,171	0	0	0		Ö	ő	Ö	45,171
HSP	871,302	0	0	0		0	0	0	871,302
SL	34,289	0	0	0		0	0	0	34,289
TOTAL 435057 1 TOTAL PROJECT:	4,041,340 4,041,340	4,945	0	0		0 0	0	0	4,046,285
TOTAL PROJECT:	4,041,340	4,945	0	0		0		0	4,046,285
ITEM NUMBER:435466 1	Ţ	PROJECT DESCRIPTION	T-7E 2 LOCATIONS						*SIS*
DISTRICT: 05	Ė	LROUBCI DESCRIPTION	COUNTY:MA	RION			TYPE OF	WORK: LANDSCAPING	
ROADWAY ID:36210000				JECT LENGTH: 4.36	4MI			NES EXIST/IMPROVED/	ADDED: 6/ 0/ 0
	LESS							GREATER	
FUND CODE	THAN 2023	2023	2024	2025	2026	2027		THAN 2027	ALL YEARS
PHASE: CONSTRUCTI	ON / RESPONSIBLE AGE	ENCY: MANAGED BY FDO	TC						
DER	1,165	0	0	0		0	0	0	1,165
DIH	29,227	51,689	0	0		0	0	0	80,916
DS	586,142	0 E1 690	0 0	0		0 0	0 0	0 0	586,142
TOTAL 435466 1 TOTAL PROJECT:	616,534 616,534	51,689 51,689	0	0		0	0	0	668,223 668,223
TOTAL PROUBCT:	010,534	31,009	U	0		U	U	U	000,223

NHPP

ACNP

FLORIDA DEPARTMENT OF TRANSPORTATION OFFICE OF WORK PROGRAM MPO ROLLFORWARD REPORT

DATE RUN: 07/05/2022

0

0

92,262

69,833

0

0

TIME RUN: 10.53.54

MBRMPOTP

===========

HIGHWAYS

ITEM NUMBER:435492 2 PROJECT DESCRIPTION: SR 40 INTERSECTION IMPROVEMENTS AT MARTIN LUTHER KING BLVD. *NON-SIS* DISTRICT:05 COUNTY: MARION TYPE OF WORK: INTERSECTION IMPROVEMENT ROADWAY ID:36110000 PROJECT LENGTH: LANES EXIST/IMPROVED/ADDED: 4/ 0/ 0 LESS GREATER FUND THAN THAN ALL 2026 YEARS 2023 2023 2024 2025 2027 CODE 2027 PHASE: CONSTRUCTION / RESPONSIBLE AGENCY: MANAGED BY CITY OF OCALA DDR 740,722 0 0 0 0 0 0 740,722 DIH 526 0 0 0 0 0 0 526 PHASE: CONSTRUCTION / RESPONSIBLE AGENCY: MANAGED BY FDOT 0 0 0 0 9,630 DIH 250 9,380 0 TOTAL 435492 2 741,498 9,380 0 0 0 0 0 750,878 TOTAL PROJECT: 741,498 9,380 0 0 0 0 0 750,878 ITEM NUMBER:437344 1 PROJECT DESCRIPTION:SR 200/SW COLLEGE ROAD FROM E OF SW 60TH AVE TO E OF SW 38TH COURT *NON-SIS* DISTRICT:05 COUNTY: MARION TYPE OF WORK: RESURFACING ROADWAY ID:36100000 PROJECT LENGTH: 2.767MI LANES EXIST/IMPROVED/ADDED: 6/ 6/ 0 LESS GREATER FUND THAN THAN ALL CODE 2023 2023 2024 2025 2026 2027 2027 YEARS PHASE: PRELIMINARY ENGINEERING / RESPONSIBLE AGENCY: MANAGED BY FDOT DC 2,720 0 0 0 0 0 2,720 DDR 183,653 0 0 0 0 Ω 183,653 Λ DIH 67,114 4,886 0 0 0 0 0 72,000 DS 34,254 Ω Ω 0 0 Ω Ω 34.254 PHASE: CONSTRUCTION / RESPONSIBLE AGENCY: MANAGED BY FDOT 0 4,959,036 DDR Ω Ω Ω Ω 4,959,036 Ω DIH 14,832 13,622 0 0 0 0 0 28,454 DS 255,045 0 255,045 0 0 0 0 0 5,535,162 TOTAL 437344 1 5,516,654 0 0 0 0 0 18,508 TOTAL PROJECT: 5,516,654 18,508 0 0 0 0 0 5,535,162 ITEM NUMBER:435660 2 PROJECT DESCRIPTION: SR 326 FROM SR 326 RXR CROSS 627142B TO E OF CR 25A (NW GAINESVILE RD) DISTRICT: 05 TYPE OF WORK: ADD TURN LANE(S) COLINTY · MAR TON ROADWAY ID:36180000 PROJECT LENGTH: LANES EXIST/IMPROVED/ADDED: 3/ 0/ 1 .216MI LESS GREATER FUND THAN THAN ATıTı CODE 2023 2023 2024 2025 2026 2027 2027 YEARS PHASE: PRELIMINARY ENGINEERING / RESPONSIBLE AGENCY: MANAGED BY FDOT 0 0 0 0 14,869 DDR 14,869 Ω Ω DI 3,245 0 0 0 0 0 0 3,245 DS 170,487 0 0 0 0 0 0 170,487 NHPP 398,753 0 Ω 0 0 0 0 398,753 SA 115,217 0 0 0 0 0 0 115,217 PHASE: RIGHT OF WAY / RESPONSIBLE AGENCY: MANAGED BY FDOT 2,148 0 0 0 0 0 25,808 ACNP 23,660 DDR 42,383 0 0 0 0 0 42,383 NHPP 435,644 228 0 0 0 0 0 435,872 PHASE: RAILROAD & UTILITIES / RESPONSIBLE AGENCY: MANAGED BY FDOT ACNP 9.738 Ω Ω Ω Ω Ω 9.738 Ω

0

36,841

0

0

0

0

0

0

92,262

32,992

PHASE: CONSTRUCTION / RESPONSIBLE AGENCY: MANAGED BY FDOT

DATE RUN: 07/05/2022 TIME RUN: 10.53.54 MBRMPOTP PAGE 8 FLORIDA DEPARTMENT OF TRANSPORTATION OFFICE OF WORK PROGRAM

OCALA-MARION TPO			(MPO ROLLFORWAR	RD REPORT					MBRMPO
				HIGHWAYS						
DDR	176,510	0		0	0	0		0	0	176,5
DS NHPP	35,444 1,211,587	0 477		0	0	0		0	0	35,44 1,212,06
TOTAL 435660 2	2,741,279	61,206		0	Ö	0		Ö	0	2,802,48
TOTAL PROJECT:	2,741,279	61,206		0	0	0		0	0	2,802,48
ITEM NUMBER:435686 1 DISTRICT:05 ROADWAY ID:36010000		PROJECT DESCRIPTION		1 @ SE 98TH LA Y:MARION PROJECT LENGTH					'WORK:ADD LEFT TUR NES EXIST/IMPROVED	
FUND	LESS THAN								GREATER THAN	7.7.7
CODE	2023	2023	2024	2025		2026	2027		2027	ALL YEARS
	RY ENGINEERING / RES		ANAGED BY FDOT							
DIH DS	38,707 221,456	13,291 0		0	0 0	0		0	0	51,99 221,45
PHASE: CONSTRUCTI	ON / RESPONSIBLE AG	ENCY: MANAGED BY FI	DOT							
DDR	1,211,131	0		0	0	0		0	0	1,211,13
DIH FOTAL 435686 1	12,648 1,483,942	51,654 64,945		0 0	0 0	0 0		0 0	0 0	64,30 1,548,88
OTAL PROJECT:	1,483,942	64,945		0	0	0		0	0	1,548,88
ITEM NUMBER:436879 1 DISTRICT:05 ROADWAY ID:36100000	LESS	PROJECT DESCRIPTION		OF CR 484 TO S Y:MARION PROJECT LENGTH		AVE.			WORK:RESURFACING NES EXIST/IMPROVED GREATER	*NON-SIS*
FUND CODE	THAN 2023	2023	2024	2025		2026	2027		THAN 2027	ALL YEARS
DUACE. DDEI TMINAD		DONGTOIR ACRNOV. M	ANACED BY EDOT							
DC	2,720	0		0	0	0		0	0	2,7
DDR	762,305	0		0	0	0		0	0	762,30
DIH DS	44,667 22,467	7,587 0		0	0	0		0	0	52,25 22,46
PHASE: CONSTRUCTI		ENCY: MANAGED BY FI		0	0	0		0	0	1 200 00
DDR DIH	1,290,088 166,358	0 55		0	0	0		0	0	1,290,08 166,41
DS	6,670,182	0		0	0	0		0	0	6,670,18
NHRE SA	1,729,934 1,532	0		0	0	0		0	0	1,729,93 1,53
OTAL 436879 1	10,690,253	7,642		0	Ö	Ö		Ö	0	10,697,89
OTAL PROJECT:	10,690,253	7,642		0	0	0		0	0	10,697,8
ITEM NUMBER:437339 1 DISTRICT:05 ROADWAY ID:36070000		PROJECT DESCRIPTION		FROM LEVY COUN Y:MARION PROJECT LENGTH		CR 326			' WORK:RESURFACING NES EXIST/IMPROVED	*SIS*
FUND CODE	LESS THAN 2023	2023	2024	2025		2026	2027		GREATER THAN 2027	ALL YEARS
PHASE: PRELIMINAR	RY ENGINEERING / RES	PONSIBLE AGENCY: MA	ANAGED BY FDOT							
DC	1,609	0		0	0	0		0	0	1,60
DDR	550,707	0		0	0	0		0	0	550,70
DIH DS	72,383 26,590	2,862 0		0	0	0		0	0	75,24 26,59
	ON / RESPONSIBLE AG	ENCY: MANAGED BY FI	DOT							,
DDR	6,125,219	0		0	0	0		0	0	6,125,21

PAGE FLORIDA DEPARTMENT OF TRANSPORTATION DATE RUN: 07/05/2022

				OF WORK PROGRAM					TIME RUN: 10.53.54
OCALA-MARION TPO				COLLFORWARD REPORT					MBRMPOTI
				HWAYS					
DIH	62,541	24,916	0	0		0	0	0	87,457
DS	180,037	0	0	0		0	0	0	
TOTAL 437339 1 TOTAL PROJECT:	7,019,086 7,019,086	27,778 27,778	0	0		0	0	0	7,046,864 7,046,864
	7,015,000	2,7,7,0							
ITEM NUMBER:437818 1 DISTRICT:05 ROADWAY ID:36210000	1	PROJECT DESCRIPTION:	:I-75 @ CR 318 INTERC COUNTY:MARI PROJE		MI			F WORK:LANDSCAPING ANES EXIST/IMPROVE	
FUND CODE	LESS THAN 2023	2023	2024	2025	2026	2027		GREATER THAN 2027	ALL YEARS
—— CONCERNICET	ON / RESPONSIBLE AG	DNOV MANAGED DV EDG							
DDR	402,700	ENCI: MANAGED BI FDC	0	0		0	0	0	402,700
DER	5,220	0	0	0		0	0	0	5,220
DIH DS	55,400 134	12,971 0	0	0		0	0	0	68,371 134
TOTAL 437818 1	463,454	12,971	0	0		Ö	Ö	0	476,425
TOTAL PROJECT:	463,454	12,971	0	0		0	0	0	476,425
TTEM NUMBER-437828 1	,	PROJECT DESCRIPTION:	·I-75 @ SW 20TH STREE	°T & T-75 @ SW 43RI	n st				*STS*
ITEM NUMBER:437828 1 DISTRICT:05 ROADWAY ID:36210000		PROJECT DESCRIPTION:	:I-75 @ SW 20TH STREE COUNTY:MARI PROJE					F WORK:LANDSCAPING ANES EXIST/IMPROVE	
DISTRICT:05	LESS THAN	PROJECT DESCRIPTION:	COUNTY: MARI	ON					
DISTRICT:05 ROADWAY ID:36210000	LESS	PROJECT DESCRIPTION:	COUNTY: MARI	ON		2027		ANES EXIST/IMPROVE GREATER	D/ADDED: 6/ 0/ 0
DISTRICT:05 ROADWAY ID:36210000 FUND CODE —— PHASE: CONSTRUCTI	LESS THAN 2023 TON / RESPONSIBLE AG	2023 ENCY: MANAGED BY FDC	COUNTY:MARI PROJE 2024 —————	CON CCT LENGTH: .500N 2025	MI			ANES EXIST/IMPROVE GREATER THAN 2027	D/ADDED: 6/ 0/ 0 ALL YEARS
DISTRICT:05 ROADWAY ID:36210000 FUND CODE —— PHASE: CONSTRUCTI DDR	LESS THAN 2023 ION / RESPONSIBLE AG 431,233	2023 ———————————————————————————————————	COUNTY: MARI PROJE 2024 DT 0	ON CT LENGTH: .500N	MI	0	 	ANES EXIST/IMPROVE GREATER THAN 2027 0	D/ADDED: 6/ 0/ 0 ALL YEARS 431,233
DISTRICT:05 ROADWAY ID:36210000 FUND CODE —— PHASE: CONSTRUCTI DDR DIH	LESS THAN 2023 TON / RESPONSIBLE AGE 431,233 31,796	2023 ENCY: MANAGED BY FDC	COUNTY:MARI PROJE 2024 —————	CON CCT LENGTH: .500N 2025	MI			ANES EXIST/IMPROVE GREATER THAN 2027	D/ADDED: 6/ 0/ 0 ALL YEARS 431,233 47,039
DISTRICT:05 ROADWAY ID:36210000 FUND CODE —— PHASE: CONSTRUCTI DDR	LESS THAN 2023 ION / RESPONSIBLE AG 431,233	2023 ———————————————————————————————————	COUNTY:MARI PROJE 2024 TO 0 0	ON CT LENGTH: .500N	MI	0 0	0 0 0 0	ANES EXIST/IMPROVE GREATER THAN 2027 0 0	D/ADDED: 6/ 0/ 0 ALL YEARS 431,233
DISTRICT:05 ROADWAY ID:36210000 FUND CODE —— PHASE: CONSTRUCTI DDR DIH DS	LESS THAN 2023 ION / RESPONSIBLE AG 431,233 31,796 22,863	2023 ENCY: MANAGED BY FDC 0 15,243 0	COUNTY:MARI PROJE 2024 TO 0 0 0	ON CT LENGTH: .500N 2025 0 0 0	MI	0 0 0	0 0 0	ANES EXIST/IMPROVE GREATER THAN 2027 0 0 0	ALL YEARS 431,233 47,039 22,863
DISTRICT:05 ROADWAY ID:36210000 FUND CODE —— PHASE: CONSTRUCTI DDR DIH DS TOTAL 437828 1	LESS THAN 2023 TON / RESPONSIBLE AGI 431,233 31,796 22,863 485,892 485,892	2023 ENCY: MANAGED BY FDC 0 15,243 0 15,243 15,243	COUNTY: MARI PROJE 2024 DT 0 0 0 0 0 MARION OAKS-SUNRISE/ COUNTY: MARI	2025 0 0 0 0 0 0 0 0 0 0 0 0 0 0 0 0 0	MI 2026 KS GOLF WAY TO	0 0 0 0	0 0 0 0 0 0 0 0 0 0 0 0 0 0 0 0 0 0 0	ANES EXIST/IMPROVE GREATER THAN 2027 0 0 0 0	ALL YEARS 431,233 47,039 22,863 501,135 501,135 *NON-SIS*
DISTRICT:05 ROADWAY ID:36210000 FUND CODE —— PHASE: CONSTRUCTI DDR DIH DS TOTAL 437828 1 TOTAL PROJECT: ITEM NUMBER:440880 1 DISTRICT:05 ROADWAY ID:36000173	LESS THAN 2023 ION / RESPONSIBLE AG 431,233 31,796 22,863 485,892 485,892	2023 ENCY: MANAGED BY FDC 0 15,243 0 15,243 15,243	COUNTY: MARI PROJE 2024 DT 0 0 0 0 0 MARION OAKS-SUNRISE/ COUNTY: MARI	CON CT LENGTH: .500N 2025 0 0 0 0 0 VHORIZON-MARION OAI	MI 2026 KS GOLF WAY TO	0 0 0 0	0 0 0 0 0 0 0 0 0 0 0 0 0 0 0 0 0 0 0	ANES EXIST/IMPROVE GREATER THAN 2027 0 0 0 0 0 0 F WORK:SIDEWALK ANES EXIST/IMPROVE GREATER	ALL YEARS 431,233 47,039 22,863 501,135 501,135 *NON-SIS*
DISTRICT:05 ROADWAY ID:36210000 FUND CODE —— PHASE: CONSTRUCTI DDR DIH DS TOTAL 437828 1 TOTAL PROJECT: ITEM NUMBER:440880 1 DISTRICT:05	LESS THAN 2023 TON / RESPONSIBLE AG 431,233 31,796 22,863 485,892 485,892	2023 ENCY: MANAGED BY FDC 0 15,243 0 15,243 15,243	COUNTY: MARI PROJE 2024 DT 0 0 0 0 0 MARION OAKS-SUNRISE/ COUNTY: MARI	CON CT LENGTH: .500N 2025 0 0 0 0 0 VHORIZON-MARION OAI	MI 2026 KS GOLF WAY TO	0 0 0 0	0 0 0 0 0 0 0 0 0 0 0 0 0 0 0 0 0 0 0	ANES EXIST/IMPROVE GREATER THAN 2027 0 0 0 0 0 F WORK:SIDEWALK ANES EXIST/IMPROVE	ALL YEARS 431,233 47,039 22,863 501,135 501,135 *NON-SIS*
DISTRICT:05 ROADWAY ID:36210000 FUND CODE —— PHASE: CONSTRUCTI DDR DIH DS TOTAL 437828 1 TOTAL PROJECT: ITEM NUMBER:440880 1 DISTRICT:05 ROADWAY ID:36000173 FUND CODE ——	LESS THAN 2023 ION / RESPONSIBLE AG 431,233 31,796 22,863 485,892 485,892	2023 ENCY: MANAGED BY FDC 0 15,243 0 15,243 15,243 PROJECT DESCRIPTION:	COUNTY:MARI PROJE 2024 OT 0 0 0 0 0 MARION OAKS-SUNRISE/ COUNTY:MARI PROJE	CON CT LENGTH: .500N 2025 0 0 0 0 0 (HORIZON-MARION OAI ON CON CT LENGTH: .840N	MI 2026 KS GOLF WAY TO	0 0 0 0 0 0 MARION OAKS	0 0 0 0 0 0 0 0 0 0 0 0 0 0 0 0 0 0 0	ANES EXIST/IMPROVE GREATER THAN 2027 0 0 0 0 0 f WORK:SIDEWALK ANES EXIST/IMPROVE GREATER THAN	ALL YEARS 431,233 47,039 22,863 501,135 501,135 *NON-SIS* D/ADDED: 2/ 0/ 0 ALL
DISTRICT:05 ROADWAY ID:36210000 FUND CODE —— PHASE: CONSTRUCTI DDR DIH DS TOTAL 437828 1 TOTAL PROJECT: ITEM NUMBER:440880 1 DISTRICT:05 ROADWAY ID:36000173 FUND CODE —— PHASE: PRELIMINAR SA	LESS THAN 2023 ION / RESPONSIBLE AG 431,233 31,796 22,863 485,892 485,892 LESS THAN 2023 RY ENGINEERING / RES 63,449	2023 ENCY: MANAGED BY FDC 0 15,243 0 15,243 15,243 PROJECT DESCRIPTION:	COUNTY: MARI PROJE 2024 DT 0 0 0 0 0 MARION OAKS-SUNRISE/ COUNTY: MARI PROJE 2024 JAGED BY FDOT 0	ON CT LENGTH: .500N 2025 0 0 0 0 CHORIZON-MARION OAI CON CCT LENGTH: .840N 2025 0	MI 2026 KS GOLF WAY TO	0 0 0 0 0 0 0 0 0 0 0 0 0 0 0 0 0 0 0	0 0 0 0 0 0 0 0 1 1 1 1 1 1 1 1 1 1 1 1	ANES EXIST/IMPROVE GREATER THAN 2027 0 0 0 0 0 F WORK:SIDEWALK ANES EXIST/IMPROVE GREATER THAN 2027 0	ALL YEARS 431,233 47,039 22,863 501,135 501,135 *NON-SIS* D/ADDED: 2/ 0/ 0 ALL YEARS 63,449
DISTRICT:05 ROADWAY ID:36210000 FUND CODE —— PHASE: CONSTRUCTI DDR DIH DS TOTAL 437828 1 TOTAL PROJECT: ITEM NUMBER:440880 1 DISTRICT:05 ROADWAY ID:36000173 FUND CODE —— PHASE: PRELIMINAR SA TALL	LESS THAN 2023 ION / RESPONSIBLE AGI 431,233 31,796 22,863 485,892 485,892 LESS THAN 2023 RY ENGINEERING / RESI 63,449 35,562	2023 ENCY: MANAGED BY FDC 0 15,243 0 15,243 15,243 PROJECT DESCRIPTION: 2023 PONSIBLE AGENCY: MAN	COUNTY:MARI PROJE 2024 OT O O O O O MARION OAKS-SUNRISE/ COUNTY:MARI PROJE 2024 NAGED BY FDOT O O O	2025 0 0 0 0 0 0 0 0 0 0 0 0 0 0 0 0 0	MI 2026 KS GOLF WAY TO	0 0 0 0 0 0 0 0 0 0 0 0 0 0 0 0 0 0 0	0 0 0 0 0 MANOR TYPE 01 Li	ANES EXIST/IMPROVE GREATER THAN 2027 0 0 0 0 0 f WORK:SIDEWALK ANES EXIST/IMPROVE GREATER THAN 2027 0 0 0	### ALL YEARS #### ANON-SIS* D/ADDED: 2/ 0/ 0 ALL YEARS **NON-SIS* D/ADDED: 2/ 0/ 0 ALL YEARS 63,449 35,605
PHASE: PRELIMINAR PUND CODE PHASE: CONSTRUCTI DDR DIH DS TOTAL 437828 1 TOTAL PROJECT: ITEM NUMBER: 440880 1 DISTRICT: 05 ROADWAY ID: 36000173	LESS THAN 2023 ION / RESPONSIBLE AG 431,233 31,796 22,863 485,892 485,892 LESS THAN 2023 RY ENGINEERING / RES 63,449	2023 ENCY: MANAGED BY FDC 0 15,243 0 15,243 15,243 PROJECT DESCRIPTION:	COUNTY: MARI PROJE 2024 DT 0 0 0 0 0 MARION OAKS-SUNRISE/ COUNTY: MARI PROJE 2024 JAGED BY FDOT 0	ON CT LENGTH: .500N 2025 0 0 0 0 CHORIZON-MARION OAI CON CCT LENGTH: .840N 2025 0	MI 2026 KS GOLF WAY TO	0 0 0 0 0 0 0 0 0 0 0 0 0 0 0 0 0 0 0	0 0 0 0 0 0 0 0 1 1 1 1 1 1 1 1 1 1 1 1	ANES EXIST/IMPROVE GREATER THAN 2027 0 0 0 0 0 F WORK:SIDEWALK ANES EXIST/IMPROVE GREATER THAN 2027 0	ALL YEARS 431,233 47,039 22,863 501,135 501,135 *NON-SIS* D/ADDED: 2/ 0/ 0 ALL YEARS 63,449

TOTAL 445687 1

TOTAL PROJECT:

1,654,586

1,654,586

48,169

48,169

FLORIDA DEPARTMENT OF TRANSPORTATION OFFICE OF WORK PROGRAM OCALA-MARION TPO MPO ROLLFORWARD REPORT

______ HIGHWAYS

DATE RUN: 07/05/2022

TIME RUN: 10.53.54

MBRMPOTP

ITEM NUMBER:441136 1 PROJECT DESCRIPTION:SR25/SR200/US301/US441 FROM CR 25A TO US 301/US441 INTERCHANGE *SIS* DISTRICT:05 COUNTY: MARION TYPE OF WORK: RESURFACING ROADWAY ID:36001000 PROJECT LENGTH: 8.846MI LANES EXIST/IMPROVED/ADDED: 4/ 4/ 0 LESS GREATER FUND THAN THAN ALL 2023 2024 2025 2026 2027 YEARS CODE 2023 2027 PHASE: PRELIMINARY ENGINEERING / RESPONSIBLE AGENCY: MANAGED BY FDOT DDR 1,647,005 0 0 0 0 0 0 1,647,005 DIH 82,499 33,820 0 0 0 0 0 116,319 DS 90,455 0 0 0 0 0 0 90,455 PHASE: CONSTRUCTION / RESPONSIBLE AGENCY: MANAGED BY FDOT 1,491,597 DDR 50.000 Ω Ω Ω 0 0 1.441.597 21,914 DIH 8,119 0 0 0 0 30,033 DS 198,403 0 0 0 0 Ω 198,403 0 GFSL 4,198 0 0 0 0 0 0 4,198 SA 15,197,991 0 0 0 0 0 Ω 15,197,991 SL 679,485 0 0 0 0 0 0 679,485 TOTAL 441136 1 19,363,547 91,939 0 0 0 0 0 19,455,486 TOTAL PROJECT: 19,363,547 91,939 0 0 O ٥ n 19,455,486 ITEM NUMBER:443270 1 PROJECT DESCRIPTION:SR 25 / 200 TO ALACH BRIDGE 360025 & 360026 *NON-SIS* TYPE OF WORK: BRIDGE-REPAIR/REHABILITATION DISTRICT: 05 COUNTY: MARION ROADWAY ID:36030000 PROJECT LENGTH: .790MI LANES EXIST/IMPROVED/ADDED: 4/ 0/ 0 LESS GREATER THAN THAN FUND ATıTı CODE 2023 2023 2024 2025 2026 2027 2027 YEARS PHASE: PRELIMINARY ENGINEERING / RESPONSIBLE AGENCY: MANAGED BY FDOT Ω 0 0 0 0 62,469 BRRP 62,469 Ω DIH 6,602 6,957 0 0 0 0 0 13,559 DS 1,803 0 0 0 Ω 1,803 0 0 PHASE: CONSTRUCTION / RESPONSIBLE AGENCY: MANAGED BY FDOT BRRP 404,049 0 0 0 0 0 404,049 65,486 6,010 0 0 0 0 0 71,496 TOTAL 443270 1 540,409 12,967 0 0 0 0 0 553,376 TOTAL PROJECT: 540,409 0 553,376 12,967 0 0 0 ITEM NUMBER:445687 1 PROJECT DESCRIPTION:US 41 N / S WILLIAMS ST FROM BRITTAN ALEXANDER BRIDGE TO RIVER RD *NON-SIS* DISTRICT:05 COUNTY: MARION TYPE OF WORK: SAFETY PROJECT PROJECT LENGTH: ROADWAY ID:36060000 .100MI LANES EXIST/IMPROVED/ADDED: 2/ 2/ 0 GREATER LESS FUND THAN THAN ALL 2023 2024 2025 2026 2027 YEARS CODE 2023 2027 PHASE: PRELIMINARY ENGINEERING / RESPONSIBLE AGENCY: MANAGED BY FDOT ACSS 158,000 0 0 0 0 0 0 158,000 32,725 50,931 DIH 0 0 0 Ω 18,206 0 DS 5,602 0 0 0 0 0 0 5,602 HSP 2,000 0 0 0 0 Ω 2.000 0 SA 198,586 0 0 0 0 0 0 198,586 PHASE: CONSTRUCTION / RESPONSIBLE AGENCY: MANAGED BY FDOT 0 0 0 0 0 1,126,911 ACSS 1,096,948 29,963 DDR 20,945 Ω Ω Ω Ω Ω Ω 20,945 DS 139,780 0 0 0 0 0 139,780 0

0

0

0

0

0

0

0

0

0

0

1,702,755

1,702,755

PAGE 11 OCALA-MARION TPO

FLORIDA DEPARTMENT OF TRANSPORTATION OFFICE OF WORK PROGRAM MPO ROLLFORWARD REPORT ===========

DATE RUN: 07/05/2022

TIME RUN: 10.53.54 MBRMPOTP

NON-SIS

HIGHWAYS ==========

ITEM NUMBER:448924 1 PROJECT DESCRIPTION: SR-492 OVER CSX RR

DISTRICT:05 ROADWAY ID:36000076	F	PROJECT DESCRIPTION:	COUNTY: MAI	RION JECT LENGTH: .1021	MI		F WORK:BRIDGE-REPAIR ANES EXIST/IMPROVED/	
FUND CODE	LESS THAN 2023	2023	2024	2025	2026	2027	GREATER THAN 2027	ALL YEARS
PHASE: PRELIMINAR	Y ENGINEERING / RESE	PONSIBLE AGENCY: MAN	JAGED BY FDOT					
BRRP	43,595	0	0	0	0	0	0	43,595
DIH	0	2,000	0	0	0	0	0	2,000
PHASE: CONSTRUCTION	ON / RESPONSIBLE AGE	ENCY: MANAGED BY FDO	T					
BRRP	0	387,195	0	0	0	0	0	387,195
DIH	0	2,054	0	0	0	0	0	2,054
TOTAL 448924 1	43,595	391,249	0	0	0	0	0	434,844
TOTAL PROJECT:	43,595	391,249	0	0	0	0	0	434,844
ITEM NUMBER:450506 1 DISTRICT:05 ROADWAY ID:36210000	E	PROJECT DESCRIPTION:	COUNTY: MAI				F WORK:ITS SURVEILLA ANES EXIST/IMPROVED/	
FUND	LESS THAN						GREATER THAN	ALL
CODE	2023	2023	2024	2025	2026	2027	2027	YEARS
PHASE: CONSTRUCTION	ON / DEGRONGIBLE AGE							
DS	ON / RESPONSIBLE AGE	ENCY: MANAGED BY FDO 559,945	0	0	0	0	0	559,945
TOTAL 450506 1	0	559,945	0	0	0	0	0	559,945
TOTAL PROJECT:	0	559,945	0	0	0	0	0	559,945
	211 202 050	-	22 070 520	0	0	0	0	•
TOTAL DIST: 05	211,302,959	8,982,086	23,979,520	0	0	0	0	244,264,565
TOTAL HIGHWAYS	211,302,959	8,982,086	23,979,520	0	U	U	U	244,264,565

PAGE 12

ROADWAY ID:

OCALA-MARION TPO

FLORIDA DEPARTMENT OF TRANSPORTATION OFFICE OF WORK PROGRAM MPO ROLLFORWARD REPORT

> =========== MAINTENANCE

==========

ITEM NUMBER:418107 1 DISTRICT:05

PROJECT DESCRIPTION: MARION PRIMARY IN-HOUSE COUNTY: MARION

PROJECT LENGTH: .000

NON-SIS

DATE RUN: 07/05/2022 TIME RUN: 10.53.54 MBRMPOTP

TYPE OF WORK: ROUTINE MAINTENANCE LANES EXIST/IMPROVED/ADDED: 0/ 0/ 0

FUND CODE	LESS THAN 2023	2023	2024	2025	2026	2027	GREATER THAN 2027	ALL YEARS
PHASE: BRDG/RDWY/	CONTRACT MAINT / RESI	PONSIBLE AGENCY: MAI	NAGED BY FDOT					
D	41,108,435	1,831,973	1,831,973	1,831,973	1,831,973	1,831,973	0	50,268,300
TOTAL 418107 1	41,108,435	1,831,973	1,831,973	1,831,973	1,831,973	1,831,973	0	50,268,300
TOTAL PROJECT:	41,108,435	1,831,973	1,831,973	1,831,973	1,831,973	1,831,973	0	50,268,300
TOTAL DIST: 05	41,108,435	1,831,973	1,831,973	1,831,973	1,831,973	1,831,973	0	50,268,300
TOTAL MAINTENANCE	41,108,435	1,831,973	1,831,973	1,831,973	1,831,973	1,831,973	0	50,268,300

PAGE 13

ROADWAY ID:36000042

PAGE 13

OCALA-MARION TPO

FLORIDA DEPARTMENT OF TRANSPORTATION
OFFICE OF WORK PROGRAM
MPO ROLLFORWARD REPORT

RAIL

==========

ITEM NUMBER:431798 3 PROJECT DESCRIPTION:NE 36TH AVENUE FROM NE 20TH PLACE TO NORTH OF NE 25TH STREET DISTRICT:05 COUNTY:MARION

PROJECT LENGTH: .350MI

SIS
TYPE OF WORK:RAIL CAPACITY PROJECT
LANES EXIST/IMPROVED/ADDED: 2/ 0/ 0

DATE RUN: 07/05/2022

TIME RUN: 10.53.54

MBRMPOTP

FUND CODE	THAN 2023 202	3 2024	2025	2026	2027	GREAT THAN 2027	Al	LL EARS
PHASE: PRELIMINARY	ENGINEERING / RESPONSIB	LE AGENCY: MANAGED BY FDO	T					
DIH	14,412	0	0	0	0	0	0	14,412
PHASE: RIGHT OF WAY	/ RESPONSIBLE AGENCY: 1	MANAGED BY FDOT	0	0	0	0	0	41,821
PHASE: CONSTRUCTION	,	MANAGED BY FDOT						,
DS	79,100	0	0	0	0	0	0	79,100
TOTAL 431798 3	135,333	0	0	0	0	0	0	135,333
TOTAL PROJECT:	135,333	0	0	0	0	0	0	135,333
TOTAL DIST: 05	135,333	0	0	0	0	0	0	135,333
TOTAL RAIL	135,333	0	0	0	0	0	0	135,333

ITEM NUMBER:427188 2

OCALA-MARION TPO

FLORIDA DEPARTMENT OF TRANSPORTATION OFFICE OF WORK PROGRAM MPO ROLLFORWARD REPORT

DATE RUN: 07/05/2022

TIME RUN: 10.53.54

NON-SIS

MBRMPOTP

TRANSIT

==========

PROJECT DESCRIPTION: SUNTRAN/OCALA/MARION URB.CAP/OPER. FIXED ROUTE FTA SECTION 5307-2009

ROADWAY ID:			PROJ	ECT LENGTH: .000		L	ANES EXIST/IMPROVED/	ADDED: 0/ 0/ 0
FUND CODE	LESS THAN 2023	2023	2024	2025	2026	2027	GREATER THAN 2027	ALL YEARS
PHASE: CAPITAL , FTA LF TOTAL 427188 2 TOTAL PROJECT:	/ RESPONSIBLE AGENCY 0 0 0 0 0		COUNTY TRANSIT 2,541,196 635,299 3,176,495 3,176,495	2,617,431 654,398 3,271,829 3,271,829	2,617,431 654,398 3,271,829 3,271,829	2,617,431 654,398 3,271,829 3,271,829	0 0 0 0	29,082,407 7,270,722 36,353,129 36,353,129
ITEM NUMBER:445377 I DISTRICT:05 ROADWAY ID:	1	PROJECT DESCRIPTION:	COUNTY: MAR		CAPITAL		F WORK:CAPITAL FOR F ANES EXIST/IMPROVED/	
FUND CODE	LESS THAN 2023	2023	2024	2025	2026	2027	GREATER THAN 2027	ALL YEARS
PHASE: CAPITAL , FTA LF TOTAL 445377 1 TOTAL PROJECT:	/ RESPONSIBLE AGENCY 0 0 0 0 0 0	985,093 246,274 1,231,367	0 0 0 0	0 0 0 0	0 0 0 0	0 0 0	0 0 0 0	985,093 246,274 1,231,367 1,231,367
ITEM NUMBER:448170 I DISTRICT:05 ROADWAY ID:	1	PROJECT DESCRIPTION:	COUNTY: MAR		CAPITAL FIXED ROUTE	TYPE O	F WORK:CAPITAL FOR F ANES EXIST/IMPROVED/	
DISTRICT:05	LESS THAN 2023	PROJECT DESCRIPTION:	COUNTY: MAR	ION	CAPITAL FIXED ROUTE	TYPE O		IXED ROUTE
DISTRICT:05 ROADWAY ID:	LESS THAN	2023 : MANAGED BY OCALA 376,569 94,142 470,711	COUNTY: MAR PROJ	ION ECT LENGTH: .000		TYPE O L	ANES EXIST/IMPROVED/ GREATER THAN	IXED ROUTE ADDED: 0/ 0/ 0 ALL
DISTRICT:05 ROADWAY ID: FUND CODE PHASE: CAPITAL FTA LF TOTAL 448170 1	LESS THAN 2023 / RESPONSIBLE AGENCY 0 0 0 0	2023 : MANAGED BY OCALA 376,569 94,142 470,711	COUNTY: MAF PROJ 2024 0 0 0 0 0 MARION - OCALA SUNT COUNTY: MAF	2025 0 0 0 RAN SECTION 5307 AR	2026	2027 0 0 0 0	ANES EXIST/IMPROVED/ GREATER THAN 2027 0 0 0	ALL YEARS 376,569 94,142 470,711 470,711 *NON-SIS*
DISTRICT:05 ROADWAY ID: FUND CODE PHASE: CAPITAL FTA LF TOTAL 448170 1 TOTAL PROJECT: ITEM NUMBER:449238 1	LESS THAN 2023 / RESPONSIBLE AGENCY 0 0 0 0	2023 	COUNTY: MAF PROJ 2024 0 0 0 0 0 MARION - OCALA SUNT COUNTY: MAF	ION ECT LENGTH: .000 2025 0 0 0 0 RAN SECTION 5307 AR	2026	2027 0 0 0 0	ANES EXIST/IMPROVED/ GREATER THAN 2027 0 0 0 0 0 F WORK: CAPITAL FOR F	ALL YEARS 376,569 94,142 470,711 470,711 *NON-SIS*

PAGE 15

OCALA-MARION TPO

FLORIDA DEPARTMENT OF TRANSPORTATION OFFICE OF WORK PROGRAM MPO ROLLFORWARD REPORT

==========

TRANSIT ========== DATE RUN: 07/05/2022 TIME RUN: 10.53.54 MBRMPOTP

ROADWAY ID:36000042

OCALA-MARION TPO

FLORIDA DEPARTMENT OF TRANSPORTATION OFFICE OF WORK PROGRAM MPO ROLLFORWARD REPORT -------

FLA. RAIL ENT.

ITEM NUMBER:431798 3 PROJECT DESCRIPTION:NE 36TH AVENUE FROM NE 20TH PLACE TO NORTH OF NE 25TH STREET DISTRICT:05 COUNTY:MARION

PROJECT LENGTH: .350MI

SIS
TYPE OF WORK:RAIL CAPACITY PROJECT
LANES EXIST/IMPROVED/ADDED: 2/ 0/ 0

DATE RUN: 07/05/2022

TIME RUN: 10.53.54

MBRMPOTP

FUND	LESS THAN						GREATER THAN	ALL
CODE	2023	2023	2024	2025	2026	2027	2027	YEARS
PHASE: PRELIMINA	ARY ENGINEERING / RESPO	ONSIBLE AGENCY: MANA	AGED BY FDOT					
DPTO	2,611,305	0	0	0	0	0	0	2,611,305
PHASE: RIGHT OF	WAY / RESPONSIBLE AGE	NCY: MANAGED BY FDO	ľ					
TRIP	15,066,017	0	0	0	0	0	0	15,066,017
PHASE: RAILROAD	& UTILITIES / RESPONS	IBLE AGENCY: MANAGEI	BY FDOT					
LF	592,367	266,191	0	0	0	0	0	858,558
TRIP	71,955	0	0	0	0	0	0	71,955
PHASE: CONSTRUCT	TION / RESPONSIBLE AGE	NCY: MANAGED BY FDOT	ľ					
DPTO	78,094	0	0	0	0	0	0	78,094
DS	507,541	38,890	0	0	0	0	0	546,431
LF	299,907	39,311	0	0	0	0	0	339,218
TRIP	17,713,191	0	0	0	0	0	0	17,713,191
TOTAL 431798 3	36,940,377	344,392	0	0	0	0	0	37,284,769
TOTAL PROJECT:	36,940,377	344,392	0	0	0	0	0	37,284,769
TOTAL DIST: 05	36,940,377	344,392	0	0	0	0	0	37,284,769
TOTAL FLA. RAIL ENT.	36,940,377	344,392	0	0	0	0	0	37,284,769

OCALA-MARION TPO

FLORIDA DEPARTMENT OF TRANSPORTATION OFFICE OF WORK PROGRAM MPO ROLLFORWARD REPORT ______

DATE RUN: 07/05/2022

TIME RUN: 10.53.54

MBRMPOTP

MISCELLANEOUS _____

ITEM NUMBER: 426179 1 PROJECT DESCRIPTION:SILVER SPRINGS STATE PARK PEDESTRIAN BRIDGES *NON-SIS* DISTRICT:05 COUNTY: MARION TYPE OF WORK: MISCELLANEOUS CONSTRUCTION ROADWAY ID: PROJECT LENGTH: LANES EXIST/IMPROVED/ADDED: 0/ 0/ 0 LESS GREATER FUND THAN THAN ALL 2025 2027 YEARS CODE 2023 2023 2024 2026 2027 PHASE: PRELIMINARY ENGINEERING / RESPONSIBLE AGENCY: MANAGED BY FDOT TALL 244,045 20,400 0 0 0 0 0 264,445 TALN 287,347 0 0 0 0 0 287,347 TALT 799,825 83,250 0 0 0 0 0 883,075 PHASE: CONSTRUCTION / RESPONSIBLE AGENCY: MANAGED BY FDOT 5,280 DIH 0 0 0 0 5,280 Ω Ω SL 1,872,596 0 0 1,872,596 0 0 11,289 11,289 TALL 0 0 0 0 0 0 TALN 0 0 166,133 0 0 0 0 166,133 TALT 0 1,610,141 0 0 0 0 1,610,141 PHASE: ENVIRONMENTAL / RESPONSIBLE AGENCY: MANAGED BY FDOT 0 SA 0 50,000 0 0 0 0 50,000 TOTAL 426179 1 153,650 0 5,150,306 1,331,217 3,665,439 0 n 0 TOTAL PROJECT: 1,331,217 153,650 3,665,439 0 0 0 0 5,150,306 ITEM NUMBER:436474 2 PROJECT DESCRIPTION: SADDLEWOOD ELEMENTARY SIDEWALK IMPROVEMENTS *NON-SIS* DISTRICT:05 TYPE OF WORK: SIDEWALK COUNTY: MARION ROADWAY ID: PROJECT LENGTH: LANES EXIST/IMPROVED/ADDED: 0/ 0/ 0 LESS GREATER FUND THAN THAN ALL CODE 2023 2023 2024 2025 2026 2027 2027 YEARS PHASE: CONSTRUCTION / RESPONSIBLE AGENCY: MANAGED BY FDOT 0 3,910 SL 3,910 0 0 0 0 0 TALL 0 545 0 0 0 0 545 PHASE: CONSTRUCTION / RESPONSIBLE AGENCY: MANAGED BY MARION COUNTY BOARD OF COUNTY C 0 0 0 8,189 LF 8,189 0 0 0 SL 545 0 0 0 0 0 0 545 271,178 0 0 0 271,178 TALL 0 0 0 TALT 28,918 Ω Ω Ω Ω Ω Ω 28,918 TOTAL 436474 2 308.830 4.455 0 0 0 0 0 313,285 ITEM NUMBER: 436474 4 PROJECT DESCRIPTION: SADDLEWOOD ELEMENTARY SIDEWALK IMPROVEMENTS *NON-SIS* TYPE OF WORK: SIDEWALK DISTRICT:05 COUNTY: MARTON ROADWAY ID: PROJECT LENGTH: LANES EXIST/IMPROVED/ADDED: 0/ 0/ 0 LESS GREATER FUND THAN THAN ALL CODE 2023 2023 2024 2025 2026 2027 2027 YEARS PHASE: CONSTRUCTION / RESPONSIBLE AGENCY: MANAGED BY FDOT LF 83,765 Λ 0 0 0 0 98,130 14,365 TALL 12,000 0 0 0 0 0 12,000 TOTAL 436474 4 95,765 14,365 0 0 0 0 0 110,130

GRAND TOTAL

OCALA-MARION TPO

292,620,556

37,222,430

32,653,427

LESS

THAN

FUND

FLORIDA DEPARTMENT OF TRANSPORTATION OFFICE OF WORK PROGRAM MPO ROLLFORWARD REPORT

DATE RUN: 07/05/2022

ALL

0

377,807,819

GREATER

THAN

TIME RUN: 10.53.54

MBRMPOTP

=========== MISCELLANEOUS ==========

ITEM NUMBER:436474 5 PROJECT DESCRIPTION: LEGACY ELEMENTARY SCHOOL SIDEWALKS *NON-SIS* DISTRICT:05 COUNTY: MARION TYPE OF WORK: SIDEWALK ROADWAY ID: PROJECT LENGTH: .000 LANES EXIST/IMPROVED/ADDED: 0/ 0/ 0

CODE	2023	2023	2024	2025	2026	2027	2027	YEARS
PHASE: CONSTRUCT	rion / responsible A	GENCY: MANAGED BY FDOT	г					
LF	260,159		0	0	0	0	0	304,583
SL	28,181		0	0	0	0	0	28,181
TALT	7,819		0	0	0	0	0	7,819
TOTAL 436474 5	296,159	44,424	0	0	0	0	0	340,583
TOTAL PROJECT:	700,754	63,244	0	0	0	0	0	763,998
ITEM NUMBER:439310 I DISTRICT:05 ROADWAY ID:	L	PROJECT DESCRIPTION:	COUNTY: MAR		ET TO NE 5TH STREET		WORK:BIKE PATH/TRANES EXIST/IMPROVED	
FUND CODE	LESS THAN 2023	2023	2024	2025	2026	2027	GREATER THAN 2027	ALL YEARS
PHASE: CONSTRUCT	rion / responsible A	GENCY: MANAGED BY CITY	Y OF OCALA					
LF	194,476		0	0	0	0	0	194,476
TALL	650,316		0	0	0	0	0	650,316
TALT								
	245,472	0	0	0	0	0	0	245,472
PHASE: CONSTRUCT	·	GENCY: MANAGED BY FDOT	0	0	0	0	0	245,472
PHASE: CONSTRUCT	rion / Responsible Ac	GENCY: MANAGED BY FDOT	0 r	0	0	0	0	101
PHASE: CONSTRUCT DIH TALT	TION / RESPONSIBLE AC 0 11,217	GENCY: MANAGED BY FDOT 101 0	0 C 0	0 0 0	0 0 0	0 0 0	0 0 0	101 11,217
PHASE: CONSTRUCT DIH TALT TOTAL 439310 1	TION / RESPONSIBLE AG 0 11,217 1,101,481	GENCY: MANAGED BY FDOT	0 0 0 0	0 0 0	0 0 0	0 0 0	0 0 0	101 11,217 1,101,582
PHASE: CONSTRUCT DIH TALT TOTAL 439310 1 TOTAL PROJECT:	TION / RESPONSIBLE AG 0 11,217 1,101,481 1,101,481	GENCY: MANAGED BY FDOT 101 0 101 101	0 T 0 0	0 0 0 0	0 0 0 0	0 0 0 0	0 0 0 0	101 11,217 1,101,582 1,101,582
PHASE: CONSTRUCT DIH TALT TOTAL 439310 1	TION / RESPONSIBLE AG 0 11,217 1,101,481	GENCY: MANAGED BY FDOT 101 0 101 101	0 0 0 0 0 3,665,439	0 0 0 0	0 0 0 0	0 0 0 0	0 0 0 0	245,472 101 11,217 1,101,582 1,101,582 7,015,886

5,103,802

5,103,802

5,103,802



TO: Committee Members

FROM: Rob Balmes, Director

RE: 2045 Long Range Transportation Plan (LRTP) Amendment

The Ocala Marion Transportation Planning Organization (TPO) will hold a public hearing on **September 27, 2022 at 4:00 p.m.** at the **Marion County Commission Auditorium, located at 601 SE 25th Avenue**, Ocala, FL 34471. The public hearing is for an amendment to the 2045 Long Range Transportation Plan (LRTP).

The amendment is being proposed based on local/state requests, state appropriations, project updates, and to ensure appropriate consistency between the Fiscal Years 2023 to 2027 Transportation Improvement Program (TIP) and 2045 LRTP. The Florida LRTP Amendment Threshold document was used as a reference to guide the process. The following summarizes the proposed changes in this amendment cycle.

Cost Feasible Projects

- CR 484 at Marion Oaks, Intersection Improvements (Add 2021 to 2025)
 - o Programmed in Fiscal Years (FY) 2023 to 2027 TIP
 - FY 2023, 2024
- CR 484 at SW 135th, Intersection Improvements (Add 2021 to 2025)
 - o Programmed in FY 2023 to 2027 TIP
 - FY 2023, 2024
- Dunnellon Trail from River View to Rainbow River Bridge, Multimodal Trail (Add 2021 to 2025)
 - State Appropriations Funding
 - FY 2023
- Emerald Road Extension from SE 92nd Loop Road to Florida Northern Rail, New Roadway (Add 2021 to 2025)
 - o Programmed in FY 2023 to 2027 TIP
 - FY 2023
- NE 8th Avenue from SR 40 to SR 492, Roundabouts (Add 2026 to 2030)
 - o Programmed in FY 2023 to 2027 TIP
 - FY 2027
- NW 44th Avenue from SR 40 to NW 11th Street, New Roadway (Add/Change 2021 to 2025)
 - State Appropriations Funding
 - FY 2023

A transportation system that supports growth, mobility, and safety through leadership and planning

Marion County • City of Belleview • City of Dunnellon • City of Ocala

- SW 44th Avenue from SR 200 to SW 20th Street, Widen to 4 Lanes (Change 2026 to 2030)
 - Change Improvement from New 4 lane to Widen to 4 lanes per City of Ocala request
 - Update 'Other Roads' Funding from \$36.27 Million to \$4 Million. Plus Local Funding of \$4 Million.
- SW 44th Avenue from SW 20th Street to SR 40, Widen to 4 Lanes (Change, Move 2026 to 2030)
 - Change Project Limits from SW 13th Street to SR 40 to SW 20th Street to SR 40 per City of Ocala request
 - O Update 'Other Roads' Funding from \$10.81 Million to \$2.55 Million. Plus Local Funding of \$2.55 Million.
- SR 35/58th Avenue (Baseline) at CR/SR 464, Intersection/Flyover (Add 2036 to 2040)
 - o Add to Cost Feasible per request of Marion County
 - o Funding is available in Cost Feasible Plan 2036 to 2045 10-year timeband to support addition of project
 - Year of Expenditure (YOE) Cost Estimates provided by Marion County Office of County Engineer with LRTP inflation factor
- SW 60th Avenue from SW 54th Street to SECO Energy Drive, Intersection Improvements (Add 2021 to 2025)
 - o Programmed in FY 2023 to 2027 TIP
 - FY 2023, 2024
- SR 40 from SW 40th Avenue to SW 27th Avenue, Turn Lanes (Update 2026 to 2030, TIP Consistency)
 - o Currently in 2045 Cost Feasible Plan (2026 to 2030 timeband)
 - o Partly Programmed in FY 2023 to 2027 TIP
 - FY 2023, 2024
 - o Update construction cost 2026 to 2030 based on current FDOT estimate
- SR 40 at SR 35, Intersection/Roundabout (Update 2026 to 2030)
 - o Currently in 2045 Cost Feasible Plan (2031 to 2035 timeband)
 - Update YOE Construction Cost based on FDOT roundabout study with LRTP inflation factor
- US 441 at SR 464 (Update 2026 to 2030, TIP Consistency)
 - o Currently in 2045 Cost Feasible Plan (2026 to 2030 timeband)
 - o Programmed in FY 2023 to 2027 TIP
 - FY 2025, 2026, 2027
 - Update project costs in 2026 to 2030 timeband

Unfunded Projects (Needs List)

• NW 35th Avenue from NW 49th/35th to NW 63rd Street, New 4 Lane (Add)

Included with this memo is Chapter 7 – Funding the Plan of the 2045 LRTP with revisions highlighted in red for ease of tracking and review. The most current adopted LRTP documents are available on the TPO's website at:

https://ocalamariontpo.org/plans-and-programs/long-range-transportation-plan-lrtp

If you have any questions or concerns, please contact me at: 438-2631.

OCALA MARION 2045 LONG RANGE TRANSPORTATION PLAN Amendment #1

OCALA MARION TRANSPORTATION PLANNING ORGANIZATION

Committee Meetings September 13, 2022



Overview

The LRTP amendment is proposed based on:

- Local, State Requests
- State Appropriations
- Project Updates and
- Planning-level consistency with FY 2023 to 2027 Transportation Improvement Program



Schedule

- Call for Amendments April to May
- 30-day Public Notice August 25
- TAC and CAC Presentations Sept. 13
- TPO Board Public Hearing
 - > September 27, 2022



Proposed Changes

- Chapter 7 Funding the Plan
 - Revenue/Cost Balance Table Changes

TABLE 7.12: COST FEASIBLE PLAN REVENUE/COST BALANCE TABLE (IN MILLIONS YOE \$)

	20) 21-20	25 ¹	20	26-20	30	20	31-20	35	20	36-20	40	20	41-20	45	20	Total 026-20	45
Funding Souce ²	Revenue	Cost	Balance ³	Revenue	Cost	Balance ³	Revenue	Cost	Balance ³	Revenue	Cost	Balance ³	Revenue	Cost	Balance ³	Revenue	Cost	Balance ³
State/Fed	<mark>eral</mark>																	
Other Roads ⁴	\$78.40	\$78.40	\$0.00	\$175.30	\$182.25 \$185.53	\$6.95 - \$10.23	\$189.20	\$194.69 \$180.90	\$5.49 \$8.30	\$196.80	\$188.00 \$199.03	\$0.93	\$196.80	\$192.18	\$4.62	\$758.1	\$757.1 \$757.6	\$1.0 \$ 0.0
SIS	\$141.83	\$141.83	·	\$185.30	\$185.30	\$0.00	\$730.43	\$730.43	\$0.00	\$349.89	\$349.89	\$0.00	\$56.86	\$56.86	\$0.00	\$1,322.5	\$1,322.5	\$0.0
Total	\$78.40	\$78.40	\$0.00	\$360.60	\$367.55	-\$6.95	\$919.63	\$925.11	-\$5.49	\$546.69	\$537.89	\$8.80	\$253.66	\$249.04	\$4.62	\$2,080.6	\$2,079.6	\$1.0
	\$141.83	\$141.83			\$370.83	-\$10.23		\$911.33	\$8.30		\$548.92	-\$2.23					\$2,080.1	\$0.5



Proposed Changes

FY 2021 to 2025 LRTP Timeband State Appropriation Projects FY 2023 to 2027 TIP Consistency



State Appropriations

Dunnellon Trail (\$2,537,000)

- From River View to Rainbow River Bridge
- Fiscal Year (FY 2023)

NW 44th Avenue (\$8,000,000)

- SR 40 to NW 11th
- Fiscal Year (FY 2023)



TIP Consistency

CR 484 at Marion Oaks (\$536,625)

- Intersection Improvements
- Fiscal Year (FY 2023, 2024)

CR 484 at SW 135th (\$458,310)

- Intersection Improvements
- Fiscal Year (FY 2023)



TIP Consistency

Emerald Road Extension (\$9,650,000)

- New Roadway
- Fiscal Year (FY 2023)

SW 60th from SW 54th to SECO (\$247,061)

- Intersection Improvements
- Fiscal Year (FY 2023, 2024)

FIGURE 7.2: 2021-2025 PROJECTS 318 225 225A 75 NE 90 STREET RD 326 464B 328 41 475 450 Legend Local Road Intersection — Local Roadway Projects ☑ Sidewalk Projects 10 Miles State Road Intersection — State Roadway Projects — Trail/Sidewalk Projects



Proposed Changes

FY 2026 to 2030 LRTP Timeband FY 2023 to 2027 TIP Consistency Project Cost, limits changes



TIP Consistency, Project Changes

NE 8th Ave, SR 40 to SR 492 (\$4,452,000)

- Roundabouts
- Fiscal Year (FY 2027)

SW 44th from SR 200 to SW 20th

- Widen to 4 lanes
- \$2,550,000 'Other Roads' Funding



TIP Consistency, Project Changes

SW 44th from SW 20th to SR 40

- Widen to 4 lanes
- \$4,000,000 'Other Roads' Funding

SR 40, SW 40th to SW 27th

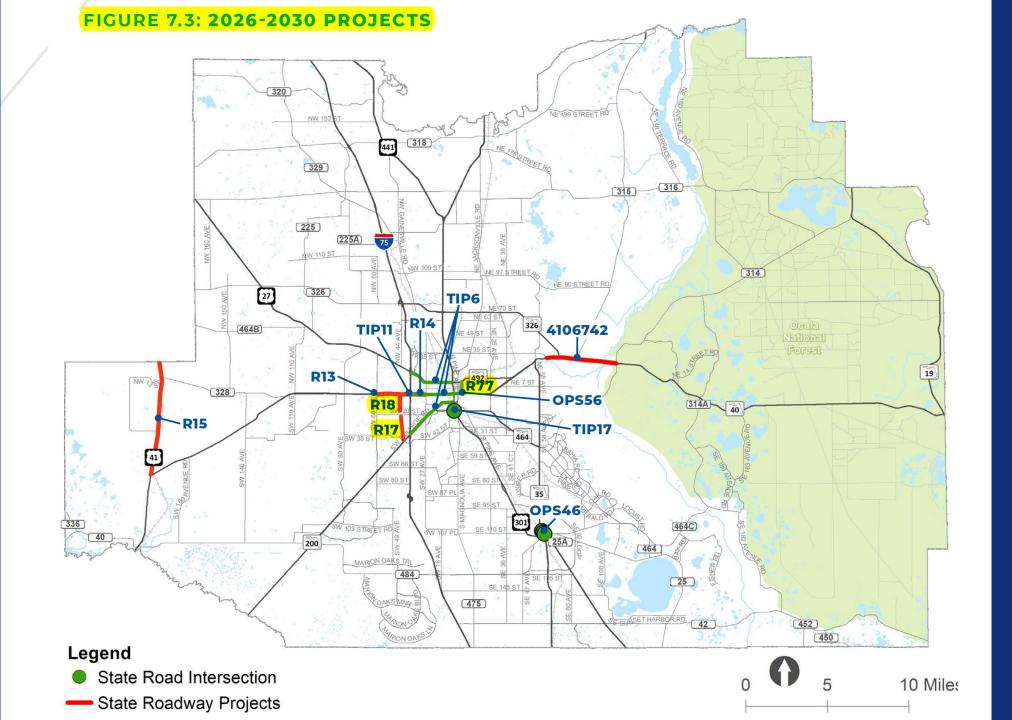
- Turn Lanes
- \$5,500,000 'Other Roads' Construction



TIP Consistency, Project Changes

US 441 at SR 464 Intersection

- FY 2025, 2026, 2027
- \$3,277,000 'Other Roads' Funding





Proposed Changes

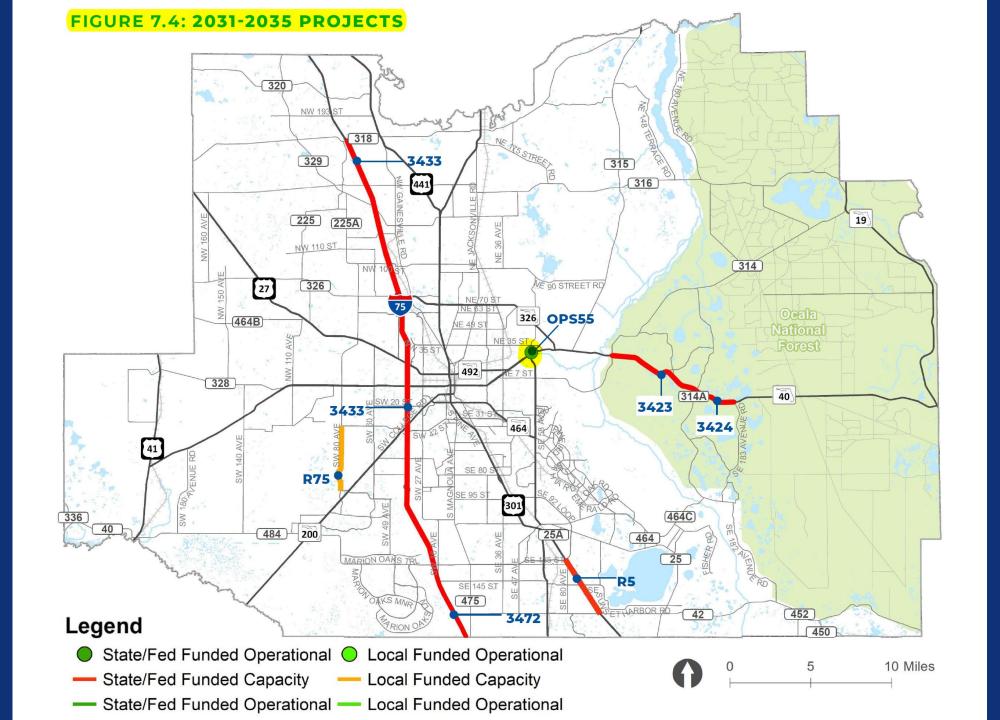
FY 2031 to 2035 LRTP Timeband Project Cost, Improvement changes



TIP Project Changes

SR 40 at SR 35 Intersection

- Intersection/Roundabout
- \$9,350,000 'Other Roads' Funding





Proposed Changes

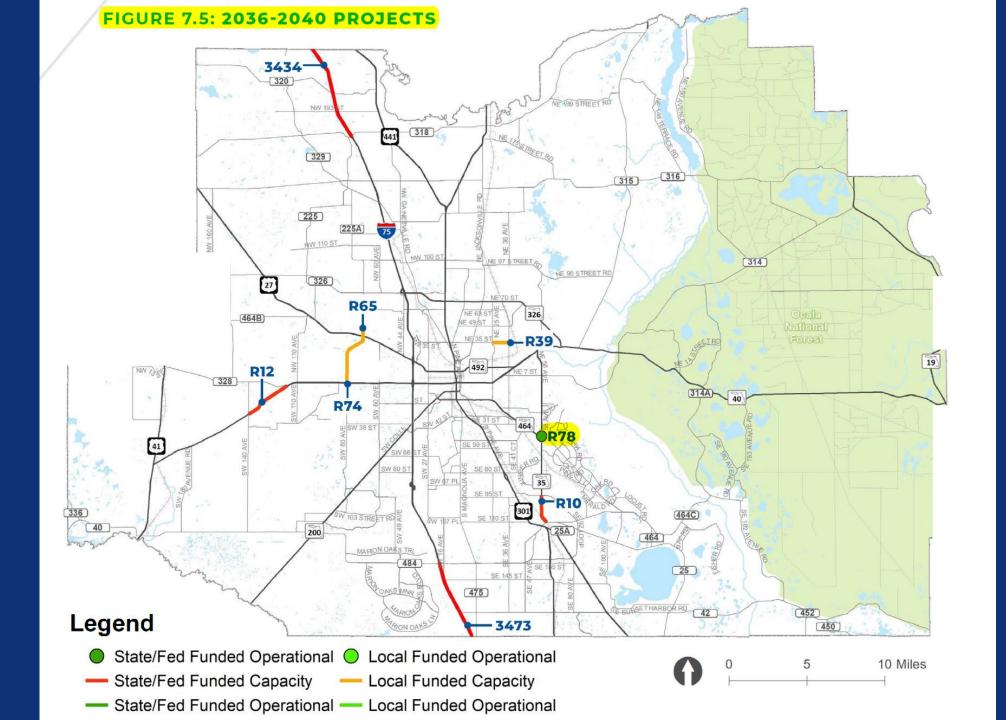
FY 2036 to 2040 LRTP Timeband Addition of Project



Project Changes

SR 35/58th (Baseline) at CR/SR 464

- Intersection/Flyover
- \$35,050,000 'Other Roads' Funding





Proposed Changes

2045 Unfunded Needs Project Addition



Project Changes

NW 35th Avenue, NW 49th/35th to NW 63rd • New 4 Lane

FIGURE 7.9: UNFUNDED ROADWAY PROJECTS 441 318 316 225 NE 90 STREET RD 27 (464B) 19 328 SW 87 PL 301 25 GETHARBOR RD 42 450 Legend Local Road Intersection State Road Operational 10 Miles Local Roadway Capacity State Roadway Capacity LocalRoadway Operational State Roadway Operational



Questions or Comments?







AMENDMENT #1 - DRAFT FOR PUBLIC REVIEW

OCALA MARION 2045 LONG RANGE TRANSPORTATION PLAN

OCALA MARION TRANSPORTATION PLANNING ORGANIZATION

ADOPTED NOVEMBER 24, 2020 MODIFICATION #1, JANUARY 25, 2022 AMENDMENT #1, SEPTEMBER 27, 2022 Updates highlighted in Red for public review

CHAPTER 7. FUNDING THE PLAN

Cost Feasible Plan

The culmination of the LRTP planning process is a Cost Feasible Plan (CFP) of multimodal improvement needs that address local needs, desires, and priorities based on public and stakeholder input; a performance-based needs assessment analysis; and revenue expected to be available in the future. The TPO's commitment to multi-faceted investment strategy that does not rely solely on traditional roadway capacity improvements is reflected in the package of improvements in the CFP.

The 2045 CFP also adheres to the federal requirement to practice performance-based planning through the analysis and prioritization of goal-specific data to estimate the need for infrastructure improvements as well as the impacts and benefits of the identified needs.

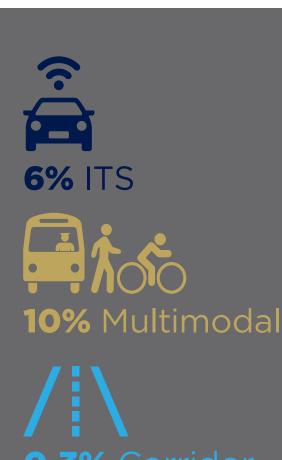
The CFP is structured in 5- and 10-year time bands, each of which is represented in year of expenditure dollars, inflated using rates prepared by the Florida Department of Transportation (FDOT). The first time band (2021-2025) includes improvements that have been programmed in the FDOT Work Program and the TPO Transportation Improvement Program. The remaining time bands include projects that were identified, prioritized, and included in respective bands based on project cost estimates and revenue forecasts, for which specific improvements are eligible.

Sixteen percent of the non-SIS projected revenue available for infrastructure improvements is allocated to three boxed fund categories of improvements in the 2026-2045 period. The three boxed fund programs include Intelligent Transportation System (ITS) projects, multimodal projects, and corridor studies. The remainder of the projected revenues are allocated to specific roadway projects, including both capacity and operational roadway improvements. Eightvfour percent of non-SIS revenues were allocated to state and local roadway improvements and the remaining sixteen percent to boxed funds programs. The Other Roads & ROW revenue program is a State/Federal funding source, but in non-Transportation Management Area regions, up to fifteen percent of the Other Roads revenues may be allocated to non-state facilities. In the 2045 CFP, twelve percent of this program funding was used to include four roadway improvement projects on non-state roadways.

Roadway Capacity and Operational **Improvements**

The Cost Feasible Plan includes almost 120 centerline miles of roadway capacity improvements, including widening existing roads and new roadway segments. It also includes thirteen intersection improvements, including one new interchange at I-75 and NW 49th St, two existing interchange improvements at US 27 and

484, and nine intersection improvements in various locations across the County. The total cost of non-SIS roadway improvements in the Cost Feasible Plan is \$940.5 million, including the improvements funded in the first five years between 2021 and 2025. The prioritized roadway improvements included in the outer years of the Cost Feasible Plan are listed and mapped on the following pages by five-year timeband.







82% Roadway Capacity



2% Roadway Operational

Projects in Environmental Justice Areas

A summary of planned investments within Environmental Justice (EJ) areas provides an equity assessment of the Cost Feasible Plan. EJ is defined by the USEPA as the fair treatment and meaningful involvement of all people regardless of race, color, national origin, or income, with respect to the development, implementation, and enforcement of environmental laws, regulations, and policies. The achievement of environmental justice, then, is measured in two ways:

- The degree to which different segments of the population are protected from environmental hazards and
- The level of access people have to the decisionmaking process.

Both measures of EJ are addressed in the 2045 LRTP. The first is addressed through a EJ measure applied in the project evaluation and prioritization process, assessing projects in terms of their proximity to transportation disadvantaged populations, also referred to as EJ population. This metric is described in in the previous section. The

second measure is addressed through the LRTP public involvement process, as described in **Chapter 3**. In both cases, the defining characteristic is the location of EJ population. The identification of this segment of the Marion County population was accomplished through the analysis US Census data on minority and low income population levels.

The two criteria used to identify EJ population are poverty and minority. The countywide average poverty rate in Marion County is 17.6% and the minority rate is 17.8%, in accordance with the Census data. Areas in the County with both a poverty and minority rate above the countywide averages, respectively, were considered EJ areas for the purpose of the LRTP analysis. A minimum population threshold was also applied to isolate areas with substantial population. The threshold for both minority and poverty is a minimum of 500. Areas meeting either the minority or poverty definition were also considered, particularly in the identification of workshop locations to provide adequate access to the planning process to those people. **TABLE 7.1** summarizes the cost feasible and unfunded needs projects in EJ versus non-EJ areas. Only the portions of projects in Environmental Justice areas are included in the cost/mileage summaries in the EJ Areas column. As indicated in the table, 16% of non-motorized and 26% of motorized projects in the Cost Feasible Plan are located in EJ areas, indicating a proportional distribution of investments, as measured by population distribution in EJ versus non-EJ areas.

TABLE 7.1: INVESTMENTS IN ENVIRONMENTAL JUSTICE AREAS

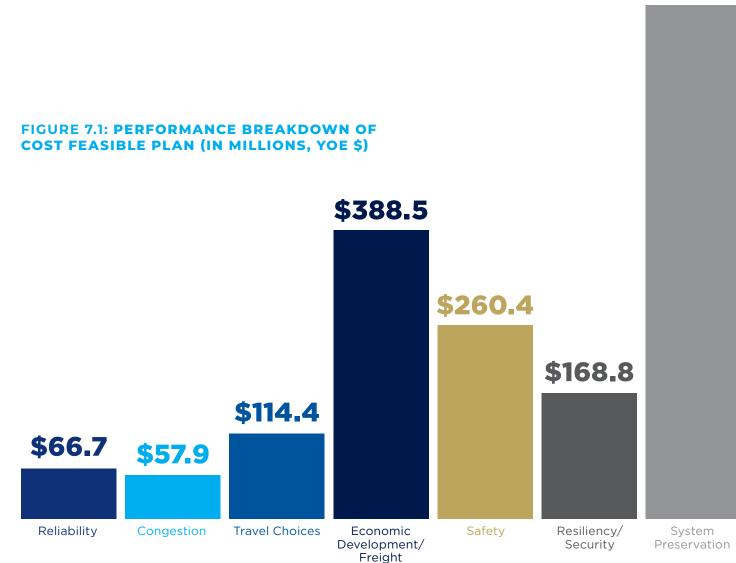
	EJ AREAS	NON-EJ AREAS	TOTAL
Population	62,300	270,900	333,200
Cost Feasible Roadway Projects	\$132,930,000	\$384,378,000	\$517,308,000
Per Capita	\$2,134	\$1,419	\$1,553
Unfunded Roadway Needs	\$61,326,000	\$862,915,000	\$924,241,000
Per Capita	\$984	\$3,185	\$2,774
ITS Improvements Mileage	49.1	169.7	218.9
Per thousand residents	0.79	0.63	0.66
Multimodal Improvements Total Mileage	84	431	515
Multimodal Improvements Total per thousand residents	1.34	1.59	1.55
Sidewalk Mileage	12	60	72
Bicycle Lane Mileage	22	159	181
Trail Mileage	49	213	262

Projects by Performance Category

Projects are also categorized in accordance with the data-based analysis described in **Chapter 5**. The performance categories assigned to projects include the primary, and in some cases primary and secondary performance groupings. While the distinction of performance category for any transportation infrastructure improvement is not necessarily exclusive of other categories, this assignment is intended to illustrate the main drivers of the multi variable project evaluation process by roadway segment. For example, safety is a primary consideration in any infrastructure improvement, but for some, based on crash history, safety is the primary driver of the improvement need.

The categories used for the Cost Feasible Plan summary illustrated in **FIGURE 7.1** include Reliability, Congestion, and Safety, which represent the first three federally required performance monitoring measures and targets described in **Appendix F.** The reliability allocation represented in **FIGURE 7.1** reflects both projects outlined in the Cost Feasible Plan by five-year timeband as well as the ITS boxed fund program allocation. Likewise, the Travel Choices category includes the Multimodal boxed fund program allocation. Other categories used in this summary include Economic Development/Freight, and Resiliency/Security. The latter category includes improvements identified on congested evacuation corridors, which are categorized as Resiliency due to their importance to facilitate an evacuation response to natural disasters, and as Security due to the role these facilities play ensuring the security of Marion County residents in the face of such a natural disaster.

\$692.7



Note: Cost allocations do not sum to the Cost Feasible Plan total, as some project costs are reflected in more than one category.

improvements represent all candidate projects in boxed fund programs.

Note: Project cost estimates are represented in present day cost. Multimodal and ITS

FIGURE 7.2: 2021-2025 PROJECTS

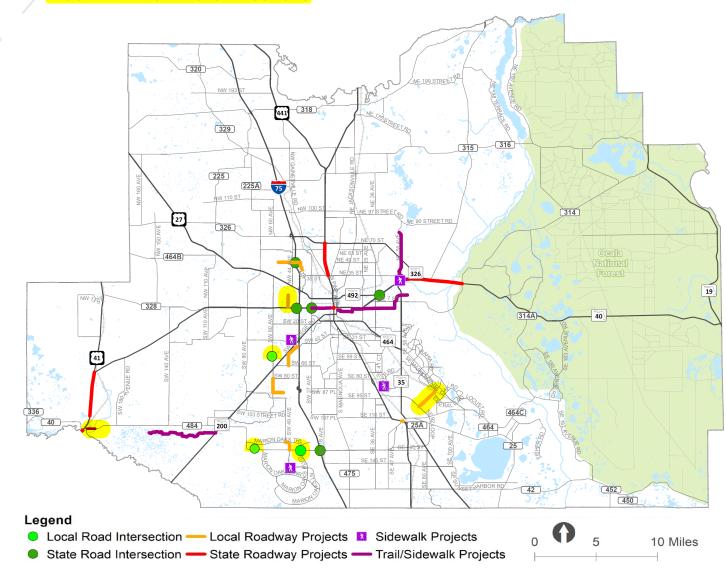


TABLE 7.2: 2021-2025 PROJECTS

PROJECT TYPE	FACILITY	FROM	ТО	IMPROVEMENT
	SR 45 (US 41)	SW 110TH St	N of SR 40	Add Lanes & Reconstruct
	SR 40	End of 4 Lanes	E of CR 314	Add Lanes & Reconstruct
	CR 484	SW 20TH Ave	CR 475A	Interchange Improvement
	SR 40	at SW 40th Ave and SW 27th Ave		Add Turn Lane(s)
_	I-75(SR 93)	End of NW 49th St	End of NW 35th St	New Interchange
State/Federal Funded Roadway Investmens	US 441	SR 40	SR 40A (SW Broadway)	Traffic Ops Improvement
	E SR 40	At SR 492		Traffic Signals
	SR 40	SW 27th Ave	MLK Jr. Ave	Safety Project
	US 41/Williams St	Brittan Alexander Bridge	River Rd	Safety Project
	SR 25	NW 35th St	SR 326	Safety Project
	CR 42	at SE 182ND		Add Turn Lane(s)
	NW 44th Avenue	SR 40	NW 11th Street	New Four Lanes
	Dunnellon Trail	River View	Rainbow River Bridge	Multimodal/Roadway
	Emerald Rd. Exten.	SE 92nd Loop	FL Northern Railroad	New 2 Lane
	CR 484	at Intersection of Marion	Oaks Boulevard	Intersection/Turn lanes
	CR 484	at SW 135th Street Road		Intersection/Turn lanes
	CR 484	SW 54th Street	SECO Driveway	Intersection/Turn lanes
	SE Abshier Blvd	SE Hames Rd	N of SE Agnew Rd	Traffic Signals
	Emerald Road Extension	SE 92nd Loop	Florida Northern Railroad	New 2 Lane
	NW 49th Street Ext	NW 44th Ave	NW 35th Ave	New 4 Lane
Local Funded	NW 49th Street	1.1 miles west of NW 44th Ave	NW 44th Ave	New 2 Lane
Roadway Investments	SW 49th/40th Ave	SW 66th St	SW 42nd St Flyover	New 4 Lane divided
	SW 49th Ave	Marion Oaks Trail	CR 484	New 4 Lane
	SW 90th St	SW 60th Ave	0.8 miles E of SW 60th Ave	New 2 Lane
	SW 60th Ave	SW 90th St	SW 80th St	Traffic Signals
	CR 484	at Marion Oaks Blvd		Add Turn Lanes, Modify Signals
	Silver Springs State F	Park		Pedestrian Bridges
	Pruitt Trail	SR 200	Pruitt Trailhead	Bike Path/Trail
	Indian Lake Trail	Silver Springs State Park	Indian Lake Park	Bike Path/Trail
Pedestrian/ Bicycle	Downtown Ocala Trail	SE Osceola Ave	Silver Springs State Park	Bike Path/Trail
Investments	SR 40	NW 27th Ave	SW 7th Ave	Sidewalks
	Marion Oaks- Sunrise/Horizon	Marion Oaks Golf Way	Marion Oaks Manor	Sidewalks
	Saddlewood Elemen	tary Sidewalks		Sidewalks
	Legacy Elementary S	Sidewalks		Sidewalks
Technological Investments	Marion County/ Ocal	a ITS Operational Support		ITS Communication System

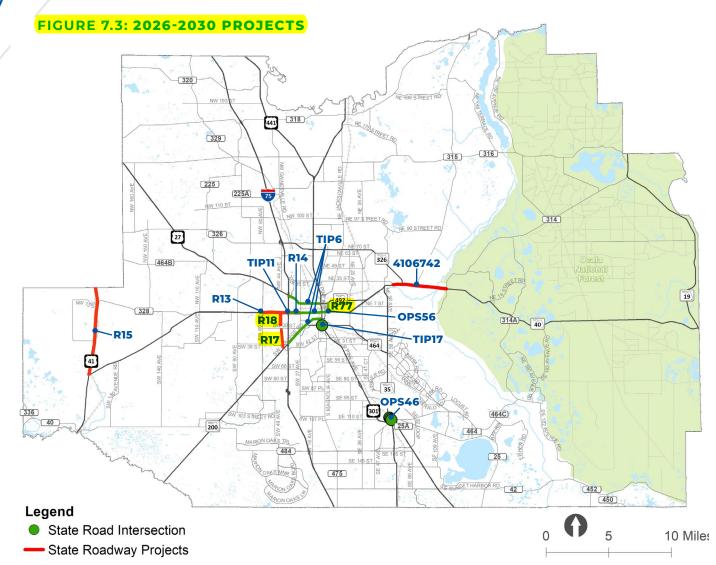


TABLE 7.3: 2026-2030 PROJECTS

FUNDING	ID	FACILITY	FROM	то	PROJECT DESCRIPTION
	TIP6	I-75 FRAME Off System			ITS infrastructure
	TIP17	US 441	at SR 464		Turn lane
	TIP11	SR 40	SW 40th Ave	SW 27th Ave	Left turn lane
	R15	US 41	SR 40	Levy County Line	Widen to 4 lanes
State/ Federal	OPS46	SR 35	at Foss Rd, Robinson Rd, Hames Rd		Intersection geometry
Funded	R13	SR 40	SW 60th Avenue	I-75	Widen to 6 lanes
	R14	SR 40	I-75	SW 27th Avenue	Widen to 6 lanes
	OPS56	SR 40 Downtown Operational Imp.	US 441	NE 8th Ave	Complete Street
	4106742	SR 40	from end of 4 lanes	to East of CR 314	Widen to 4 lanes
	R17	SW 44TH Avenue	SR 200	SW 20th Street	Widen to 4 lanes
	R18	SW 44TH Avenue	SW 20th Street	SR 40	Widen to 4 lanes
	R77	NE 8th Avenue	SR 40	SR 492	Roundabouts

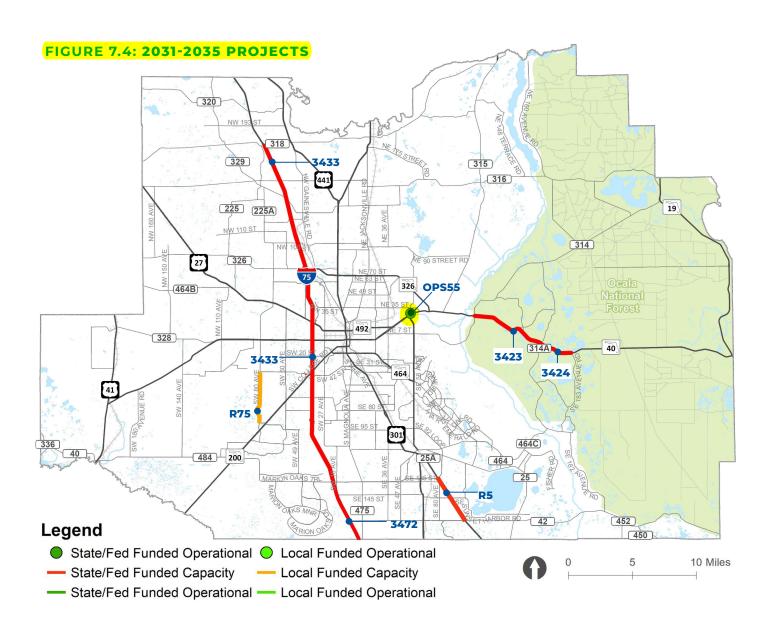


TABLE 7.4: 2031-2035 PROJECTS

FUNDING	ID	FACILITY	FROM	то	PROJECT DESCRIPTION
	R5	US 441	CR 42	SE 132nd Street Rd	Widen to 6 lanes
	R17	SW 44th Avenue	SR 200	SW 20th Street	New 4 lane
State/	OPS55	SR 40	SR 35		Intersection/ Roundabout
Federal Funded	3472	1-75	Sumter/Marion Co Line	CR 484	Widen to 8 lanes
	3433	1-75	CR 484	CR 318	Widen to 8 lanes
	3423	SR 40	E of CR 314	CR 314A	Widen to 4 lanes
	3424	SR 40	CR 314A	Levy Hammock Rd	Widen to 4 lanes
Locally Funded	R75	SW 70th/80th Ave	SW 90th St	SW 38th St	Widen to 4 lanes

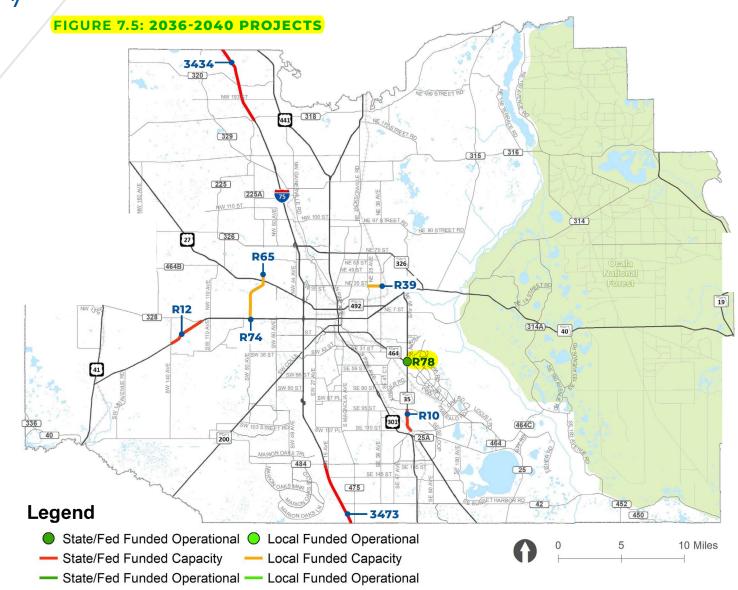


TABLE 7.5: 2036-2040 PROJECTS

FUNDING	ID	FACILITY	FROM	то	PROJECT DESCRIPTION
	R12	SR 40	SW 140th Avenue	CR 328	Widen to 4 lanes
	R10	SR 35	CR 25	SE 92nd Place Rd	Widen to 4 lanes
State/	R18	SW 44th Avenue	SW 13th St	SR 40	Widen to 4 lanes
Federal Funded	R19	NW 44th Avenue	SR 40	NW 10th Street	New 4 lane
	3434	1-75	CR 318	Marion/Alachua Co Line	Widen to 8 lanes
	3473	1-75	Sumter/Marion Co Line	CR 484	Managed Lanes
	R78	SR 35/Baseline Road	at SR/CR 464 Maricamp Rd Int	tersection	Intersection/Flyover
	R74	NW 70th/80th Ave	SR 40	US 27	Widen to 4 lanes
Locally Funded	R65	NW 70th Ave	US 27	NW 43rd St/NW 49th Street	Widen to 4 lanes
	R39	NE 35th Street	NE 25th Avenue	NE 36th Avenue	Widen to 4 lanes

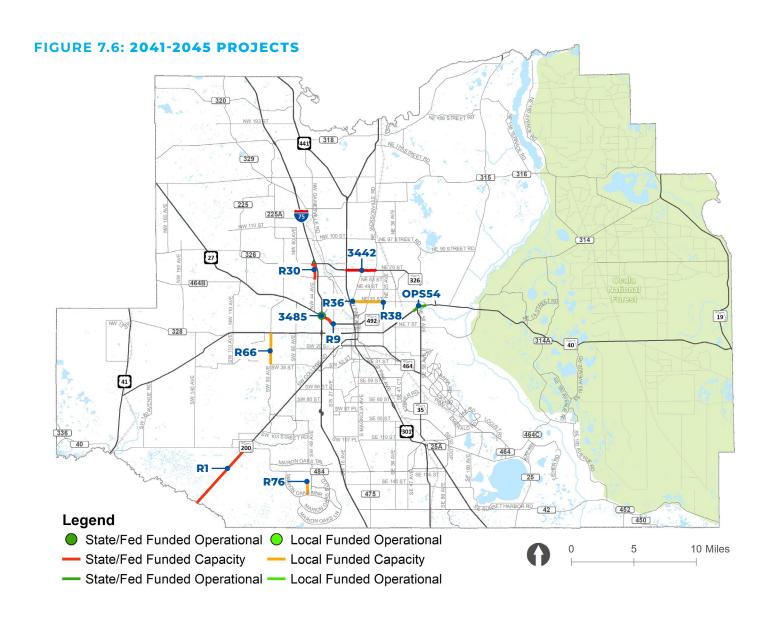


TABLE 7.6: 2041-2045 PROJECTS

FUNDING	ID	FACILITY	FROM	то	PROJECT DESCRIPTION
	R9	US 27	1-75	NW 27th Avenue	Widen to 6 lanes
	R1	SR 200	Citrus County Line	CR 484	Widen to 4 lanes
State/	R30	NW 44th Avenue	NW 60th Street	SR 326	Widen to 4 lanes
Federal Funded	OPS54	SR 40 - East Multimodal Imp.	NE 49th Terr	NE 60th Ct	Left turn lane
	3485	I-75	at US 27		Modify Interchange
	3442	SR 326	SR 25/US301/US 441	Old US 301/CR200A	Widen to 4 lanes
	R36	NE 35th St	W Anthony Rd	SR 200A	Widen to 4 lanes
Locally	R38	NE 35th St	SR 200A	NE 25th Ave	Widen to 4 lanes
Funded	R66	SW 70th/80th Ave	SW 38th St	SR 40	Widen to 4 lanes
	R76	SW 49th Ave	Marion Oaks Manor	SW 142nd Pl Rd	Widen to 4 lanes

Boxed Fund Projects

The Corridor Studies, ITS, and Multimodal boxed funds programs include more than 200 projects identified through the system needs assessment described in **Chapter 5**, the 2018 ITS Strategic Plan, and the TPO's bicycle, pedestrian, and regional trails plans reviewed in the Plan Synthesis, respectively. The boxed funds projects are listed in the following tables and illustrated on respective maps.

TABLE 7.7: BOXED FUNDS PROGRAMS

FUNDING	FACILITY	FROM	то
	NW 35th Ave.	NW 49th St	NW 63rd St
	CR 484	SR 200	Marion Oaks Tr
	CR 484	US 41	SW 140th Ave
Corridor	SR 40	SE 183rd Ave Rd	Lake Co line
Studies Boxed Fund	NE Jacksonville Rd	NE 49th St	SR 326
	CR 316	CR 315	NE 148th Terr Rd
	SE Sunset Harbor Rd	SE 100th Ave	CR 25
	Oak Rd	Emerald Rd	SE Maricamp Rd
	SR 40	SW 60th Avenue	SR 35
	SR 40	Hwy 328	SW 27th Ave.
	US 27	SW 27th Avenue	SR 35
	US 301/US 441	SE 165th St.	SR 464
	US 441	US 301	CR 475
	US 441	SR 200	CR 25A
	CR 484	Marion Oaks Course	US 441
	SW 20th Street	SW 60th Avenue	I-75
	SW 20th St.	NW 60th Ave.	SR 200
	US 27	NW 27th Avenue	US 441
	SR 40	NE 1st Ave.	SE 25th Ave.
	US 27	CR 225	I-75
	US 441	SE 132nd Street Rd	US 301
	US 41	SW 111th Place Lane	SR 40
ITS Boxed Funds Program	US 441	CR 475	SR 200
	SR 200	CR 484	SR 464
ITS Intersection Improvements	SR 40	SR 35	CR 314A
	US 301	SE 143rd Place	US 441
	US 301	NW 35th St.	SR 326
	CR 464	Midway Rd	Oak Rd
	SR 464	SR 200	Oak Rd
	US 301	Sumter County Line	CR 42
	SR 35	SE 92nd Place Rd	SR 464
	CR 464	SR 35	Midway Rd
	SR 464	SR 200	SR 35
	SR 200A	US 301	NE 49th St.
	NW/SW 27th Avenue	US 27	NW 35th Street
	E Magnolia Ave/E 1st Ave.	NE 20th St.	SR 200/SE 10th St
	SR 326	I-75	SR 200A
	Hwy 42	US 301	US 441
	US 41	Citrus County Line	SW 111th Place Ln

FUNDING	FACILITY	FROM	то
	SW 42nd St.	SR 200	SR 464
	NW/SW 27th Avenue	SW 42nd Street	SR 200
ITS Boxed Funds Program	NW/SW 27th Avenue	SR 200	SR 40
•	SR 35	SR 464	SR 40
ITS Intersection Improvements	NW 35th St.	NW 35th Ave. Rd.	NE 36th Ave.
·	SE 36th Ave	SR 464	SR 40
	SW 27th Ave/SW 19th AveRoad	SW 42nd St.	SR 464
	US 27	I-75	NW 27th Ave
	NW 27th Ave	US 27	SR 40
	60th Ave	US 27	SW 95th St
	US 301	SR 326	W Hwy 329
ITS Boxed	CR 42	US 441	Ocala Rd
Funds Program	NE 36th Ave	NE 35th St	SR 40
Emergency Vehicle	Maricamp Rd	Oak Rd	SE 108th Terrace Rd
Preemption Intersection	US 492	US 301	SR 40
Improvements	SW 20th St	I-75	SR 200
	SW 49th Ave	SW 95th St	CR 484
	25th Ave	NE 35th St	SR 464
	SE 132nd St	CR 484	US 441
	SW 95th St	SW 60th Avenue	SW 49th Ave

FIGURE 7.7: CORRIDOR STUDIES AND ITS BOXED FUNDS PROJECTS

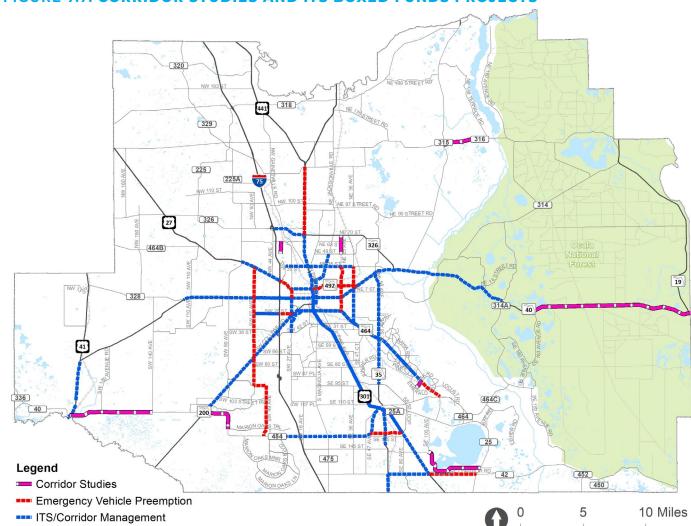


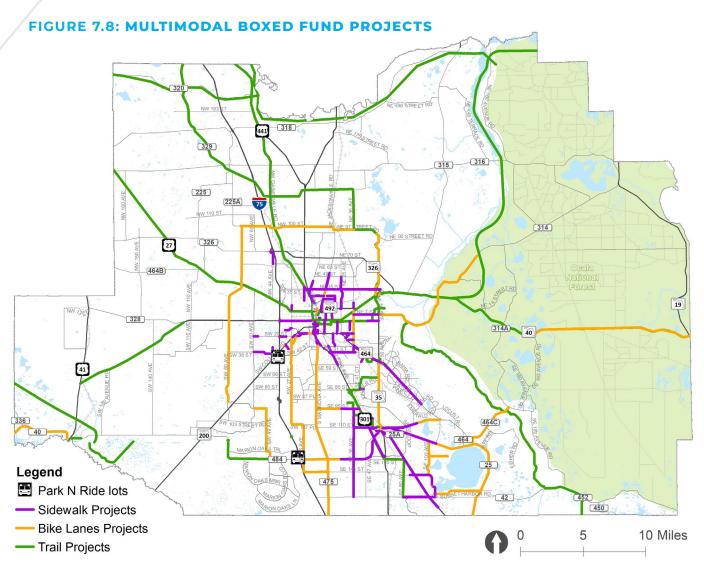
TABLE 7.8: MULTIMODAL BOXED FUND PROJECTS

BOXED FUND	FACILITY	FROM	то
Multimodal Boxed Fund	CR 484 at I-75		shared park-and-ride lots
Transit Station Projects	SR200 W of I-75		shared park-and-ride lots
	CR 42 (SE Hwy 42)	SE 80th Ave	SE 105th Ave
	CR 484	SE 25th Ave	US 441
	E Fort King St	NE 48th Ave	NE 58th Ave
	Marion Oaks-Sunrise/Horizon	Marion Oaks Golf Way	Marion Oaks Manor
	N Magnolia Ave	NW 28th St	NW 20th St
	NE 10th St	NE 8th Ave	NE 9th St
	NE 12th Ave	NE 14th St	Silver Springs Blvd
	NE 14th St	NE 24th Ave	NE 25th Ave
	NE 17th Ave	NE 14th St	NE 3rd St
	NE 19th Ave	NE 28th St	NE 14th St
	NE 24th St	NE Jacksonville Rd	NE 19th Ave
	NE 25th Ave	NE 14th St	NE 49th St
	NE 28th St	NE 12th Court	NE 19th Ave
	NE 28th St	US 301	E of NE Jacksonville Rd
	NE 35th St	US 441	NE 59th Terr
	NE 36th Ave	NE 14th St	NE 20th Pl
	NE 3rd St	NE Tuscawilla Ave	NE Sanchez Ave
	NE 7th St	NE 36th Ave	NE 58th Ave
	NE 8th Ave	NE 10th St	NE Jacksonville Rd
Multimodal Boxed Fund	NE Jacksonville Rd	NE 53rd St	NE 35th St
Sidewalk Projects	NW 16th Ave	NW Gainesville Rd	NW 31st St
Sidewalk Projects	NW 27th Ave	S of NW 17th St	NW Old Blitchton Rd
	NW 35th St	NW 16th Ave	US 441
	NW 44th Ave	W Hwy 326	NW 63rd St
	NW Gainesville Rd	NW 37th St	S of NW 35th St
	NW MLK Jr Ave	NW 31st St	NW 22nd St
	SE 102nd Pl	US 441	SE 52nd Ct
	SE 110th St	SE 36th Ave	SE 55th Ct
	SE 110th St Rd	SE Baseline Rd	SE 90th Ct
	SE 110th St/CR25	SE Baseline Rd	SE 109th Terrace Rd
	SE 113th St	Hames Rd	SE 56th Ave
	SE 11th Ave	Silver Springs Blvd	SE 17th St
	SE 132nd St Rd	SE 55th Ave Rd	US 301
	SE 147th Pl	SE 84th Terr	US 441
	SE 17th St	SE 30th St	SE 32nd Ave
	SE 17th St	SE 25th Ave	SE 36th Ave
	SE 18th Ave	SE 17th St	SE 28th Loop
	SE 19th Ave	SE 28th St	SE 31st St
	SE 1st Ave	SW 1st Ave	SW 6th St
	SE 22nd Ave	E Fort King St	SE 17th St

BOXED FUND	FACILITY	FROM	то
	SE 24th St	SE Maricamp Rd	SE 36th Ave
	SE 30th Ave	SE 32nd Ave	Existing sidewalk to the south
	SE 32nd Ave	SE Fort Kiing St	SE 13th St
	SE 36th Ave	SE 95th St	SE Hwy 42
	SE 38th St	SE 38th St / SE 36th St	SE 37th Ct
	SE 38th St	SE Lake Weir Ave	SE 31st St
	SE 3rd Ave	SE 6th St	SE 8th ST
	SE 3rd Ave	S Magnolia Ave	SE 17th St
	SE 44th Ave Rd	SE 48th Place Rd	SE Maricamp Rd
	SE 55th Ave Rd	US 27 (SE Ashbier Blvd)	SE 132nd St Rd
	SE 79th St	SE 41st Ct	Juniper Rd
	SE 95th St	Cross Florida Trail	US 441
	SE Lake Weir Ave	SE 31st St	SE 38th St
	SE Maricamp Rd	SE 36th Ave	Oak Rd
	SE Sunset Harbor Rd	US 441	CR 42 (SE Hwy 42)
	SR 200	SW 20th St	SW 17th Rd
	SR 40 - West Multimodal Improvement	CSX Rail Bridge	1-75
	SW 13th St	SW 33rd Ave	SW 12th Ave
Multimodal	SW 17th St	SW College Rd	SW 12th Ave
Boxed Fund	SW 19th Ave Rd	SW 17th St	W of SW 21st Ave
Sidewalk Projects	SW 1st Ave	US 27 (S Pine Ave)	SW 29th St Rd
	SW 1st Ave	SW Fort King St	US 441
	SW 20th St	SW 60th Ave	SW 57th Ave
	SW 20th St	I-75	SW 31st Ave
	SW 32nd Ave	SW College Rd	SW 31st Rd
	SW 32nd Ave	SW 34th Cir	SW 34th Ave
	SW 38th St	SW 60th Ave	SW 48th Ave
	SW 40th St	SW 48th Ave	SW 43rd Ct
	SW 43rd Ct	SW 32nd Pl	SW 44th St
	SW 5th St	SW 1st Ave	Pine Ave
	SW College Rd	SW 39th St	SW 17th St
	US 27 (Pine Ave)	W of SE 10th Ave	SE 10th Ave
	US 27 (S Pine Ave)	SE 38th St	SE 52nd St
	US 27 (S Pine Ave)	SE 3rd Ave	SE 30th St
	US 301	SE 62nd Ave	SE 115th Ln
	US 301	W Anthony Rd	NW 28th St
	US 441	SW 15th Pl	SW 17th St
	US 441	US 301	SE 173rd St
	W Anthony Rd	NW 34th Pl	US 301
	W Anthony Rd	NW 44th St	NW 35th St

BOXED FUND	FACILITY	FROM	то
	NE 97th Street Rd	NE 58th Ave	CR 200A
	CR 200A	NE 97th Street Rd	NE 100th St
	NE/NW 100th St/NE 97th St	NE 36th Ave	CR 225A
	CR 225A	NE 100th St	SR 40
	SW 80th Ave	SR 40	SW 90th St
	SW 95th Street Rd	SW 60th Ave	SW 49th Ave
	SW 49th Ave	SW 95th Street Rd	Marion Oaks Course
	Marion Oaks Course	SW 49th Ave	CR 484
	CR 484	SW 16th Ave	SR 25 (Hames Rd)
	SR 25 (Hames Rd)	US 441	SR 35 (Baseline Rd)
	SR 35 (Baseline Rd)	SR 25 (Hames Rd)	SE Maricamp Rd
	SR 35 (Baseline Rd)	SR 40	NE 97th Street Rd
	CR 25 (Ocala Rd)	SR 35 (Baseline Rd)	SE Sunset Harbor Rd
	SE Sunset Harbor Rd	CR 25 (Ocala Rd)	SE 100th Ave
	SE 100th Ave	SE Sunset Harbor Rd	CR 25 (Ocala Rd)
	SE 132nd Place	SE 100th Ave	Carney Island Park Entrance
Multimodal	Withlacoochee Bay Trail	Downtown Dunnellon	Levy County line
Boxed Fund	Villages Trail	Lake Weir	Lake County line
Bicycle Facility Projects	SR 40 to Silver Springs State Park Connection	Half Mile Creek Trailhead	Silver Springs State Park
	Indian Lake State Forest Connection	Half Mile Creek Trailhead	Indian Lake State Forest
	CR 200A	NE 35th St	CR 200
	SR 40	CR 328	US 41
	CR 42	CR 475	County line
	SE 110 Street Rd	CR 25	SE Maricamp Rd
	CR 464C	CR 25	CR 314A
	CR 475A (SW 27 Ave)	SR 200	CR 475
	CR 475 (S Magnolia Ave)	US 27	South County line
	CR 314	SR 35	CR 214A
	CR 314A	CR 314	CR 464C
	SE 36th Ave	SR 40	Maricamp Rd
	SE 95th St	CR 475	US 441
	NE Osceola Ave	Bonnie Heath Blvd	NE 14th St
	SW 19th Ave Rd	SW 27th Ave	SW 17th St
	SR 464	SR 200	US 441
	SR 40 (Black Bear Trail)	SE 183rd Rd	US 17 (Volusia Co)

BOXED FUND	FACILITY	FROM	то
	Indian Lake Trail	Silver Springs State Park	Indian Lake Trailhead
	Silver Springs Bikeway Phase II	Baseline Paved Trail - North Trailhead	CR 42
	Ocala to Silver Springs Trail	Osceola Trail / Ocala City Hall	Silver Springs State Park
	Silver Springs to Hawthorne Trail	Silver Springs State Park	Alachua County Line; Hawthorne
	Santos to Baseline, US441 crossing	Baseline Trailhead	Santos Trailhead
	CR484 Pennsylvania Ave Multi-Modal	Blue Run Park	Mary Street
	Watula Trail & NE 8th Road Trail	Tuscawilla Art Park	CR 200A/SE Jacksonville Road
	Nature Coast Trail	Levy County Line	CR 484
	Belleview to Greenway Trail	Lake Lillian Park	Cross Florida Greenway
	SE Maricamp Rd.	SE 31st St	Baseline/SE 58th Ave
	CR 484	Cross Florida Greenway	Designated bike lane on CR 484
	Ocala-Summerfield Rd./ SE 135th St./SE 80th Ave.	CR 484	Mulberry Grove Pool and Recreation Center
/ultimodal	Maricamp Rd.	Baseline/SE 58th Ave	Designated bike lane E of Oak Rd
Boxed Fund	Bonnie Heath Blvd.	NW 60th Avenue	NW Hwy 225A
rail Projects	US 441 to Mcintosh to Ocala Connector	Mcintosh	Ocala Connector
	Cannon-Dunnellon Segment	Pruitt Trailhead	Bridges Rd Trailhead
	Black Bear Trail	Silver Springs State Park	Wildcat Lake Boat Ramp
	Lake County Connection	along SE HWY 42 and SE HWY 452	
	Gainesville to Ocala Corridor	Alachua County Line to	NE 58th Ave
	Orange Creek Corridor	Alachua County Line	Ocklawaha River
	Silver River to Bronson Corridor	Levy County Line	NE 58th Ave
	Williston to Orange Creek Corridor	Levy County to	Alachua County Line
	CR 484 trail tunnel	N of paved trail tunnel on CFG	
	SW 49th Ave trail tunnel	at existing trail tunnel across CFG	
	I-75 landbridge	at CFG	
	Forest High School SRTS	SE 38th St/SE 47th Ave	Ocala Rotary Sportsplex
	Bikeway to Silver Springs gap	N end of Silver Springs Bikeway II	Silver Springs State Park
	Multi use path	Osceola Ave	Silver Springs Trail



This page is intentional blank.

CHAPTER

Project Funding Summary

The projects included in the cost feasible plan are summarized by phase, funding source, and timeband in the following tables. Locally funded projects are included in TABLE 7.11 for illustrative purposes.

		FFEDRALLY FUNDI					2021-2025		2026-2030		31-2035	2036-2040		2041-20		
D	Perf. Focus	Facility	From	То	Project Descriptsion	Funding Program	PD&E PE ROW	CST	PD&E PE ROW CST	PD&E PE	ROW CST	PD&E PE ROW	CST PD&	E PE RO	OW CST	To C
86481		SR 45 (US 41)	SW 110TH St	N of SR 40	Add Lanes & Reconstruct	State/Federal	\$500.0 \$	43,306.8								\$43
36511		CR 484	SW 20TH Ave	CR 475A	Interchange Improvement	State/Federal	\$1,930.0	. ,								\$
						State/Federal		\$9,494.5								\$!
						Local		\$22.5								
36611		US 441	SR 40	SR 40A (SW	Traffic Ops Improvement	State/Federal	\$63.0									
				Broadway)		State/Federal	\$1,929.0									\$
						State/Federal		\$2,202.5								\$
						Local		\$613.9								
57011		SE Abshier Blvd	SE Hames Rd	N of SE Agnew Rd		State/Federal		\$1,208.5								
58001		E SR 40	at SR 492		Traffic Signals	State/Federal	\$210.0	\$786.3								_
48441		CR 42	at SE 182nd		Add Left Turn Lane(s)	State/Federal		\$407.2		,						
13661		SR 40	SW 27th Ave	MLK Jr. Ave	Safety Project	State/Federal		\$543.2								
56871		US 41 N/S Williams St	Brittain Alexander		Safety Project	State/Federal	\$160.0	\$429.2								
58021		SR 25	NW 35th St	SR 326	Safety Project	State/Federal		\$2,164.3								\$
61791		Silver Springs State Park			Pedestrian Bridges	State/Federal		\$2,658.8								\$
54842		Pruitt Trail	SR 200	Pruitt Trailhead	Bike Path/Trail	State/Federal		\$2,158.0								\$
367551		Indian Lake Trail	Silver Springs S.P.	Indian Lake Park	Bike Path/Trail	State/Federal	\$155.0									
867561		Downtown Ocala Trail	SE Osceola Ave	Silver Springs S.P.	Bike Path/Trail	State/Federal	\$253.0									
75962		SR 40	NW 27th Ave	SW 7th Ave	Sidewalks	State/Federal	\$446.0	\$921.9								!
408801		Marion Oaks-Sun/Horiz	Marion Oaks Golf	Marion Oaks Man.	Sidewalks	State/Federal	\$36.2			,						
64742		Saddlewood Elementary S	Sidewalks		Sidewalks	State/Federal	43012	\$317.1								Т
64743		Legacy Elementary Sidew			Sidewalks	State/Federal		\$1,441.7								
63611		Marion County/ Ocala ITS		t	ITS Communication System		\$1,000.0	.,								5
94431	Safety	NE 8th Avenue	SR 40	SR 492	Roundabouts	Other Roads Local			\$4,452.8 \$225.4							\$
09181	Trav Choice/Safet	y Dunnellon Trail	River View	Rainbow River Br.	Multimodal/Roadway	*State/Federal	\$375.0 \$2	2,162.2								
03401	Economic Dvlpt	Emerald Road Extension	SE 92nd Loop Rd	FL Northern Rail	New Two Lanes	State/Federal	\$325.0	\$4,371								
			·			Local	\$325.0	\$4,629								
55473	Travel Choices, Economic Dvlpt	NW 44th Avenue	SR 40	NW 10th Street NW 11th Street	New 4 lane	Other Roads *State/Federal		\$8,000.0				\$599.8 \$1,799.4	11,995.8			\$
	Economic Dvipt			NW 11th Street		Local		\$1,000.0								
92771	Safety	CR 484	at Intersection of	Marion Oaks Blvd.	Intersection	State/Federal		\$445.8								
		OD 404				Local		\$30.0								H
931/1	Safety	CR 484	at SW 135th Stree	et Road	Intersection	State/Federal Local	\$88.7	\$369.6								
102611	Safety	SW 60th Avenue	SW 54th Street	SECO Energy Dr.	Intersection	State/Federal		\$199.2								
+92011	Salety	3W 00th Avenue	3W 34H 3H eet	SECO Lilergy Dr.	Titersection	Local	\$47.8	¥199.2								
P6	Doliability Congo	i. I-75 FRAME Off System			ITS infrastructure	Other Roads	₽±7.0		¢107.0 ¢170.0 ¢1144.0							
	Reliability, Coriges	5. 173110 WE ON System			113 milastractare	other reduce			\$107.0 \$178.8 \$1,144.9							
217	Reliability	US 441	at SR 464		Turn lane	Other Roads	\$395.0		\$160 \$3,117 \$10.6 \$31.9 \$42.6 \$212.9							
ווי	Freight Mobility	SR 40	SW 40th Ave	SW 27th Ave	Left turn lane	Other Roads	\$3,429.5		\$275.0							
_	.		CD / O			0.1 5 1	45,1255		\$5,500							\$8
5	Multimodal Safety, Resil/Sec.	US 41	SR 40	Levy County Line	Widen to 4 lanes	Other Roads			\$2,514.0 \$7,541.9 \$37,709.6 \$40,206.1							\$
PS46	Resiliency/	SR 35	at Foss Rd, Robins	on Rd, Hames Rd	Intersection geometry	Other Roads			\$561.7 \$561.7 \$842.6 \$5,617.3							!
7	Security Freight Mobility	SR 40	SW 60th Avenue	I ₋ 75	Widen to 6 lanes	Other Roads			\$661.8 \$1,985.5 \$9,927.3 \$13,236.3							\$
3 4	Freight Mobility	SR 40 SR 40	I-75	SW 27th Avenue	Widen to 6 lanes Widen to 6 lanes	Other Roads Other Roads			\$314.1 \$942.2 \$4,711.0 \$6,281.4							\$
9S56	Reliability,	SR 40 Downtown	US 441	NE 8th Ave	Complete Street	Other Roads Other Roads			4.711.υ φυ,201.4 μч,711.υ φυ,201.4							7
-330	Resiliency/Sec.	Operational Imp.	03 441	NE OUT AVE	Complete Street	Other Roads			\$164.8 \$494.3 \$659.1 \$3,295.6							
	Resiliency/ Secur/Econ. Dev,	US 441	CR 42	SE 132nd Street Rd	Widen to 6 lanes	Other Roads			\$2,587.2	\$9,113	.8 \$45,569.2 \$60,758.9					\$1
PS55	Reliability, Economic Dvlpt	SR 40	SR 35		Intersection/Roundabout	Other Roads				\$ 219.9 \$1,550	\$329.8 \$1,010.7 \$1,850 \$5,950					
7	Travel Choices,	SW 44th Avenue	SR 200	SW 20th Street	New 4 laneWiden to 4 lanes	S Other Doads			\$4,000.0 \$4,000.0	ψ1,550						
17	Economic Dvlpt	JVV TTUI AVEITUE	JR 200	300 2001301661	Transvidento Fianc.	Local			\$918.6 \$2,755.8 \$11,023.2 \$4,000.0 \$4,000.0		\$21,573.1					9
0		C\\/	SW 13th Street						42.550.0							
8	Freight Mobility, Accessibility	SW 44th Avenue	SW 20th Street	SR 40	Widen to 4 lanes	Other Roads Local			\$308.4 \$925.3 \$2,550.0 \$2,550.0				59,579.7			:
		SR 40		CR 328	Widen to 4 lanes	_000.			Ψ2,550.0	\$1,242.8 \$3,728						\$

										1ST	10 YEAR	S OF CO	ST FE	ASIBLE	PLAN		2	ND 10	YEARS	OF CO	ST FEA	SIBLE	PLAN		
							2021-2	025		202	26-2030			2031	-2035			2036-	2040			2041-2	045		
Perf. Focus	Facility	From	То	Project Descriptsion	Funding Program	PD&E	PE I	ROW CS1	PD&I	E PE	ROW	CST	PD&E	PE	ROW	CST	PD&E	PE	ROW	CST	PD&E	PE	ROW CS	T (Total Cost
Resiliency/ Security	SR 35	CR 25	SE 92nd Place Rd	Widen to 4 lanes	Other Roads												\$979.1	\$2,937.3	\$14,686.5	\$19,582.1				\$38	38,185.0
Economic Dvlpt, Resiliency/Secur.	SR 40 - East Multimodal Imp.	NE 49th Terr	NE 60th Ct	Left turn lane	Other Roads																\$12.8	\$38.5	\$51.4 \$2	257.0	\$359.7
Economic Dvlpt	NW 44th Avenue	NW 60th Street	SR 326	Widen to 4 lanes	Other Roads																\$765.6	\$2,296.9	\$9,187.6 \$15.	312.6 \$27	27,562.8
Freight Mobility	US 27	I-75	NW 27th Avenue	Widen to 6 lanes	Other Roads																\$1,249.5	\$3,748.6 \$1	18,742.9 \$24,9	90.6 \$4	48,731.6
Safety	SR 200	Citrus County Line	CR 484	Widen to 4 lanes	Other Roads												\$3,276.1	\$9,828.3	\$45,865.3						
Safety, Congestion	SR 35/58th Ave (Baseline)	at SR/CR 464 Mario	amp Road	Intersection/Flyover	Other Roads												\$1,000	\$2,500	\$1,200 \$	30,300				\$3	35,000
Reliability, Congestion	ITS BOXED FUND - State Roadways				Other Roads											\$21,000							\$28	,000 \$4	\$49,000
Travel Choices, Safety	Multimodal BOXED FUND - State Roadways				Other Roads											\$32,000							\$56	,000 \$8	888,000
All	Corridor Studies BOXED FUND - State Roadways				Other Roads											\$3,000								\$0	\$3,000
ther Roads, Non-SI	S State/Federal COST						\$ 7	18,397 \$95,64	4.5						\$376,938	\$366,430						\$	380,180 \$391	,194 \$85	53,269
ther Roads, Non-SI	S State/Federal REVENUE						\$7	18,397 \$95,64	4.5							\$364,500									
ocal COST							!	\$ 1,636 \$6,81	7.7						\$0	\$6,775.4									6 36 \$13, <mark>593</mark>
ocal REVENUE							!	\$ 1,636 \$6,81	7.7						\$0	\$6,775.4								\$0 \$1,6	6 36 \$13, 593
	Resiliency/ Security Economic Dvlpt, Resiliency/Secur. Economic Dvlpt Freight Mobility Safety Safety, Congestion Reliability, Congestion Travel Choices, Safety All	Resiliency/ Security Economic Dvlpt, Resiliency/Secur. Multimodal Imp. Economic Dvlpt NW 44th Avenue Freight Mobility US 27 Safety SR 200 Safety, Congestion SR 35/58th Ave (Baseline) Reliability, ITS BOXED FUND - State Roadways Travel Choices, Multimodal BOXED FUND - State Roadways All Corridor Studies BOXED FUND - State Roadways ther Roads, Non-SIS State/Federal COST ther Roads, Non-SIS State/Federal REVENUE ocal COST	Resiliency/ Security Economic Dvlpt, Resiliency/Secur. Multimodal Imp. Economic Dvlpt NW 44th Avenue NW 60th Street Freight Mobility US 27 I-75 Safety SR 200 Citrus County Line Safety, Congestion SR 35/58th Ave (Baseline) at SR/CR 464 Maric Reliability, ITS BOXED FUND - State Roadways Travel Choices, Multimodal BOXED FUND - State Roadways All Corridor Studies BOXED FUND - State Roadways ther Roads, Non-SIS State/Federal COST ther Roads, Non-SIS State/Federal REVENUE ocal COST	Resiliency/ Security SR 35 CR 25 SE 92nd Place Rd Economic Dvlpt, Resiliency/Secur. Multimodal Imp. Economic Dvlpt NW 44th Avenue NW 60th Street SR 326 Freight Mobility US 27 I-75 NW 27th Avenue Safety SR 200 Citrus County Line CR 484 Safety, Congestion SR 35/58th Ave (Baseline) at SR/CR 464 Maricamp Road Reliability, Congestion SR 35/58th Ave (Baseline) Travel Choices, Multimodal BOXED FUND - State Roadways All Corridor Studies BOXED FUND - State Roadways ther Roads, Non-SIS State/Federal COST ther Roads, Non-SIS State/Federal REVENUE	Resiliency/ Security Economic Dvlpt, Resiliency/Secur. Economic Dvlpt NW 4-East Multimodal Imp. Economic Dvlpt NW 4-East NW 60th Street SR 326 Widen to 4 lanes Freight Mobility US 27 I-75 NW 27th Avenue Widen to 6 lanes Safety SR 200 Citrus County Line CR 4-84 Widen to 4 lanes Safety, Congestion SR 35/58th Ave (Baseline) at SR/CR 4-64 Maricamp Road Intersection/Flyover Reliability, ITS BOXED FUND - State Roadways Travel Choices, Safety Multimodal BOXED FUND - State Roadways All Corridor Studies BOXED FUND - State Roadways ther Roads, Non-SIS State/Federal COST ther Roads, Non-SIS State/Federal REVENUE Cocal COST	Resiliency/Security SR 35 CR 25 SE 92nd Place Rd Widen to 4 lanes Other Roads Cher Roads SR 40 - East Multimodal Imp. Economic Dvlpt, Resiliency/Secur. Economic Dvlpt NW 44th Avenue NW 60th Street SR 326 Widen to 4 lanes Other Roads Freight Mobility US 27 I-75 NW 27th Avenue Widen to 6 lanes Other Roads Safety SR 200 Citrus County Line CR 484 Widen to 4 lanes Other Roads Safety, Congestion SR 35/58th Ave (Baseline) at SR/CR 464 Maricamp Road Intersection/Flyover Other Roads Reliability, Congestion State Roadways Travel Choices, Safety FUND - State Roadways All Corridor Studies BOXED FUND - State Roadways ther Roads, Non-SIS State/Federal COST ther Roads, Non-SIS State/Federal REVENUE Docal COST	Resiliency/ Security SR 35 CR 25 SE 92nd Place Rd Widen to 4 lanes Other Roads Economic Dvlpt, Resiliency/Secur. Multimodal Imp. Economic Dvlpt NW 44th Avenue NW 60th Street SR 326 Widen to 4 lanes Other Roads Freight Mobility US 27 I-75 NW 27th Avenue Widen to 6 lanes Other Roads Safety SR 200 Citrus County Line CR 484 Widen to 4 lanes Other Roads Safety, Congestion SR 35/58th Ave (Baseline) at SR/CR 464 Maricamp Road Intersection/Flyover Other Roads Reliability, ITS BOXED FUND - State Roadways Travel Choices, Multimodal BOXED FUND - State Roadways All Corridor Studies BOXED FUND - State Roadways ther Roads, Non-SIS State/Federal COST ther Roads, Non-SIS State/Federal REVENUE Decal COST	Perf. Focus Facility From To Project Descriptsion Funding Program PD&E PE Focus Facility From To Project Descriptsion Program PD&E PE Focus Federal Revenue From To Project Descriptsion Program Program Program PD&E PE Focus Federal Revenue PD&E PE Focus From Focus Program Program Program Program PD&E PE Focus Federal Revenue PD&E PE Focus Focus Program Program	Resiliency/ SR 35 CR 25 SE 92nd Place Rd Widen to 4 lanes Other Roads Economic Dvlpt, Resiliency/Secur. Multimodal Imp. Economic Dvlpt NW 44th Avenue NW 60th Street SR 326 Widen to 4 lanes Other Roads Freight Mobility US 27 I-75 NW 27th Avenue Widen to 6 lanes Other Roads Safety SR 200 Citrus County Line CR 484 Widen to 4 lanes Other Roads Safety, Congestion SR 35/58th Ave (Baseline) at SR/CR 464 Maricamp Road Intersection/Flyover Other Roads Reliability, ITS BOXED FUND - State Roadways Travel Choices, Safety FUND - State Roadways All Corridor Studies BOXED FUND - State Roadways ther Roads, Non-SIS State/Federal COST ther Roads, Non-SIS State/Federal REVENUE 98,397 195,64 198,397 195,66 198,397 195,66 198,397 195,66 198,397 195,66 198,397 195,66 198,397 195,66 198,397 195,66 198,397 195,66 198,397 195,66 198,397 195,66 198,397 195,66 198,397 195,66 198,397 195,66 198,397 195,66	Perf. Focus Facility From To Project Descriptsion Funding Program Pt R0W CST PD& Resiliency/ Security SR 35 CR 25 SE 92nd Place Rd Widen to 4 lanes Other Roads Security CR 25 SE 92nd Place Rd Widen to 4 lanes Other Roads Security CR 25 SE 92nd Place Rd Widen to 4 lanes Other Roads SECURITY CR 25 SE 92nd Place Rd Widen to 4 lanes Other Roads SECURITY CR 25 SE 92nd Place Rd Widen to 4 lanes Other Roads SECURITY CR 25 SE 92nd Place Rd Widen to 4 lanes Other Roads SECURITY CR 25 SE 92nd Place Rd Widen to 4 lanes Other Roads SECURITY CR 25 SE 92nd Place Rd Widen to 4 lanes Other Roads SECURITY CR 26 Other Roads SECURITY SECU	Perf. Focus Facility From To Project Descriptsion Funding Program Plate Row (ST Plate Resiliency/ Security) Resiliency/ SR 35 CR 25 SE 92nd Place Rd Widen to 4 lanes Other Roads Economic Dvlpt, Resiliency/Secur. NE 49th Terr NE 60th Ct Left turn lane Other Roads Economic Dvlpt NW 44th Avenue NW 60th Street SR 326 Widen to 4 lanes Other Roads Freight Mobility US 27 I-75 NW 27th Avenue Widen to 6 lanes Other Roads Safety SR 200 Citrus County Line CR 484 Widen to 4 lanes Other Roads Safety, Congestion SR 35/58th Ave (Baseline) at SR/CR 464 Maricamp Road Intersection/Flyover Other Roads Travel Choices, Multimodal BOXED Safety FUND - State Roadways All Corridor Studies BOXED FUND - State Roadways The Roads, Non-SIS State/Federal COST SR 39 95,644.5 Security SR 39 95,644.5 Security SR 30 Security Fund - State Roadways The Roads, Non-SIS State/Federal REVENUE	Perf. Focus Facility From To Project Descriptsion Funding Program Post Pt ROW CST POST POST POST PROGRAM Progr	Perf. Focus Facility From To Project Descriptsion Funding Program PD8E PE RDW CST PD8E PS RDW CST PS RDW CST PS RDW CST PD8E PS RDW CST PS	Perf. Focus Facility From To Project Descriptsion Funding Program Post Resiliency/ Security Resiliency/ Security Resiliency/ Security SR 35	Perf. Focus Facility From To Project Descriptsion Funding Program PD8E PE RDW CST PD8E PSE PSE	Perf. Focus Facility From To Project Descriptsion Funding Program Progra	Perf. Focus Facility From To Project Descriptsion Funding Program PD&E PE ROW CST PD&E PE PD&E PD&E	Perf. Focus Facility From To Project Descriptsion Funding Program P08E FE R0W CST P08E F08E F08E	Perf. Focus Facility From To Project Descriptsion Projec	Perf. Focus Facility From To	Perf. Focus Facility From To Project Descriptsion Funding Program P08E FE R0W C1 P08E FE	Perf. Focus Facility From To Project Descriptsion Punding Program Plate Facility Facility Facility From To Project Descriptsion Punding Program Plate Facility Facil	Perf. Focus Facility From To Project Description Funding Program Plate Regiler Program Plate Regiler R	Perf. Focus Facility From To Project Descriptsion Funding program Pinding program Pind	Perf. Focus Facility From To Project Descriptsion Funding program Plat Fix R0W C1 Plat Fix R0W C1

Totals may not sum due to rounding.

	_	\$R 40						-2025			10 YEAI 26-2030		OST FE		E PLAI -2035	N	2	YEAR: 6-2040		OST FEA	E PLAN -2045		I
ID	Facility				Funding Program	PD&E	PE		CST	PD&E	ROW	CST	PD&E	PE		CST	PD&E	ROW		PD&E		CST	Total Cost
4106742	SR 40	from end of 4 lanes	to East of CR 314	Widen to 4 lanes	SIS			\$5,587.3				\$185,303.0											\$190,890.
4352091	I-75	at End of NW 49th St	End of NW 35th St	New Interchange	SIS				\$40,597.5														\$40,597.
3472	I-75	Sumter/Marion Co Line	CR 484	Widen to 8 lanes	SIS									\$22,100.0	\$81,700.0	\$237,314.0)						\$341,114.
3433	I-75	CR 484	CR 318	Widen to 8 lanes	SIS									\$11,325.0		\$111,355.0)						\$122,680.
3435	I-75	CR 484	CR 318	Add 4 Special Use Lanes	SIS								\$3,000.0	\$26,400.0									\$29,400.
3423	SR 40	E of CR 314	CR 314A	Widen to 4 lanes	SIS									\$12,118.0	\$26,254.0	\$119,082.0)						\$157,454.
3424	SR 40	CR 314A	Levy Hammock Rd	Widen to 4 lanes	SIS									\$1,398.0	\$2,738.0	\$13,741.0)						\$17,877.
3434	I-75	CR 318		Widen to 8 lanes	SIS									\$6,000.0				\$24,000.0	0 \$77,013.	0			\$107,013.
3474	I-75	CR 318	Marion/Alachua Co Line	Add 4 Special Use Lanes	SIS								\$2,500.0	\$8,000.0									\$10,500.
3473	I-75	Sumter/Marion Co Line	CR 484	Managed Lanes	SIS								\$9,690.0	\$32,300.0				\$25,000.0	0 \$223,875.	0			\$290,865.0
3485	I-75	at US 27		Modify Interchange	SIS									\$1,950.0							!	\$27,391.0	\$29,341.0
3442	SR 326	SR 25/US301/US 441	Old US 301/CR200A	Widen to 4 lanes	SIS									\$1,460.0							\$5,850.0	\$23,619.0	\$30,929.0
TOTAL SI	IS COST								\$46,185							\$915,728	3				\$	406,748	\$1,368,66
TOTAL SI	S REVENUE								\$46,185							\$915.728					\$	406.748	\$1,368,66

Note: Cost feasible SIS proejcts reflect 2018 SIS Cost Feasible Plan. Totals may not sum due to rounding.

					_ 43				15	ST 10 YI	EARS OF	COS	T FEAS	SIBLE	PLAN		:	2ND 10	YEARS	OF CC	DST FE	ASIBLE	PLAN		1
TAE	BLE 7.11: LOCA	LLY FUNDED PRO	JECTS - (COSTS	5 IN 000'S YO	E \$) Illustrative		2021-2025	5	2	2026-20	030			2031-	-2035			2036	-2040			2041-2	2045		1
ID	Perf. Focus	Facility	From	То	Project Descriptsion	Funding Program	PD&E PE ROW	CST	PD&E	PE R	OW CS	T I	PD&E	PE	ROW	CST	PD&E	PE	ROW	CST	PD&E	PE	ROW	CST	To Co
R40	Economic Dvlpt	Emerald Rd Extension	SE 92nd Loop	Florida Northern	New 2 lane	TIF East	\$650.0	\$6,080.0		·	·														\$6,7
				Railroad		Fuel Taxes		\$2,940.0																	\$2,9
R16*	Economic Dvlpt	NW 49th/35th St	NW 44th Ave	North End of	New 4 lane divided	TIF East		\$3,609.9																	\$3,6
				Limerock Pit	w/ interchange	TIF West		\$2,209.9																	\$2,2
						Fuel Taxes		\$2,600.0																	\$2,60
						Sales Tax	\$5,700.0)																	\$5,70
R28	Travel Choices	NW 49th/35th St	1.1 mi W of NW 44th Ave	NW 44th Ave	New 2 lane	TIF West		\$2,000.0																	\$2,00
R56	Economic Dvlpt	SW 49th/40th Ave	SW 66th St	SW 42nd St	New 4 lane divided	TIF West		\$669.1																	\$6
				Flyover		Sales Tax		\$4,626.9																	\$4,67
						Maint. Fund		\$1,500.0																	\$1,50
R61	Economic Dvlpt	SW 49th Ave	CR 484	900 Feet N of Marion Oaks Tr	New 4 lane divided	Sales Tax		\$4,700.0																	\$4,70
C10	Not Evaluated	SW 90th St	SW 60th Ave	0.8 miles E of SW 60th Ave	New 2 lane	TIF West	\$300.0 \$70.C	\$2,300.0																	\$2,67
INT2	Not Evaluated	SW 60th Ave	SW 90th St	SW 80th St	Signalization projects	TIF West		\$355.0																	\$3
OPS53	Preservation,	Marion Oaks Blvd	Marion Oaks Blvd	CR 484	Intersection geometry	TIF West	\$40.0	\$425.0																	\$46

*partially funded in SIS plan - see 4352091 in Table 10. Totals may not sum due to rounding

							TIP/STIP Years/		COST FEASIBLE PLAN	2ND 10 YEARS OF CO	i .	
							2021-2025	2026-2030	2031-2035	2036-2040	2041-2045	
ID	Perf. Focus	Facility	From	То	Project Descriptsion	Funding Program	PD&E PE ROW C	CST PD&E PE ROW C	T PD&E PE ROW CST	T PD&E PE ROW CST	PD&E PE ROW CST	Total Cost
R75	Economic Dvlpt	SW 70th/80th Ave	SW 90th St	SW 38th St	Widen to 4 lanes	Fuel Taxes		\$1,449.8 \$4,349.5 \$15,948.0	\$34,04	18.78		\$55,796.1
R74	Economic Dvlpt	NW 70th/80th Ave	SR 40	US 27	Widen to 4 lanes	Fuel Taxes		\$1,198.8		\$29,295.2		\$58,305.5
						TIF West		\$3,596.3	\$16,891.5	\$7,323.8		- 520,303.3
R65	Economic Dvlpt	NW 70th Ave	US 27	NW 43rd St/NW 49th Street	Widen to 4 lanes	TIF West		\$151.4 \$454.2 \$2,270.8		\$4,702.2		\$7,578.5
R39	Safety, Economic Dvlpt	NE 35th Street	NE 25th Avenue	NE 36th Avenue	Widen to 4 lanes	TIF East		\$355.7 \$1,067.0	\$6,264.7	\$11,047.5		\$18,735.0
R36	Safety, Economic	NE 35th Street	W Anthony Rd	CR 200A	Widen to 4 lanes	TIF East	\$2,280.0				\$10,763.	3.9 \$15,734.8
	Dvlpt					Fuel Taxes					\$2,691.0	1.0
R38	Safety, Economic	NE 35th Street	CR 200A	NE 25th Avenue	Widen to 4 lanes	TIF East	\$1,530.0	\$2,316.8			\$1,346.	6.9 \$17,316.1
	Dvlpt					Fuel Taxes					\$12,122.	2.3
R66	Economic Dvlpt	SW 70th/80th Ave	SW 38th St	SR 40	Widen to 4 lanes	TIF West				\$1,372.9 \$4,118.8	\$16,475.2 \$2,745.9	5.9 \$49,425.7
						Fuel Taxes					\$24,712.	2.8
R76	Economic Dvlpt	SW 49th Ave	Marion Oaks	SW 142nd Pl Rd	Widen to 4 lanes	TIF West				\$604.1 \$1,812.3	\$4,832.	C21 7/7 Z
			Manor			Fuel Taxes					\$7,249.1 \$7,249.	9.1
	Reliability, Congestion	ITS BOXED FUND - Local Roadways				Fuel Taxes		N/A	\$4	,000	\$7,000	\$11,000
	Travel Choices, Safety	Multimodal BOXED FUND - Local Roadways				Fuel Taxes		N/A	\$6	000,	\$6,000	\$12,000
TOTAL	IF East COST						\$	14,150	\$10	,004	\$23,15	158 \$47,312
TOTAL	IF East REVENUE						\$	14,150	\$15,	,400	\$22,000	00 \$51,550
TOTAL	IF West COST							\$8,369	\$23	,364	\$43,98	988 \$75,721
TOTAL	IF West REVENUE						\$	\$8,369	\$30	,700		00 \$83,069
TOTAL	uel Taxes COST						\$	\$5,540	\$66	,995		\$168,854
TOTAL	uel Taxes REVENU	E					\$	\$5,540	\$69	,400	\$97,10	9172,040
Totals m	ay not sum due to roun	ding										

Cost Feasible Plan Balance Table

The cost / revenue balance of the cost feasible plan, as required by U.S. Code of Federal Regulation (23 CFR 450.324), is demonstrated in **TABLE 7.12**. The Balance columns in the table include cost subtracted from revenue for each timeband and for the plan period as a whole. In cases where the balance is negative, it is by no more than 10 percent, per FDOT guidance in the Revenue Forecasting Guidebook (2018). (Totals may not sum due to rounding)

TABLE 7.12: COST FEASIBLE PLAN REVENUE/COST BALANCE TABLE (IN MILLIONS YOE \$)

	20	021-20	25¹	20	26-20	30	20)31-20	35	20	36-20	40	20	41-20	45	20	Total 026-20	45
Funding Souce ²	Revenue	Cost	Balance ³	Revenue	Cost	Balance ³	Revenue	Cost	Balance ³	Revenue	Cost	Balance ³	Revenue	Cost	Balance ³	Revenue	Cost	Balance ³
State/Fed	<mark>eral</mark>			,			,			,			,					
Other Roads ⁴	\$78.40	\$78.40	\$0.00	\$175.30	\$182.25 \$185.53	\$6.95 -\$10.23	\$189.20	\$194.69 \$180.90	\$5.49 \$8.30	\$196.80	\$188.00 \$199.03	\$-2.23	\$196.80	\$192.18	\$4.62	\$758.1	\$757.1 \$757.6	\$1.0 \$0.5
SIS	\$141.83	\$141.83		\$185.30	\$185.30	\$0.00	\$730.43	\$730.43	\$0.00	\$349.89	\$349.89	\$0.00	\$56.86	\$56.86	\$0.00	\$1,322.5	\$1,322.5	\$0.0
Total	\$78.40	\$78.40	\$0.00	\$360.60	\$ 367.55	-\$6.95	\$919.63	\$ 925.11	-\$5.49	\$546.69	\$537.89	\$8.80	\$253.66	\$249.04	\$4.62	\$2,080.6	\$2,079.6	\$1.0
	\$141.83	\$141.83			\$370.83	-\$10.23		\$911.33	\$8.30		\$548.92	-\$2.23					\$2,080.1	\$0.5
Local (Illus	strative)																
TIF East	\$14.15	\$14.15	\$0.00	\$7.10	\$3.74	\$3.36	\$8.30	\$6.26	\$2.04	\$11.00	\$11.05	-\$0.05	\$11.00	\$12.11	-\$1.11	\$37.4	\$33.2	\$4.2
TIF West	\$8.37	\$8.37	\$0.00	\$14.10	\$6.47	\$7.63	\$16.60	\$16.89	-\$0.29	\$22.00	\$19.93	\$2.07	\$22.00	\$24.05	-\$2.05	\$74.7	\$67.3	\$7.3
Local Fuel Taxes	\$5.54	\$5.54	\$0.00	\$23.70	\$25.95	-\$2.25	\$45.70	\$41.05	\$4.65	\$31.50	\$33.30	-\$1.80	\$65.60	\$63.02	\$2.58	\$166.5	\$163.7	\$3.2
Other Local	\$1.64	\$1.64	\$0.00	\$0.00	\$0.00	\$0.00	\$0.00	\$0.00	\$0.00	\$0.00	\$0.00	\$0.00	\$0.00	\$0.00	\$0.00	\$0.0	\$0.0	\$0.0
Total	\$29.70	\$29.70	\$0.00	\$44.90	\$36.16	\$8.74	\$70.60	\$64.20	\$6.40	\$64.50	\$64.28	\$0.22	\$98.60	\$99.19	-\$0.59	\$278.6	\$263.8	\$14.8

¹ First five years revenue is equal to cost of programmed improvements.

System Operation and Maintenance

Preservation of the existing transportation infrastructure in Marion County is a top priority, as specified by the LRTP goal to Optimize and Preserve Existing Infrastructure, which is the most heavily weighted LRTP goal. The estimated costs of operating and maintaining existing and planned County roadways, SunTran public transit system, and State Highway System (SHS) in Marion County are reflected in **TABLE 7.13** and, in the case of County roadways and transit, are subtracted from available revenues prior to considering other improvements to the network. In the case of the SHS, the figures represent districtwide estimates for FDOT, District Five.

TABLE 7.13: SYSTEM OPERATION & MAINTENANCE - (COSTS IN 000'S YOE \$)

		2021-2025	2026-2030	2031-2035	2036-2040	2041-2045	
							Total Cost
Marion County Roadways*	Fuel Taxes	\$93,164.7	\$116,900.0	\$137,300.0	\$181,600.0	\$181,600.0	\$617,400.0
SunTran	Local	\$12,020.3	\$7,300.0	\$9,500.0	\$11,600.0	\$14,100.0	\$42,500.0
	State/Federal	\$21,816.9	\$44,800.0	\$49,100.0	\$51,100.0	\$51,100.0	\$196,100.0
State Highway System**	State/Federal	\$2,362,000.0	\$2,785,000.0	\$3,006,000.0	\$3,108,500.0	\$3,108,500.0	\$12,008,000.0

^{*}Countywide estimate based on 2020 County budget, extrapolated for future years

² Revenue categories include only those represented in cost feasible plan.

³ Balance reflects Revenue minus Cost. In cases where it is negative, the difference is less than 10%, per FDOT guidance.

⁴ Other Roads revenue estimates include additional 22% of FDOT revenue estimate for product support per FDOT Revenue Handbook.

^{**}Districtwide estimate for FDOT District 5

Corridor Summaries

The primary travel corridors in Marion County include one limited access facility and a number of principal and major arterial roadways that connect the major activity centers within the County and to the broader region outside the County. Twelve corridors were identified based on their levels of traffic, functional classification, and identified improvement needs. These corridors include:

- · SR 200
- · SR 40
- · US 41
- · 1-75
- · SR 464
- US 27 (west of I-75)
- US 301/US 441/US 27
- · SR 492
- · SR 326
- SR 35
- · CR 484
- · CR 25/25A

There are multiple improvement needs on all these corridors, including roadway capacity, roadway operational improvements, technological improvements, and multimodal projects. The corridor summaries on the following pages include a comprehensive accounting of needed improvements, including cost feasible, boxed fund, and unfunded improvements on these corridors. The variety of improvement needs for any given corridor can represent opportunities to advance multiple types of corridor improvements during the project development process, potentially achieving economy of scale. The corridor summaries are intended to provide a comprehensive needs assessment by corridor and a resource to implementing agencies to take advantage of the potential economies of scale or, at a minimum, to prevent preclusion of certain improvements during the implementation of others. While not all improvements on the summaries are cost feasible, indeed for some corridors there no cost feasible improvements apart from boxed fund projects, they provide an important reference to potential improvements. In some cases, the summaries include improvements on intersecting facilities, particularly with respect to sidewalk or bicycle facility needs, as they can inform the context and needs of connecting facilities during project development phases.

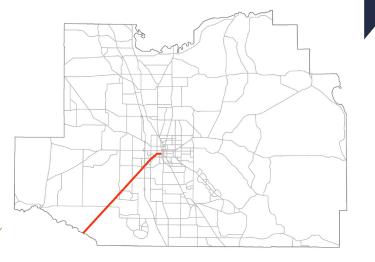
The summaries are specific to the identified corridors and do not include all projects in the LRTP Needs Plan, nor do they include all projects in the Cost Feasible Plan. They include only the primary corridors and respective improvement needs.

CORRIDOR SUMMARIES

SR 200

SR 200 is a key north/south arterial connecting the growing suburban area in southwest Marion County with downtown Ocala. There are several major activity centers on this corridor, including the College of Central Florida, and one of the largest growth rates in the County, in terms of both population and employment. Improvements identified in this corridor include bicycle and sidewalk infrastructure, ITS infrastructure, and new transit service providing a mobility alternative on this congested corridor.

Corridor Map



Corridor Projects

COITI	dor Project					
NAME	PROJECT TYPE	PERIOD	FACILITY	FROM	то	DESCRIPTION
TIP6	Roadway operations	2026-2030	I-75 FRAME Off System			ITS
R1	Roadway capacity	2036-2040	SR 200	Citrus County Line	CR 484	Add 2 lanes
B36	Bike		SW 19th Ave Rd	SW 27th Ave	SW 17th St	5' paved shoulder
SW5			SW College Rd	SW 39th St	SW 17th St	fill sidewalk gap
SW6		Multimodal Boxed Fund	US?27 (S Pine Ave)	SE 3rd Ave	SE 30th St	fill sidewalk gap
SW16	Pedestrian	Program	SW 32nd Ave	SW College Rd	SW 31st Rd	fill sidewalk gap
SW23			SW 43rd Ct	SW 32nd Pl	SW 44th St	fill sidewalk gap
SW35			SW 1st Ave	SW 10th St	SW 11th St	fill sidewalk gap
OPS41		ITS Boxed Fund Program	SW 42nd St.	SR 200	SR 464	ITS/Corridor Management
OPS31			SR 200	CR 484	SR 464	ITS/Corridor Management
OPS50	Roadway operations		SR 200A	US 301	NE 49th St.	ITS/Corridor Management
OPS64			SW 20th St	I-75	SR 200	Emergency vehicle preemption
OPS50			SR 200A	NE 49th St	US 301	ITS/Corridor management
R63	Roadway operations		SW 40th Ave	at SR 200		Intersection realignment
R43	Roadway capacity		SW 20th Street	I-75	SR 200	Add 2 Lanes
PT9		Unfunded	SR 200/VA	Ocala	Ocala	New Local Services
PT4	Transit		Orange Route			Existing Routes expansion (Frequency Improvements)

Reference Documents

Ocala Marion FY 2020/21 - 2024/25 Transportation Improvement Program

Ocala Marion ITS Strategic Plan

Ocala Marion 2035 Bicycle & Pedestrian Master Plan

Ocala Marion Regional Trails Facilities Plan SunTran Transit Development Plan

SR 40

SR 40 is the primary east/west arterial extending the entire distance between the Lake County line to the east and the Citrus County line to the west and intersecting the center of downtown Ocala. The portion of SR 40 east of SR 326 is a Strategic Intermodal System (SIS) facility, with a roadway widening project in the SIS cost feasible plan. The portion to the west is also planned for roadway widenings. There are also bicycle, sidewalk, trail, ITS, and transit improvements needed in this important corridor.



Corridor Projects

NAME	PROJECT TYPE	PERIOD	FACILITY	FROM	то	DESCRIPTION
TIP11	Roadway operations	2026-2030	SR 40	SW 40th Ave	SW 27th Ave	Add turn lanes
SIS13			SR 40	End of 4 lanes	CR 314	Add lanes & reconstruct
R13	Roadway capacity		SR 40	SW 60th Ave	I-75	Add 2 lanes
R14		2026-2030	SR 40	I-75	SW 27th Ave	Add 2 lanes
OPS56	Roadway operations		SR 40 Downtown Operational Imp.	US 441	NE 8th Ave	Pedestrian and traffic ops improvements
SIS1			SR 40	CR 314	CR 314A	Add 2 lanes
SIS2	Roadway capacity	2031-2035	SR 40	CR 314A	Levy Hammock Rd	Add 2 lanes
OPS55	Roadway operations		SR 40	SR 35		Intersection/ reconstruction Roundabo
R12	Roadway capacity	2036-2040	SR 40	SW 140th Ave	CR 328	Add 2 lanes
OPS54	Roadway operations	2041-2045	SR 40 - East Multimodal Imp.	SW 140th Terr	NE 60th Ct	Add turn lanes, enhance illumination, ped. safety
C4	Corridor Study	Corridor Studies Boxed Fund Program	SR 40	SE 183rd Ave Rd	Lake Co Line	Corridor Study (capacity, safety)
TIP25	Bike		SR 40 (Black Bear Trail)	SE 183rd Rd	US 17 (Volusia Co)	Bike path
B22	Bike		SR 40 to Silver Springs State Park Connection	Half Mile Creek Trailhead	US 41	Bicycle bridge or underpass
B25	Mulituse Trail		SR 40	CR 328	SE 17th St	5' pave shoulder
SW11	Pedestrian		SE 11th Ave	Silver Springs Blvd	Ocala	Fill sidewalk gap
SW199	Pedestrian	NA. Jaine - Jal	SR 40 - West Multimodal Improvement	CSX Rail Bridge	I-75	Sidewalk widening, reconditioning
T18	Trails	Multimodal Boxed Fund Program	Black Bear Trail	Silver Springs State Park	Wildcat Lake Boat Ramp	Multi use trail
T5	Trails		Silver Springs to Hawthorne Trail	Silver Springs State Park	Alachua County Line; Hawthorne	Multi use trail
Т3	Trails		Ocala to Silver Springs Trail	Osceola Trail / Ocala City Hall	Silver Springs State Park	Multi use trail
B18	Bike		Withlacoochee Bay Trail	Downtown Dunnellon	Levy County Line	12' shared use path
SW98	Pedestrian		NE 12th Ave	NE 14th St	Silver Springs Blvd	Fill sidewalk gap

SR 40 Cont'd

NAME	PROJECT TYPE	PERIOD	FACILITY	FROM	то	DESCRIPTION
OPS35			SR 40	NE 1st Ave.	SE 25th Ave	ITS/Corridor Management
OPS16	D	ITS Boxed Fund	SR 40	SW 60th Avenue	SR 35	ITS/Corridor Management
OPS34	Roadway operations	Program	SR 40	Hwy 328	SW 27th Ave	ITS/Corridor Management
OPS29			SR 40	SR 35	CR 314A	ITS/Corridor Management
OPS57	Roadway operations		NE 8th Ave	SR 40	SR 492	Remove 2 lanes, add multimodal enhancements
RII	Roadway capacity	l les formation al	SR 40	US 41	SW 140th Avenue	Add 2 lanes
PT1	· Transit	Unfunded	Green Route			Existing Routes expansion (Frequency Improvements)
PT6			Yellow Route			Existing Routes expansion (Frequency Improvements)

Reference Documents

FDOT Strategic Intermodal System 2045 Cost Feasible Plan Ocala Marion ITS Strategic Plan

Ocala Marion 2035 Bicycle & Pedestrian Master Plan

Ocala Marion Regional Trails Facilities Plan

SunTran Transit Development Plan

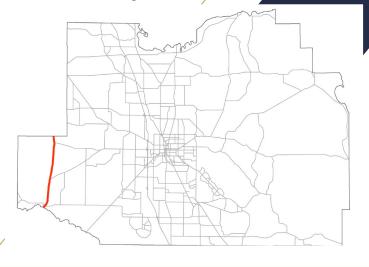
Ocala Marion FY 2020/21 - 2024/25 Transportation Improvement Program

CORRIDOR SUMMARIES

US 41

US 41 extends through the southwest corner of Marion County, serving as a regional north/south arterial that passes through downtown Dunnellon. Needed improvements on this short corridor within the County include ITS infrastructure and roadway widening with a multi-use trail.





Corridor Projects

NAME	PROJECT TYPE	PERIOD	FACILITY	FROM	то	DESCRIPTION		
OPS18	D. I	ITS Boxed Fund Program	US 41	Citrus County Line	SW 111th Place Lane	ITS/Corridor Management		
OPS49	Roadway operations		US 41	SW 111th Place Lane	SR 40	ITS/Corridor Management		
R31		ity Unfunded	Dunnellon Bypass	CR 40	US 41	New 2 lanes		
R15	Roadway capacity		US 41	SR 40	Levy County Line	Add 2 Lanes, multi-use trail		
R53			US 41	SW 111th Place Lane	SR 40	Widen to 4 lanes, multi-use trail		

Reference Documents

Ocala Marion ITS Strategic Plan

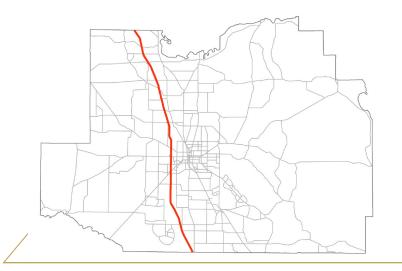
Marion County Comprehensive Plan

CORRIDOR SUMMARIES

Interstate 75

Interstate 75 is the primary north south artery in Marion County, serving regional and interregional travel. As a Strategic Intermodal System (SIS) facility, improvements on I-75 are planned by FDOT. Projects on I-75 in the LRTP include widenings, managed lanes, and interchange improvements, including one new interchange at NW 49th St and modification of the interchange at US 27. Other needed improvements in this corridor include ITS infrastructure on parallel routes and new express bus service connecting the south part of Marion County with downtown Ocala.

Corridor Map



Corridor Projects

NAME	PROJECT TYPE	PERIOD	FACILITY	FROM	то	DESCRIPTION
4352091		2021-2025	1-75	at End of NW 49th St	End of NW 35th St	New Interchange
SIS10			I-75	CR 484	CR 318	Add 2 lanes to build 8
SIS7		2031-2035	I-75	CR 484	CR 318	Add 4 anes (special use lanes)
SIS14	Roadway capacity		1-75	Sumter/Marion county	CR 484	Add 2 lanes to build 8
SIS6		0076 00 (0	I-75 (Mainline)	CR 318	Alachua County Line	Add 2 lanes
SIS8		2036-2040	1-75	Sumter/Marion county	CR 484	Managed lanes
SIS3	Roadway operations	2041-2045	I-75	at US 27		Interchangemodification
T32	Trails	Multimodal Boxed Fund Program	I-75 landbridge	at CFG		Replace and possibly enhance landbridge
OPS1			I-75 (Interchange)	SR 40		Operational Improvements
OPS2			I-75 (Interchange)	CR 484		Operational Improvements
OPS20			Marion Oaks Manor Ext	Overpass at I-75		New Overpass
OPS21	Roadway operations		SW 95th St	Interchange at I-75		New Interchange
OPS22		Unfunded	NW/SW 27th Ave	SW 42nd Street	SR 200	ITS/Corridor Management
OPS23	-		NW/SW 27th Ave	SR 200	SR 40	ITS/Corridor management
OPS58			SW 20th St	Interchange at I-75		New Interchange
PT22			Marion Oaks Express			New Service
PT3	Transit		Purple Route			Existing Routes Expansion (Frequency Improvements)

Reference Documents

FDOT Strategic Intermodal System 2045 Cost Feasible Plan

Ocala Marion Regional Trails Facilities Plan

Ocala Marion 2035 Bicycle & Pedestrian Master Plan

SunTran Transit Development Plan

SR 464

SR 464 is north/south roadway connecting Silver Springs Shores and Ocklawaha in southeast Marion County to downtown Ocala. The area near Oak Rd was also identified as a freight activity center and the potential for freight movement related infrastructure improvements. Other needs identified in this corridor include multiple bicycle, sidewalk, and trail projects on SR 464 and intersecting roadways. ITS infrastructure improvements and frequency improvements to the existing Blue and Red bus routes are also needed.

Corridor Map



Corridor Projects

NAME	PROJECT TYPE	PERIOD	FACILITY	FROM	то	DESCRIPTION
C8	Corridor Study	Corridor Studies Boxed Fund Program	Oak Rd	Emerald Rd	SE Maricamp Rd	Corridor Study (capacity, goods movement)
B37	Bike		SR 464	SR 200	US 441	5' paved shoulder
SW12			SE 18th Ave	SE 17th St	SE 28th Loop	fill sidewalk gap
SW53			SE 38th St	SE Lake Weir Ave	SE 31st St	fill sidewalk gap
SW137			SE Maricamp Rd	Bahia Ave	Oak Rd	fill sidewalk gap
SW13			SE 3rd Ave	S Magnolia Ave	SE 17th St	fill sidewalk gap
SW19			SE 22nd Ave	E Fort King St	SE 17th St	fill sidewalk gap
SW20			SE 24th St	SE Maricamp Rd	SE 36th Ave	fill sidewalk gap
SW29			SE Maricamp Rd	SE 36th Ave	SE 38th St	fill sidewalk gap
SW65			SW 17th St	SW College Road	SW 12th Ave	fill sidewalk gap
SW72			SE Lake Weir Ave	SE 31st St	SE 38th St	fill sidewalk gap
SW86			SW 19th Ave Rd	SW 17th St	W of SW 21st Ave	fill sidewalk gap
SW129		Multimodal Boxed Fund	SE Maricamp Rd	SE 44th Ave	Pine Road	fill sidewalk gap
SW128		Program	SE Maricamp Rd	SE 31st St	SE 44th Ave Rd	fill sidewalk gap
SW148			SE 44th Ave Rd	SE 48th Place Rd	SE Maricamp Rd	fill sidewalk gap
SW191			SE 30th Ave	SE 32nd Ave	Existing sidewalk to the south	Connectivity to the park and YMCA
T33			Forest High School SRTS	SE 38th St/ SE 47th Ave	Ocala Rotary Sportsplex	Multi use trail
T28	Trails		Cannon-Dunnellon Segment	Pruitt Trailhead	Bridges Rd Trailhead	Multi use trail
T12			SE Maricamp Rd.	SE 31st St	Baseline/SE 58th Ave	12' shared use path
T15			Maricamp Rd.	Baseline/SE 58th Ave	Designated bike lane east of Oak Rd	12' shared use path

SR 464 Cont'd

NAME	PROJECT TYPE	PERIOD	FACILITY	FROM	то	DESCRIPTION
OPS17			SR 464	SR 200	SR 35	ITS/Corridor Management
OPS44			SW 27th Ave/SW 19th AveRoad	SW 42nd St	SR 464	ITS/Corridor Management
OPS37	Roadway operations	ITS Boxed Fund	SR 464	SR 200	Oak Rd	ITS/Corridor Management
OPS26		Program	CR 464	Midway Rd	Oak Rd	ITS/Corridor Management
OPS70			Maricamp Rd	Oak Rd	SE 108th Terr Rd	Emergency vehicle preemption
PT2	T	Lie Considerati	Blue Route			Existing Routes expansion (Frequency Improvements)
PT5	Transit	Unfunded	Red Route			Existing Routes expansion (Frequency Improvements)

Reference Documents

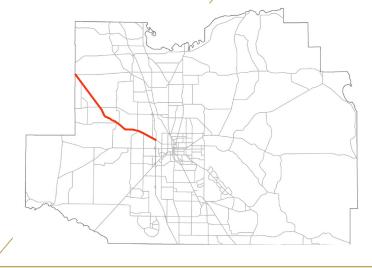
Ocala Marion ITS Strategic Plan
Ocala Marion 2035 Bicycle & Pedestrian Master Plan

Ocala Marion Regional Trails Facilities Plan SunTran Transit Development Plan

US 27

The portion of US 27 west of I-75 is a SIS facility that connects I-75 with US 19 to the west. The SIS cost feasible plan includes an improvement to the existing interchange at US 27 and I-75. Other needs identified on the segment of US 27 east of I-75 include roadway widening and ITS infrastructure improvements.

Corridor Map



Corridor Projects

NAME	PROJECT TYPE	PERIOD	FACILITY	FROM	то	DESCRIPTION
R9	Roadway capacity	2041-2045	US 27	I-75	NW 27th Avenue	Add 2 lanes
T26		Multimodal	Silver River to Bronson Corridor	Levy County Line	NE 58th Ave	Multi use trail
T16	Trails	Boxed Fund Program	Bonnie Heath Blvd.	NW 60th Avenue	NW Hwy 225A	12' multi use trail
OPS12		ITS Boxed Fund Program	US 27	NW 27th Avenue	US 441	ITS/Corridor Management
OPS28	Roadway operations		US 27	NW 70th Ave.	I-75	ITS/Corridor Management
OPS71		riogram	US 27	I-75	NW 27th Ave	Emergency vehicle preemption
R8		Unfunded	US 27	NW 44th Avenue	I-75	Add 2 lanes
R29	Roadway capacity		NW 60th Avenue	US 27	NW 49th Street	New 2 Lane

Reference Documents

Ocala Marion ITS Strategic Plan

Ocala Marion Regional Trails Facilities Plan

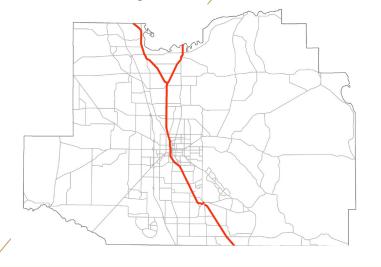
Ocala Marion 2035 Bicycle & Pedestrian Master Plan

CORRIDOR SUMMARIES

SR 301/US 441/US 27

The US 441/US301/US27 corridor extends from the southeast corner of the County to the Alachua County line to the north, bisecting downtown Ocala. It is a regionally significant corridor connecting Lady Lake in Lake County with Belleview, Ocala, and Gainesville to the north. Extensive infrastructure needs were identified on the corridor, consisting of two roadway widening projects on the south end and many sidewalk and trail improvements on intersecting roadways. ITS infrastructure and transit service improvement were also identified providing service between Belleview and Ocala.

Corridor Map



Corridor Projects

NAME	PROJECT TYPE	PERIOD	FACILITY	FROM	то	DESCRIPTION
R5	Roadway capacity	2031-2035	US 441	CR 42	SE 132nd Street Rd	Add 2 lanes
B34	Bike		SE 95th St	CR 475	US 441	5' paved shoulder
SW102			US 441	US 301	Del Webb Blvd	fill sidewalk gap
SW196			SE 110th St	US 301	Lilian Lake Park	Crossing at US 441
SW2			US 27 (S Pine Ave)	SE 38th St	SE 52nd St	fill sidewalk gap
SW4			US 27 (S Pine Ave)	SE 3rd Ave	SE 30th St	fill sidewalk gap
SW7			US 301	W Anthony Rd	NW 28th St	fill sidewalk gap
SW15			N Magnolia Ave	NW 28th St	NW 20th St	fill sidewalk gap
SW18			SW 1st Ave	SW 15th PI	SW 17th St	fill sidewalk gap
SW37			NE 28th St	US 301	E of NE Jacksonville Rd	fill sidewalk gap
SW74			W Anthony Rd	NW 34th Pl	US 301	fill sidewalk gap
SW91			NW 35th St	NW 16th Ave	US 301	fill sidewalk gap
SW101		Multimodal Boxed Fund	SW 5th St	SW 1st Ave	Pine Ave	fill sidewalk gap
SW104	Pedestrian	Program	SE 110th St	SE 36th Ave	US 441	fill sidewalk gap
SW107			SE 102nd Pl	US 441	SE 52nd Ct	fill sidewalk gap
SW108			SE 95th St	Cross Florida Trail	US 441	fill sidewalk gap
SW70			NE 35th St	US 301	NE 25th Ave	fill sidewalk gap
SW180			US 441	Del Webb Blvd	SE 147th Pl	fill sidewalk gap
SW176			US 27 (Pine Ave)	W of SE 10th Ave	SE 10th Ave	fill sidewalk gap
SW172		SE 147th Pl	SE 84th Terr	US 441	fill sidewalk gap	
SW171			SE Sunset Harbor Rd	US 441	SE 95th Ave	fill sidewalk gap
SW177			US 441	SE Sunset Harbor Rd	SE 173rd St	fill sidewalk gap
SW114			SE 55th Ave Rd	US 27 (SE Ashbier Blvd)	SE 132nd St Rd	fill sidewalk gap
SW192			SW 1st Ave	Ft. King St	SE Pine Ave	Fills critical sidewalk gap

SR 301/US 441/US 27 Cont'd

NAME	PROJECT TYPE	PERIOD	FACILITY	FROM	то	DESCRIPTION
SW63			SW 1st Ave	US 27 (S Pine Ave)	SW 29th St Rd	fill sidewalk gap
SW197	Pedestrian		US 301	SE 62nd Ave	SE 115th Ln	Add sidewalks on N side of street
SW198		Multimodal Boxed Fund Program	SE 113th St	Hames Rd	SE 56th Ave	Add sidewalks on N side of street
TII			Belleview to Greenway Trail	Lake Lillian Park	Cross Florida Greenway	
T17	Trails		US 441 to Mcintosh to Ocala Connector	Mcintosh	Ocala Connector	12' multi use trail
T14			Ocala-Summerfield Rd./ SE 135th St./SE 80th Ave.			sharrows, signage, traffic calming
OPS36			E Magnolia Ave/E 1st Ave.	NE 20th St.	SR 200/SE 10th St	ITS/Corridor Management
OPS5			US 301	Sumter County Line	CR 42	ITS/Corridor Management
OPS6		ITS Boxed Fund	US 301	SE 143rd Place	US 441	ITS/Corridor Management
OPS7			US 441	SE 132nd Street Rd	US 301	ITS/Corridor Management
OPS8			US 441	US 301	CR 475	ITS/Corridor Management
OPS9	Roadway operations	Program	US 441	CR 475	SR 200	ITS/Corridor Management
OPS10			US 441	SR 200	CR 25A	ITS/Corridor Management
OPS13			US 27	SW 27th Avenue	SR 35	ITS/Corridor Management
OPS32			US 301/US 441	SE 165th St.	SR 464	ITS/Corridor Management
OPS33			US 301	NW 35th St.	SR 326	ITS/Corridor Management
OPS59			US 301	SR 326	W Hwy 329	Emergency vehicle preemption
R2			US 301	CR 42	SE 143rd Place	Add 2 lanes
R3	Roadway capacity		US 441	Sumter County Line	CR 42	Add 2 lanes
R46		Unfunded	Lake Weir Avenue	SE 31st Street	SR 464	Add 2 Lanes
PT32	Transit		Downtown Circulator			New Circulator Service
TIP17	Roadway operations		US 441	at SR 464		Traffic ops improvement

Reference Documents

Ocala Marion FY 2020/21 - 2024/25 Transportation Improvement Program

Ocala Marion ITS Strategic Plan

Ocala Marion 2035 Bicycle & Pedestrian Master Plan

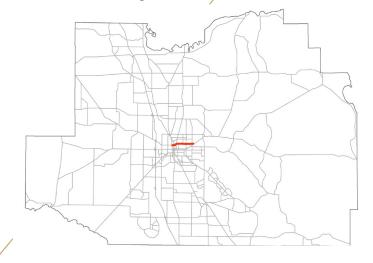
Ocala Marion Regional Trails Facilities Plan SunTran Transit Development Plan

CORRIDOR SUMMARIES

SR 492

SR 492 is an east/west roadway connecting US 441 to SR 40 to the east. A range of improvement types were identified and included in the needs plan, including a roadway widening and ITS infrastructure.

Corridor Map



Corridor Projects

COII	ldor Projec	,(3				
NAME	PROJECT TYPE	PERIOD	FACILITY	FROM	то	DESCRIPTION
B35	Bike		NE Osceola Ave	Bonnie Heath Blvd	NE 14th St	5' paved shoulder
SW3			NE 14th St	NE 24th Ave	NE 25th Ave	fill sidewalk gap
SW187			NE 17th Ave	NE 14th St	NE 3rd St	Improves school, crossing guard, transit access
SW25	Dada-tuian	Multimodal	NE 19th Ave	NE 28th St	NE 14th St	fill sidewalk gap
SW32	Pedestrian	Boxed Fund Program	NE 8th Ave	NE Jacksonville Rd	NE 10th St	fill sidewalk gap
SW64			NE 36th Ave	NE 14th St	NE 20th Pl	fill sidewalk gap
SW87			NE 25th Ave	NE 14th St	NE 49th St	fill sidewalk gap
T9	Trails		Watula Trail & NE 8th Road Trail	Tuscawilla Art Park	CR 200A/SE Jacksonville Road	
OPS60	Roadway operations	ITS Boxed Fund Program	US 492	US 301	SR 40	Emergency vehicle preemption
PT29	Transit		Silver Route			Existing Routes expansion (Frequency Improvements)
R32			NE 36th Avenue	NE 14th Street	NE 20th Place	Add 2 Lanes
R33	Roadway capacity	Unfunded city	NE 36th Avenue	NE 25th Street	NE 35th Street	Add 2 Lanes
R34			NE 25th Avenue	NE 14th Street	NE 24th Street	Add 2 Lanes

Reference Documents

Ocala Marion ITS Strategic Plan

Ocala Marion Regional Trails Facilities Plan

Ocala Marion 2035 Bicycle & Pedestrian Master Plan

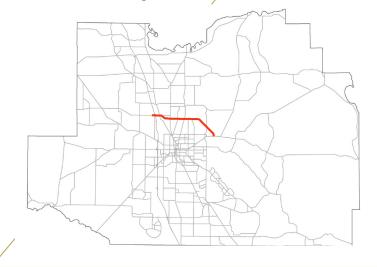
SunTran Transit Development Plan

CORRIDOR SUMMARIES

SR 326

SR 326 provides a bypass route connecting SR 40 to the east with US 441 and I-75 on the west side of Ocala. The roadway is a Strategic Intermodal System (SIS) facility and is currently scheduled for widening in the outer years of the SIS cost feasible plan. Widening of the non-SIS portion of the roadway west of I-75 is also included in the needs plan, as well as a sidewalk improvement on an intersecting roadway in that segment.

Corridor Map



Corridor Projects

NAME	PROJECT TYPE	PERIOD	FACILITY	FROM	то	DESCRIPTION
R30		2041-2045	NW 44th Avenue	NW 60th Street	SR 326	Add 2 Lanes
SIS12	Roadway capacity	2041-2045	SR 326	US 441	CR 200A	Add 2 lanes
OPS30	Roadway operations	ITS Boxed Fund Program	SR 326	I-75	SR 200A	ITS/Corridor Management
R72			CR 200A Ph 3	NE 35th St	SR 326	Add 2 lanes
R7	Roadway capacity	Unfunded	SR 326	CR 200A	NE 36th Avenue	Add 2 lanes

Reference Documents

FDOT Strategic Intermodal System 2045 Cost Feasible Plan

Ocala Marion ITS Strategic Plan

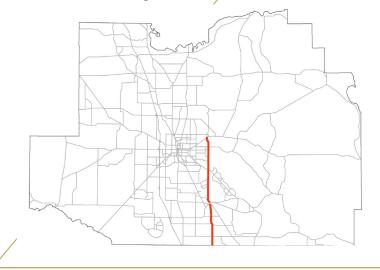
Ocala Marion 2035 Bicycle & Pedestrian Master Plan

CORRIDOR SUMMARIES

SR 35

SR 35 is a north south roadway on the east side of Marion County, connecting US 441 in Belleview to SR 40 to the north. Intersection improvements, roadway widening, ITS infrastructure, and non-motorized needs are included in this corridor on SR 35 and intersecting roadways in the needs plan.

Corridor Map



Corridor Projects

NAME	PROJECT TYPE	PERIOD	FACILITY	FROM	то	DESCRIPTION
OPS46	Roadway operations	2026-2030	SR 35	Foss Rd		Intersection improvement
R10	Roadway capacity	2036-2040	SR 35	CR 25	SE 92nd Place Rd	Add 2 lanes
SW83	Pedestrian		NE 7th St	NE 36th St	NE 58th Ave	fill sidewalk gap
SW118	Pedestrian		E Fort King St	NE 48th Ave	NE 58th Ave	fill sidewalk gap
SW174	Pedestrian		NE 35th St	NE 48th Terr	NE 59th Terr	fill sidewalk gap
B11	Bike	Multimodal Boxed Fund Program	SR 35 (Baseline Rd)	SR 25 (Hames Rd)	SE Maricamp Rd	Designated bike lane
312	Bike		SR 35 (Baseline Rd)	SR 40	NE 97th Street Rd	Designated bike lane
Г34	Trails		Bikeway to Silver Springs gap	N end of Silver Springs Bikeway II	Silver Springs State Park	Multi use trail
Г7	Trails		Santos to Baseline, US 441 crossing	Santos to Baseline	US 441 Crossing	
Г34	Trails		Bikeway to Silver Springs gap	N end of Silver Springs Bikeway II	Silver Springs State Park	Multi use trail
OPS14	Roadway operations	ITS Boxed Fund	SR 35	SE 92nd Place Rd	SR 464	ITS/Corridor Management
OPS15	Roadway operations	Program	SR 35	SR 464	SR 40	ITS/Corridor Management
244	Roadway capacity	Unfunded	SE 92nd Place Rd	US 441	SR 35	Add 2 Lanes
278	Roadway operations	2036-2040	SR 35/Baseline Road at SR/CR 464			Intersection/Flyover

Reference Documents

Ocala Marion ITS Strategic Plan

Ocala Marion Regional Trails Facilities Plan

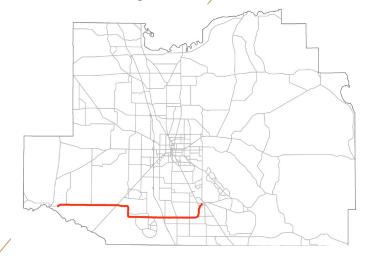
Ocala Marion 2035 Bicycle & Pedestrian Master Plan

Marion County Comprehensive Plan

CR 484

CR 484 is the primary east/west roadway in south Marion County. This corridor connects Belleview to Marion Oaks to the west and extends to Dunnellon in the southwest corner of the County. This is a critical corridor with significant single family residential growth in Marion Oaks, as well as a planned distribution center development at the Florida Crossroads Commerce Park near Marion Oaks. Identified needs include roadway widenings; sidewalk, trail, and bicycle lane improvements; and ITS infrastructure improvements. The system needs assessment evaluation identified traffic congestion and safety as key issues in this corridor.

Corridor Map



Corridor Projects

NAME	PROJECT TYPE	PERIOD	FACILITY	FROM	то	DESCRIPTION
C2	Corridor study	Corridor Studies Boxed Fund Program	CR 484	SR 200	Marion Oaks Tr	Corridor Study (capacity, safety)
C3	Corridor study		CR 484	US 41	SW 140th Ave	Corridor Study (capacity, safety)
SW183			SE 132nd St Rd	SE 55th Ave Rd	US 301	fill sidewalk gap
SW182			CR 484	SE 30th Ct	SE 36th Ave	fill sidewalk gap
SW181	- Pedestrian		CR 484	SE 25th Ave	SE 132nd St Rd	fill sidewalk gap
SW112	- r edestrian		CR 484	US 27 (SE Ashbier Blvd)	CR 484/SE 132nd St Rd	fill sidewalk gap
SW105			SE 36th Ave	SE 95th St	SE Highway 42	fill sidewalk gap
T10		Multimodal Boxed Fund Program	Nature Coast Trail	Levy County Line	CR 484	12' multi use trail
T13			CR 484	Cross Florida Greenway	Designated bike lane on CR 484	12' multi use trail
T29	Trails		CR 484 trail tunnel	N of paved trail tunnel on CFG		Trail tunnel
Т8			CR484 Pennsylvania Ave Multi-Modal	Blue Run Park	Mary Street	12' multi use trail
В9	Bike		CR 484	SW 16th Ave	SR 25 (Hames Rd)	5' paved shoulder
В8			Marion Oaks Course	SW 49th Ave	CR 484	5' paved shoulder
OPS42	Roadway operations	ITS Boxed Fund Program	SR 484	Marion Oaks Course	US 441	ITS/Corridor Management
OPS53	Roadway operations	Illustrative	Marion Oaks Blvd	Marion Oaks Blvd	CR 484	Reconfigure intersection
	Safety Fed/State		CR 484	at SW 135th Street Road		Intersection/Safety
	Safety	Fed/State	CR 484	at Marion Oaks Boulevard Intersection/		Intersection/Safety

CORRIDOR SUMMARIES

CR 484 Cont'd

NAME	PROJECT TYPE	PERIOD	FACILITY	FROM	то	DESCRIPTION
OPS72		Unfunded	CR 484	Marion Oaks Pass	SR 200	Add 2 lanes
R64			CR 484	SW 49th Avenue	Marion Oaks Pass	Add 2 lanes
R60			Marion Oaks Manor	SW 18th Ave Rd	CR 475	New 2 lanes
R27	Roadway capacity		CR 484	SW 20th Avenue Road	CR 475A	Add 2 Lanes
R26			CR 484	SW 49th Avenue	SW 20th Avenue Road	Add 2 Lanes
R67			Marion Oaks Manor	Marion Oaks Blvd	Marion Oaks Dr	Complete EB lanes
R71	Roadway operations		W Pennsylvania Ave	Cedar St	US 41	Intersection reconstruction

Reference Documents

Ocala Marion ITS Strategic Plan

Ocala Marion 2035 Bicycle & Pedestrian Master Plan Ocala Marion Regional Trails Facilities Plan

CR 25/25A

The CR 25 and CR 25A corridor circumventing Lake Weir in southeast Marion County connects US 441 south of the Lake County line to US 441 in Belleview, passing through the communities of Weirsdale and Ocklawaha on the south and north sides of the lake, respectively. Identified needs on this corridor and intersecting roadways include roadway widening and sidewalk/bicycle lane infrastructure improvements. The system needs assessment evaluation identified traffic congestion and safety as key issues in this corridor.





Corridor Projects

NAME	PROJECT TYPE	PERIOD	FACILITY	FROM	то	DESCRIPTION
C7	Corridor study	Corridor Studies Boxed Fund Program	SE Sunset Harbor Rd	SE 100th Ave	CR 25	Corridor Study (capacity, safety)
SW110			SE 110th St Rd	SE Baseline Rd	SE 90th Ct	fill sidewalk gap
SW113			SE 110th St/CR 25	SE Baseline Rd	CR 25A	fill sidewalk gap
SW126	- Pedestrian		CR 25	SE 110th St Rd	E of SE 80th Ct	fill sidewalk gap
SW80	T edestridit		NW Gainesville Rd	NW 37th St	S of NW 35th St	fill sidewalk gap
SW127			CR 25	SR 25A	SE 108th Terr Rd	fill sidewalk gap
B19	Bike	Multimodal Boxed Fund Program	Villages Trail	Lake Weir	Lake County line	12' shared use path
B10			SR 25 (Hames Rd)	US 441	SR 35 (Baseline Rd)	5' paved shoulder
B13			CR 25 (Ocala Rd)	SR 35 (Baseline Rd)	SE Sunset Harbor Rd	5' paved shoulder
B14			SE Sunset Harbor Rd	CR 25 (Ocala Rd)	SE 100th Ave	5' paved shoulder
B15			SE 100th Ave	SE Sunset Harbor Rd	CR 25 (Ocala Rd)	5' paved shoulder
B27			SE 110 Street Rd	CR 25	SE Maricamp Rd	5' paved shoulder
R41	Roadway capacity	ity Unfunded	CR 25	SR 35	SE 92nd Loop	Add 2 Lanes
R42			CR 25	SE 92nd Loop	SE 108th Terrace Rd	Add 2 Lanes

Reference Documents

Ocala Marion 2035 Bicycle & Pedestrian Master Plan

Unfunded Projects

Resources available to address infrastructure improvement needs are rarely sufficient to implement all identified projects. There are a number of improvements that remain unfunded, in the context of the LRTP and the Cost Feasible Plan. Unfunded needs include mostly roadway capacity improvements, interchange improvements, and transit service improvements identified in the Needs Plan. A list of unfunded needs is presented in **TABLE 7.14** and **FIGURE 7.9**.

TABLE 7.14: UNFUNDED PROJECTS

PROJECT TYPE	FACILITY	FROM	то	PROJECT DESCRIPTION
	I-75 (Interchange)	SR 40		Upgrade interchange
	Marion Oaks Manor Ext	Overpass at I-75		Grade separation
	NE 8th Ave	SR 40	SR 492	Complete Street
	SW 20th St	Interchange at I-75		New interchange
	W Pennsylvania Ave	Cedar St	US 41	Intersection geometry
	SR 40	US 41	SW 140th Avenue	Widen to 4 lanes
	US 301	CR 42	SE 143rd Place	Widen to 6 lanes
	SW 49th Ave	SW 95th Street	Marion Oaks Trail	Widen to 4 lanes
	CR 484	SW 49th Avenue	SW 20th Avenue Road	Widen to 6 lanes
	CR 484	SW 20th Avenue Road	CR 475A	Widen to 6 lanes
	NW 49th Street	NW 70th Avenue	1.1 mile west of NW 44th Avenue	New 2 lane
	NW 60th Avenue	US 27	NW 49th Street	New 2 lane
	US 441	Sumter County Line	CR 42	Widen to 6 lanes
	Dunnellon Bypass	CR 40	US 41	New 2 lane
	NE 36th Avenue	NE 14th Street	NE 25th Street	Widen to 4 lanes
	NE 36th Avenue	NE 25th Street	NE 35th Street	Widen to 4 lanes
	NE 25th Avenue	NE 14th Street	NE 24th Street	Widen to 4 lanes
Roadway Projects	NE 25th Avenue	24th Street	NE 35th Street	Widen to 4 lanes
	CR 25	SR 35	SE 92nd Loop	Widen to 4 lanes
	CR 25	SE 92nd Loop	SE 108th Terrace Rd	Widen to 4 lanes
	SW 20th Street	I-75	SR 200	Widen to 4 lanes
	SE 92nd Place Rd	US 441	SR 35	Widen to 4 lanes
	Lake Weir Avenue	SE 31st Street	SR 464	Widen to 4 lanes
	SE 17th Street	SE 44th Avenue	SE 47th Avenue	New 2 lane
	CR484/Pennsylvania Ave	Blue Run Park	Mary Street	Multimodal improvements
	NE 35th St/NE 60th Ct	NE 36th Avenue	SR 40	Widen to 4 lanes
	Marion Oaks Manor	SW 18th Ave Road	CR 475	New 2 lane
	NW 37th Ave	SR 40	US 27	New 2 lane
	NW 37th Ave	SR 40	US 27	New 2 lane
	SW 40th Ave Realignment	at SR 200		Intersection geometry
	SW 38th St	SW 80th Avenue	SW 60th Avenue	Widen to 4 lanes
	SR 326	CR 200A	NE 36th Avenue	Widen to 4 lanes
	SW 38th St	SW 60th Avenue	SW 43rd Ct	Widen to 4 lanes
	CR 484	Marion Oaks Pass	SR 200	Widen to 4 lanes
	CR 200A Ph 3	NE 35th Street	SR 326	Widen to 4 lanes
	NW 35th Avenue	NW 49th/35th	NW 63rd Street	New 4 lane

CHAPTER 7

PROJECT TYPE	FACILITY	FROM	то	PROJECT DESCRIPTION
	CR 42	US 441	CR 25	Widen to 4 lanes
	SW 165th St	Marion Oaks Blvd	Marion Oaks Lane	Widen to 4 lanes
Roadway Projects	US 27	NW 44th Avenue	I-75	Widen to 6 lanes
	I-75	CR 318	Marion/Alachua Co Line	Add 4 Special Use Lanes
	I-75	CR 484	CR 318	Add 4 Special Use Lanes
	Green Route			Frequency improvemen
	Blue Route			Frequency improvemen
	Purple Route			Frequency improvemen
	Orange Route			Frequency improvemen
	Red Route			Frequency improvemen
	Yellow Route			Frequency improvemen
	Silver Route			Frequency improvemen
	SR 200 North Circulator			New Circulator Service
Transit Projects	SR 200/Marion Oaks Circulator			New Circulator Service
	East Ocala Circular			New Circulator Service
	Belleview Circular			New Circulator Service
	South Ocala Circulator			New Circulator Service
	Downtown Circulator			New Circulator Service
	Marion-Ocala Express			New Express Services
	SR 200/VA			New Local Service
	varying locations			Transit Shelters
	Union Station			Restroom facility

FIGURE 7.9: UNFUNDED ROADWAY PROJECTS

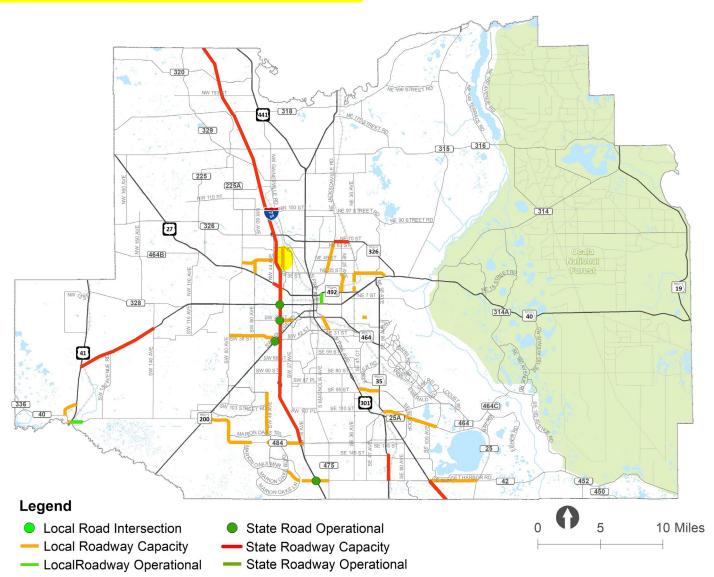
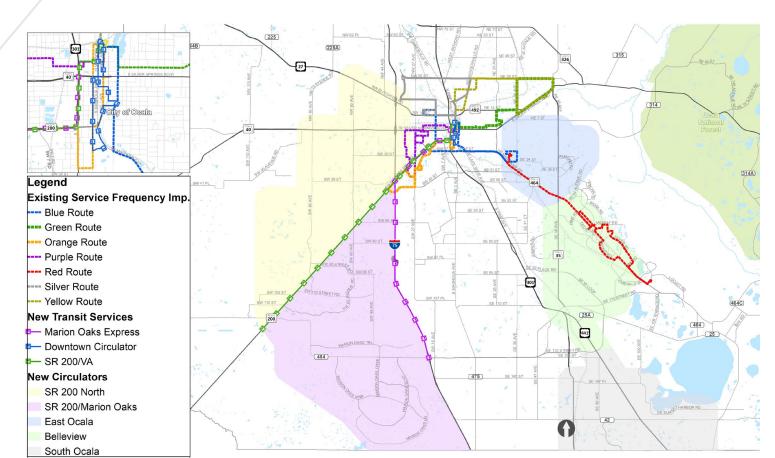


FIGURE 7.10: UNFUNDED TRANSIT PROJECTS





TO: Committee Members

FROM: Rob Balmes, Director

RE: SunTran Transit Development Plan (TDP) Update

Summary

SunTran is in process of conducting a major update to the 10-year Transit Development Plan (TDP) for Ocala/Marion County. As part of this update process, the project team is developing and reviewing various alternatives to improve service, along with identifying the design of rider-oriented service such as Microtransit.

Mr. Steven Neal, Transportation Manager for the City of Ocala, will provide a presentation on the TDP, including current status and timeline for adoption.

Attachment(s)

• SunTran Transit Development Plan presentation (PDF)

If you have any questions, please contact me at: 438-2631.





Ocala Marion County Transportation Planning Organization (TPO) Committee Meetings

September 13, 2022


Principles



These guiding principles, and the goals on the following slide, were used to create the improvements that will promote an easy to use, rider-oriented service.









Goals



Environment and **Equity**

Enhance the integration of transit services to support environmental sustainability and address equity issues within the community.

Accessibility

Expand transit services to maximize access to opportunities.

Usability

Make the system more convenient and useful for residents and visitors.

Efficiency

Maximize the productivity and financial efficiency of transit operations.

Presence

Engage the community to improve service awareness and public support.

Evaluation Criteria

Evaluation Criteria



- 1. Meets Goals & Objectives 50%
- 2. Public Engagement 12.5%
- 3. Equity 12.5%
 - Low-income populations
 - Minority populations
- 4. Markets 12.5%
 - Population & Jobs
 - Activity Centers
- 5. Efficiency 12.5%
 - Route streamlining
 - Ridership



Proposed Alternatives

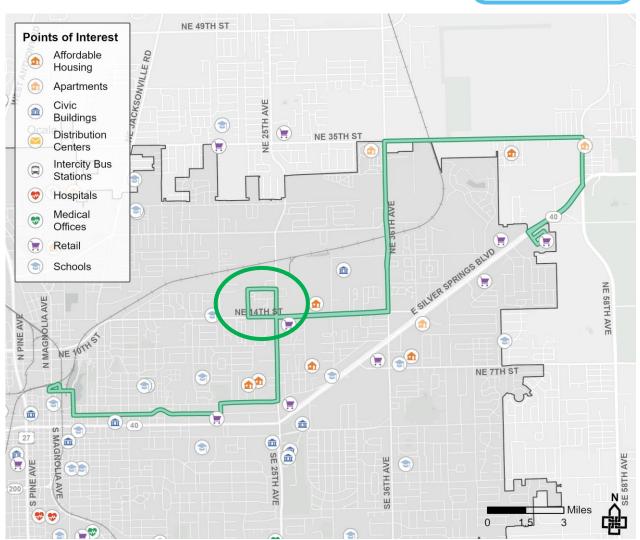
Blue-Green-Orange-Purple



Proposed Improvement

Serve the Florida Center for the Blind with the Green Route instead of the existing Yellow Route A.

Increase frequency on Blue-Green-Orange-Purple interline



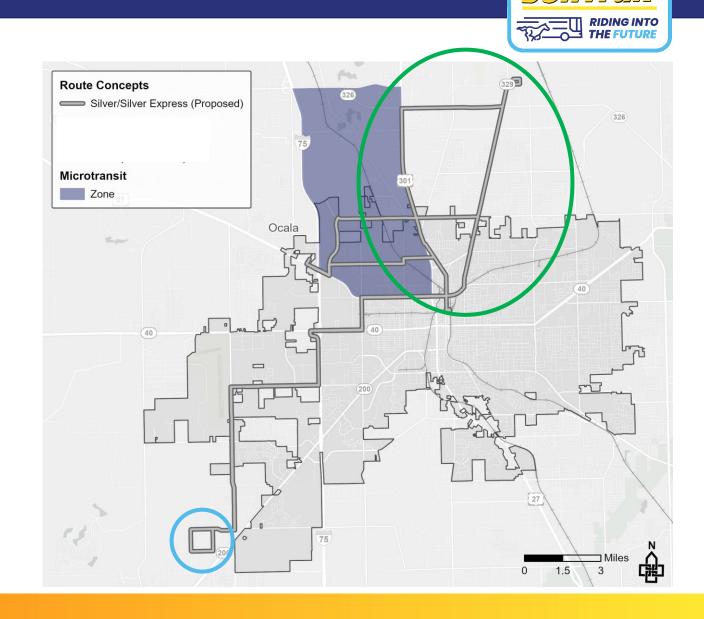
Silver / Silver Express Routes

Proposed Improvement

Change the northernmost stops of the Silver Route to serve the Compassion Food Bank and Landfair Homes on Old US Highway 301 at NE 77th Street.

Extend the Silver Express Route to the upcoming planned developments in the area of SR 200 and SW 60th Avenue.

Replace Silver Route service to the Ocala Greyhound Bus Station with the Northwest Ocala **proposed Microtransit zone**.

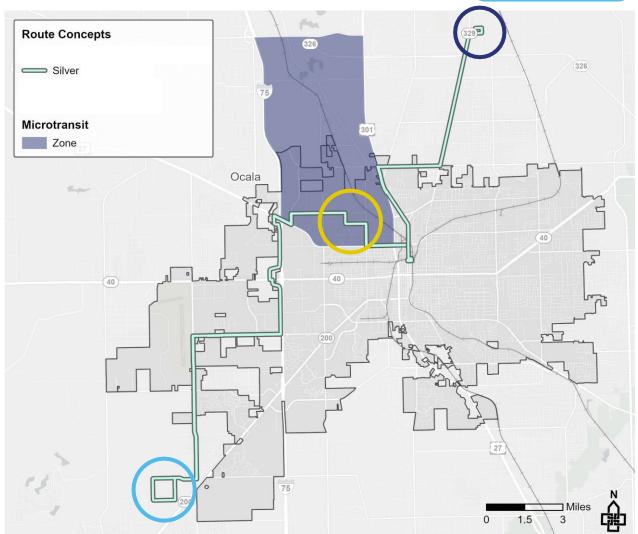


Silver / Silver Express Routes



Proposed Improvement

In the long-term, update and combine the Silver Express and Silver Routes, to serve the upcoming planned developments in the area of SR 200 and SW 60th Avenue, the Mary Sue Rich **Community Center**, Downtown Transit Center, and the Compassion Food bank. This longer-term plan would be based on the success of Microtransit in Northwest Ocala.



Yellow B / Marion Oaks Route

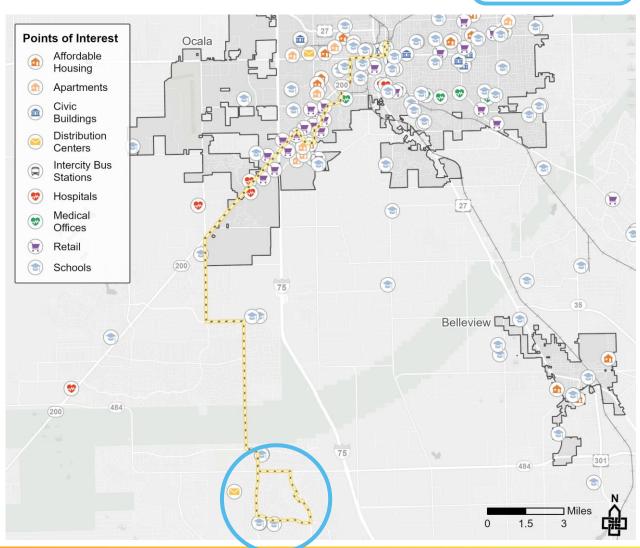


Proposed Improvement

Extend the Yellow B Route to serve

Marion Oaks. This improvement would
provide residents of Marion Oaks with a
connection to Downtown Ocala.

Streamline the Yellow B route to focus more on SR-200



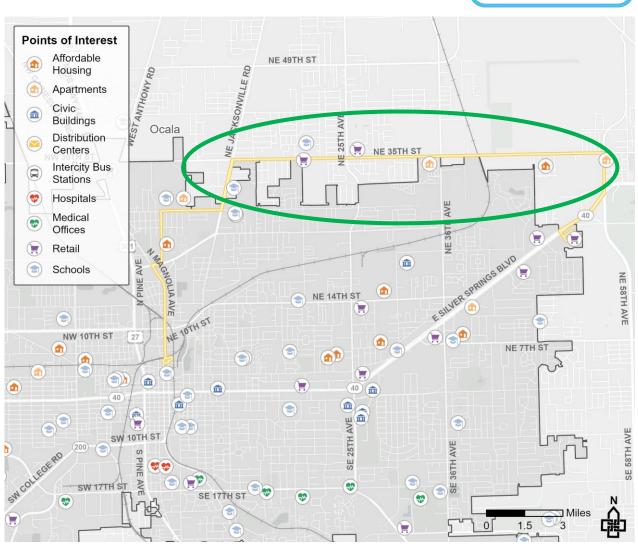
Yellow A Route



Proposed Improvement

Operate Yellow A Route along **NE 35th Street**. Currently the Yellow A Route overlaps with the Green Route on NE
14th Street and the Blue Route on E
Silver Springs Boulevard. This change would focus service on the most popular segments of the Yellow A route.

Increase frequency during peak hour

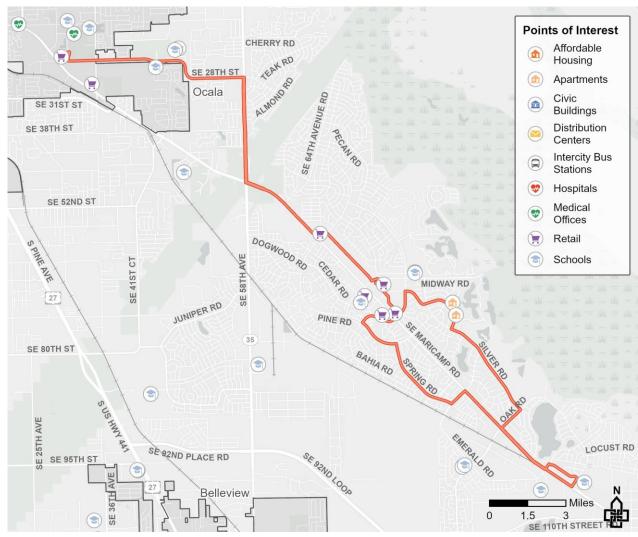


Red Route



Proposed Improvement

Update the Red Route by removing service along SE Maricamp Road between Baseline Road and SE 24th Street. This would make service easier to use and more focused on the most popular segments of the route. Service along SE Maricamp Road would be maintained by the Belleview Route.

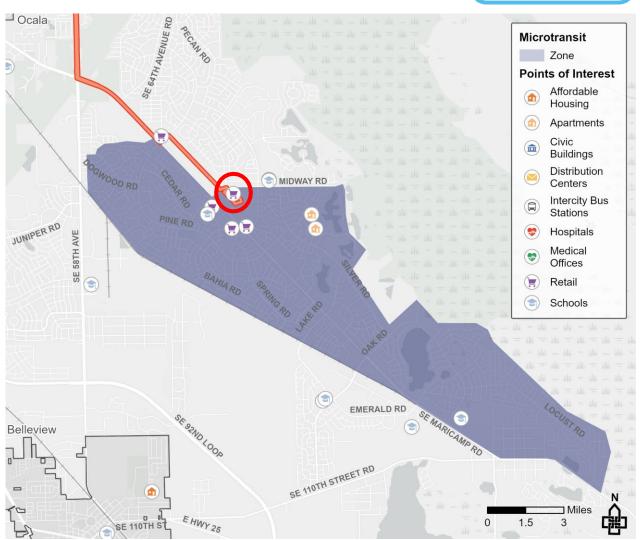


Red Route



Proposed Improvement

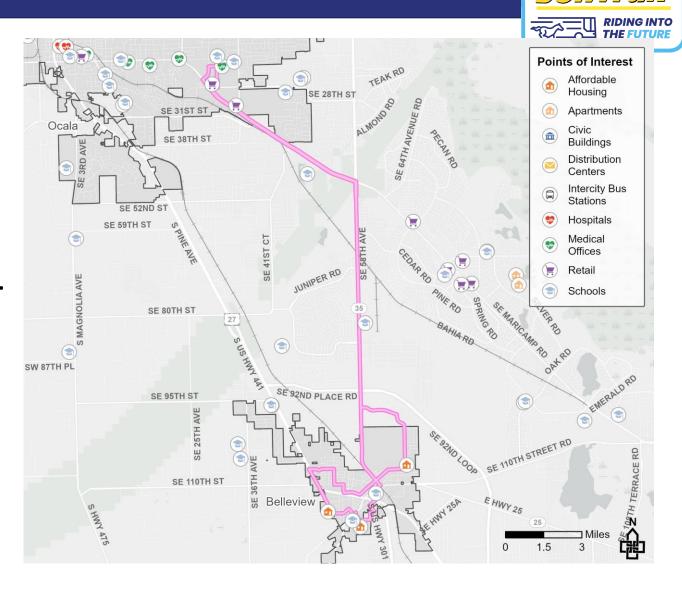
End service on the Red Route at the Silver Springs Shores Walmart, while serving the rest of the existing route with microtransit service. This microtransit area would cover Silver Springs Shores from the Walmart to SE 110th Street, providing transit options to an area with limited pedestrian infrastructure.



Belleview Route

Proposed Improvement

Provide service to Belleview along SE Maricamp Road and SE 58th Avenue, it would connect with the Blue Route at the Health Department Transfer Station. This provides the fast-developing portion of Marion County with access the City of Ocala via transit.



Microtransit



Microtransit is an on-demand transportation service that can be requested by an app and works like Uber or Lyft. Microtransit would provide an option to residents that need transit, but do not have a transit route/stop nearby and helps bring options to areas that are not easily served by the traditional bus routes for various reasons.



Microtransit



Provides service within defined zones and only to/from nearest transit stop.

Microtransit vehicle example:

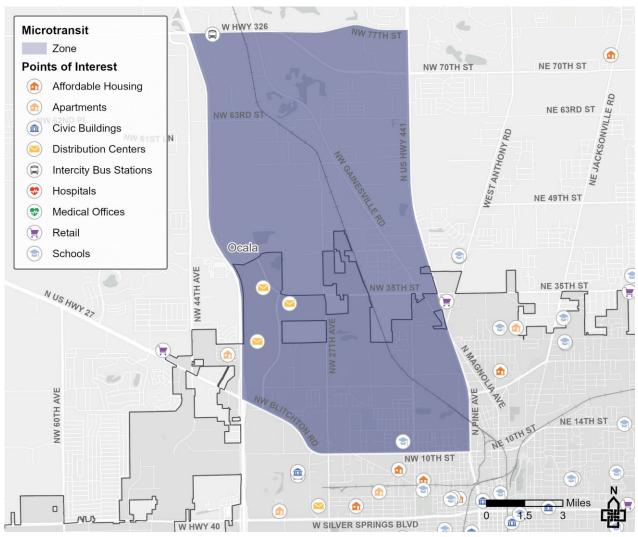


Microtransit



Proposed Improvement

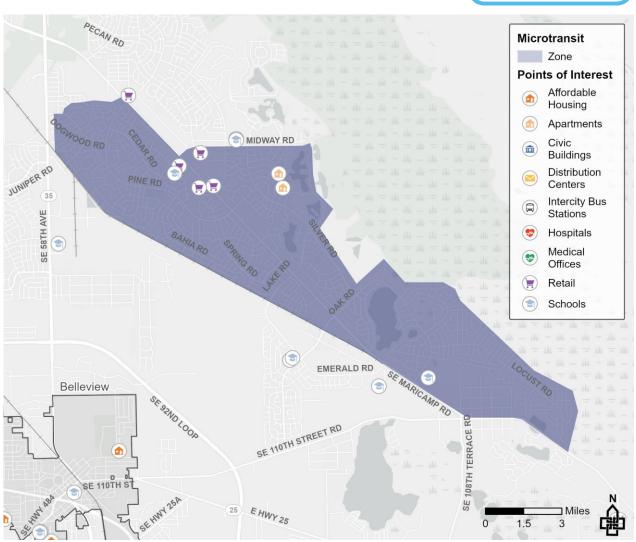
Northwest Ocala Microtransit: Service for area between Highway 326 to the north, I-75 to the west, SR 326 to the south, and US 301/441 to the east. This less-populated microtransit zone would serve to connect residents with jobs at the distribution centers along NW 35th Avenue, as well as with the Ocala Greyhound Bus Station.





Proposed Improvement

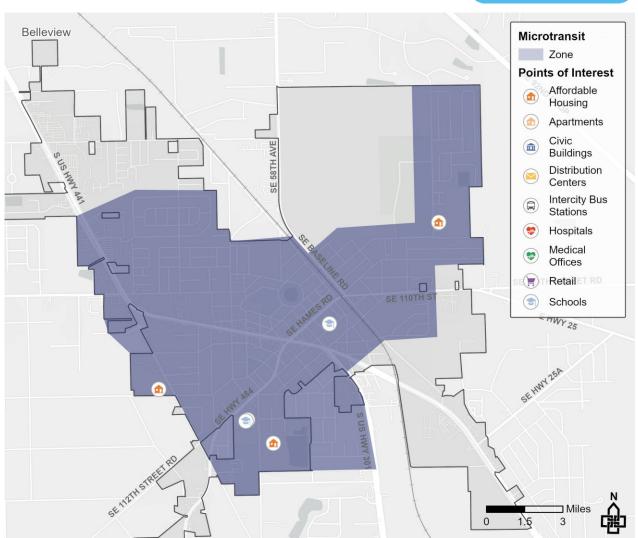
Silver Springs Shores area Microtransit: Service from the Walmart to SE 110th Street, providing transit options to an area with limited pedestrian infrastructure.





Proposed Improvement

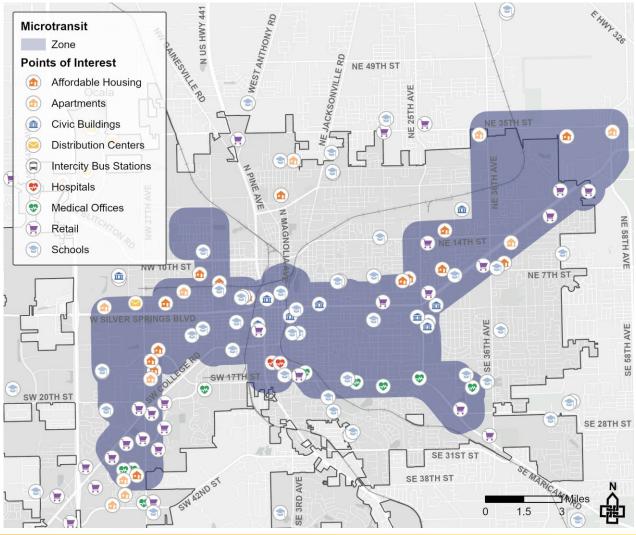
Belleview area Microtransit: Service for the City of Belleview, surrounding neighborhoods, and the Belleview Sports Complex.





Proposed Improvement

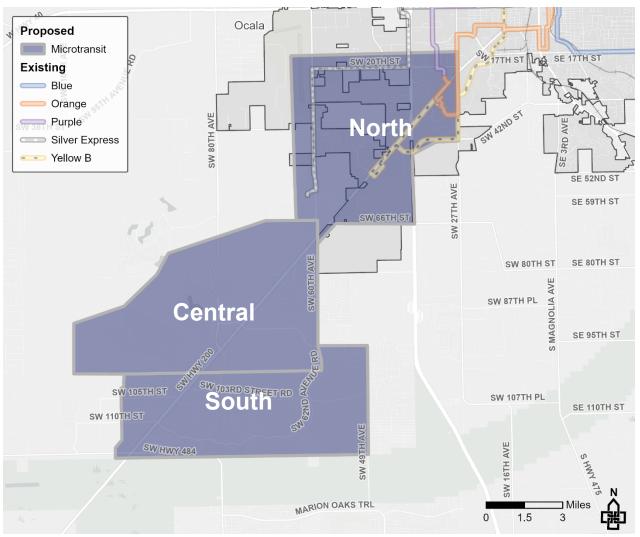
Sunday service Microtransit: Service for the areas served by the Green, Blue, Orange, and Purple routes. This would ensure that SunTran riders along these routes could use transit to meet their transportation needs every day of the week.

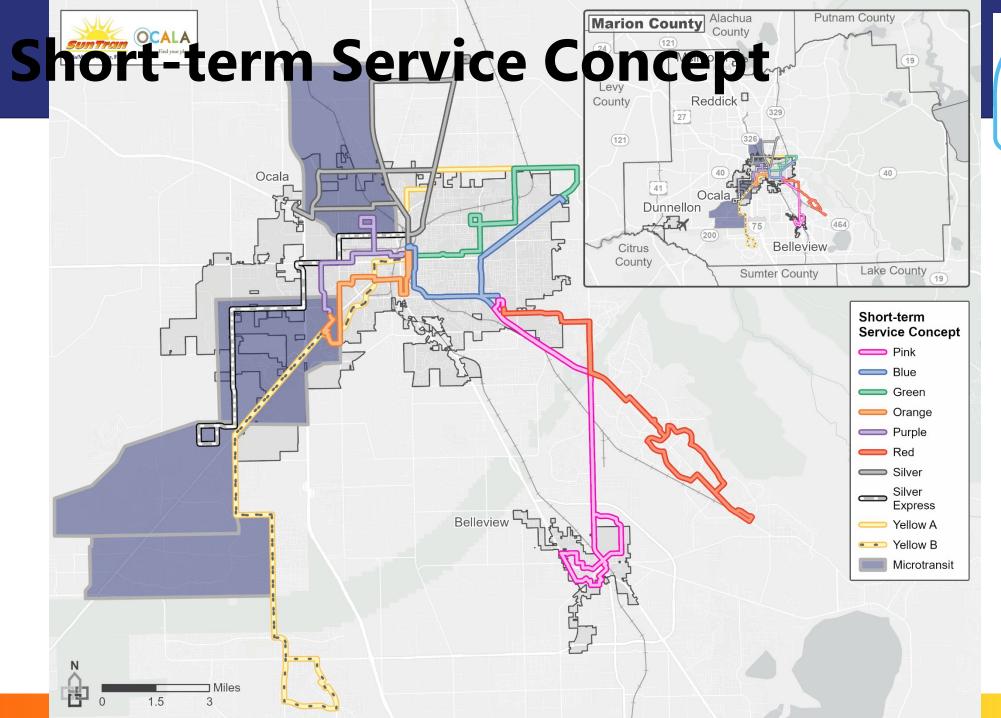




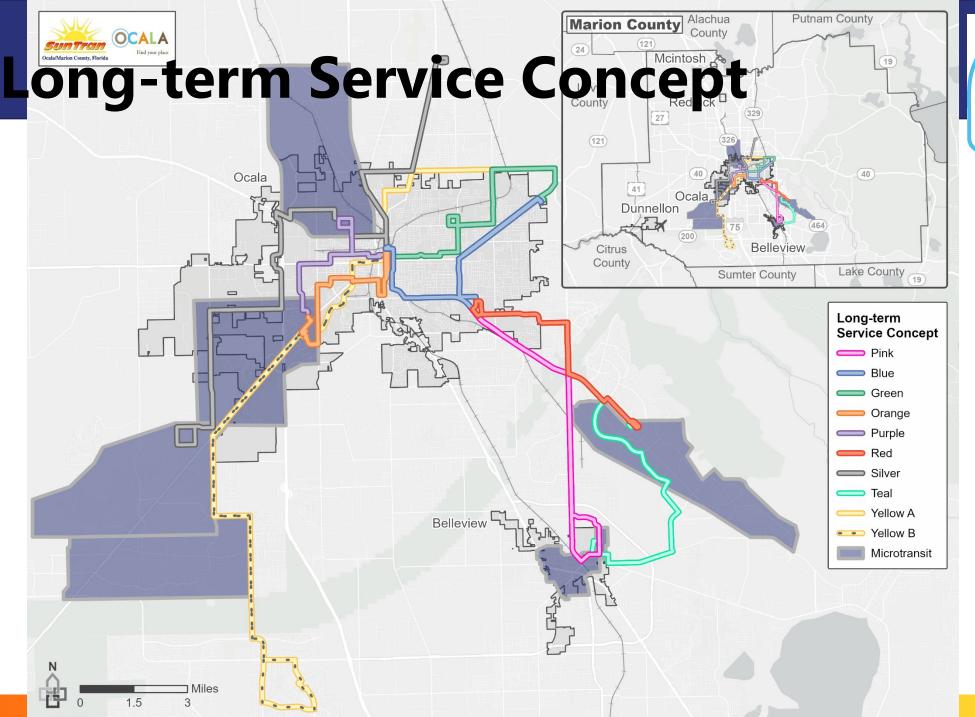
Proposed Improvement

SR-200 Microtransit: Three microtransit services were proposed for areas along the SR 200, namely North, Central, and South. This would ensure that SunTran passengers have access to the larger area along the busiest corridor of Ocala. Also, on top of the world elderly community, which is going to have tremendous developments within the next few years, is served by SR-200 Central Microtransit Area











Final Alternatives Ranking Results¹



Short Term Alternatives

Alternative	Goals & Obj (50%)	Public Input (12.5%)	Equity (12.5%)	Markets (12.5%)	Efficiency (12.5%)	Final Score
Microtransit – Sunday B	88%	100%	100%	100%	100%	92%
Blue-Green-Orange-Purple Interline frequency Imp	100%	73%	75%	90%	37%	84%
Microtransit – Sunday C	88%	100%	49%	100%	69%	84%
Microtransit – Sunday A	88%	100%	66%	63%	70%	81%
Yellow Route Improvement	88%	83%	68%	75%	19%	74%
Silver Route Revamping w/Microtransit	88%	91%	59%	47%	48%	74%
Red Route Streaming	75%	72%	68%	43%	32%	64%
Microtransit – SR 200 North	63%	N/A	51%	56%	69%	61%
Marion Oaks Service	50%	85%	56%	56%	49%	56%
Microtransit – SR 200 South	50%	N/A	50%	45%	43%	48%
Belleview Service	50%	88%	42%	41%	12%	48%
Microtransit – SR 200 Central	38%	N/A	40%	42%	40%	39%

¹ Percentages are relative to other alternatives

Final Alternatives Ranking Results¹



Long Term Alternatives

Alternative	Goals & Obj (50%)	Public Input (12.5%)	Equity (12.5%)	Markets (12.5%)	Efficiency (12.5%)	Final Score
Silver Route – Consolidate	75%	88%	57%	46%	35%	66%
Red Route Shortening plus Microtransit	75%	89%	69%	38%	27%	65%
Blue-Green-Orange-Purple interline frequency Imp	63%	N/A	75%	90%	24%	63%
Belleview Route Shortening plus Microtransit	63%	87%	43%	42%	67%	61%
Yellow B & Marion Oaks Routes – Consolidate	63%	85%	56%	56%	39%	61%
Southeast Crosstown	75%	N/A	60%	40%	14%	56%
Yellow A Route Improvements	63%	N/A	66%	63%	10%	54%

¹ Percentages are relative to other alternatives

Preliminary 2023 – 2027 Year Implementation Plan



Microtransit – Sunday A

Microtransit – Sunday B

2023

Yellow Route improvements

Blue-Green-Orange-Purple improvements

2025

Marion Oaks service

2027

2024

Microtransit – Sunday C Silver Route revamp w/ Microtransit 2026

Red Route streamlining
Belleview service

Thank You!

Todd Hemingson, AICP
Senior Transit Consultant
Todd.Hemingson@hdrinc.com





Technical Advisory Committee (TAC) Meeting

Green Clover Hall 319 SE 26th Terrace, Ocala, FL 34470 3:30 PM

MINUTES

Members Present:

Tyler Burgett
Bob Titterington (arrived at 3:42pm)
Kenneth Odom
Mickey Thomason
Noel Cooper
Loretta Shaffer
Eric Smith
Elton Holland
Troy Slattery

Members Not Present:

Ji Li Dave Herlihy

Others Present:

Rob Balmes Shakayla Irby Liz Mitchell Tyler Burgett, FDOT Alice Giuliani, FDOT Jason Learned, FDOT Jim Wood, Kimley Horn Roger Schmitt

Item 1. Call to Order and Roll Call

Chairman Mickey Thomason called the meeting to order at 3:34pm and Secretary Shakayla Irby called the roll and a quorum was present.

Item 2. Proof of Publication

Secretary Shakayla Irby stated the meeting had been published online to the TPO's website, as well as the City of Ocala, Belleview, Marion County, and Dunnellon's websites on August 2, 2022. The meeting had also been published to the TPOs Facebook and Twitter pages.

<u>Item 3a. Fiscal Years (FY) 2023 to 2027 Transportation Improvement Program (TIP) Roll Forward Amendment</u>

Mr. Balmes presented the Fiscal Years 2023 to 2027 Transportation Improvement Program (TIP) Roll Forward Amendment and said on an annual basis, the TPO worked in coordination with the Florida Department of Transportation (FDOT) to amend the Transportation Improvement Program (TIP) through a roll-forward process. The process was undertaken because in some cases project phases that were programmed in the previous fiscal year (FY) of the prior TIP were not authorized and encumbered by June 30. The projects must then roll-forward to the new FY in July of the FDOT Work Program and also be included in year one (FY 2023) of the TPO's recently adopted TIP. Therefore, a TIP amendment was necessary to ensure full consistency with the FDOT Work Program.

A total of 41 projects (37 prior and 4 current) and \$37,222,430 (\$5,484,923 current) in funding had been proposed to be rolled forward to the FY 2023 to 2027 TIP. Some of the notable projects included:

- SR 40 from East of CR 314 to East of CR 314A (Preliminary Engineering): \$6,857,570
- CR 484 from SW 20th to CR 475A (Construction, Preliminary Engineering, Right of Way): \$78,757 (\$73,757 + \$5,000)
- I-75 (Construction) Resurfacing from Sumter County to SR 200: \$138,300
- I-75 Dynamic Message Signs/ITS (Construction): \$559,945
- SunTran Capital and Operating Fixed Route: \$20,277,171
- SunTran Small Urban Capital: \$2,485,837 (\$1,231,367 + \$470,711 + 783,759)

Mr. Odom made a motion to approve FY 2023 to 2027 TIP Roll Forward Amendment. Ms. Shaffer seconded, and the motion passed unanimously.

Item 4a. 2020 Census Urban Boundaries and Functional Classification Process

Every 10 years following the Census, the Florida Department of Transportation (FDOT) coordinated with Federal Highway Administration (FHWA) and local governments to conduct an update to the Census-designated Urban Boundary and Functional Classification of roadways.

Part of the process involved adjustments, as deemed necessary, prior to being finalized and approved by FHWA.

TAC Meeting Minutes – August 9, 2022 Approved –

At the committee meeting, the FDOT District 5 team, led by Alice Giuliani, provided a presentation on the Urban Boundary and Functional Classification process tied to the 2020 Census.

The presentation provided initial information about the upcoming process for updating functional classifications and urban boundaries.

The presentation also went over the background of the census update and the general schedule.

Urban Areas were revised every 10 years based on population counts from decennial census.

Functional Classifications were reviewed and updated during the same timeframe as urban boundary adjustments.

Urban Boundaries were adjusted by Census Bureau and could be refined further if desired by FHWA and FDOT.

The presentation is attached to pages 6-24 of this set of minutes for reference.

Mr. Odom talked about a gap with the Greenway west of I-75 and that in the past the Census Bureau did not reach that area.

Mr. Wood said that the information would come later in the year when the Census Bureau came out with their adjusted urban boundaries. In the past, TMAs were identified in the population threshold of 200,000 the Ocala Marion TPO was on the path of becoming a TMA but then the guidance changed and approved in April. It is more focused on population using housing unit and development density. By the end of the calendar year the Census Bureau should release the proposed urban boundaries and the Federal Highway Administration (FHWA) along with Florida Department of Transportation (FDOT) would see how to adjust urban boundaries.

Item 5. Consent Agenda

Mr. Odom made a motion to approve the Consent Agenda. Mr. Holland seconded, and the motion passed unanimously.

6. Comments by FDOT

Mr. Tyler Burgett with FDOT provided the committee with an up to date construction report and reminded the committee to refer to www.cflroads.com for construction updates.

Mr. Burgett mentioned that the CR 484 and I-75 Interchange and Roadway Improvements project had started the morning of August 9, 2022.

Mr. Burgett also highlighted the Rehabilitation project on SR 200 and SR 40 started construction in July 2022.

Mr. Titterington inquired about project 439838-1 Resurface US 441 from SR 35 to SR 200 and mentioned that there was a gas station in the area that did not want a midblock.

TAC Meeting Minutes – August 9, 2022 Approved –

Mr. Burgett said that the department had met with the business to resolve the concerns and no changes had been made to the plans.

7. Comments by TPO Staff

Mr. Balmes gave comments and updates to the committee.

Commitment to Zero Safety Action Plan Update: The TPO and consultant team Benesch were in the process of finalizing a draft of the Commitment to Zero Safety Action Plan. The full draft document was anticipated to be released to the public in mid-August. A formal presentation of the draft Action Plan would be made to the committees at the September meetings (September 13). Once the draft was released, a notification would be sent to all committee members. The Action Plan would be available on the project website: https://ocalamariontpo.org/safety-plan.

2045 Long Range Transportation Plan (LRTP) Update: As outlined in May, the adopted 2045 Long Range Transportation Plan (LRTP) may be amended during the five-year cycle in order to add, remove or modify projects in the Cost Feasible and Needs Plan elements. An amendment is a formal revision that would require public review and comment. All changes to the LRTP must also demonstrate fiscal constraint (23 CFR 450.104).

The TPO conducted a 30-day call for 2045 LRTP Amendments on April 18, 2022. The process involved an email notification to all four jurisdictions and Florida Department of Transportation (FDOT). The TPO received a request from Marion County to add four projects to the Unfunded Needs element. Additionally, the TPO received a request from FDOT to add two projects tied directly to the recent state appropriations process (NW 44th Street, Dunnellon Trail).

A 2045 LRTP Amendment Public Hearing was planned to take place at the TPO Board meeting on September 27, 2022. A minimum 30-day public notification would be made in advance of the hearing in late August. The LRTP amendment information would be shared with the committees at the September meetings.

Stop on Red Pop Up Event: Ms. Irby told the committee about the Stop on Red event on August 11th that would help raise awareness about the dangers of red-light running. The event was expected to run from **9 a.m. to 10:30 a.m.** at the intersection of Silver Springs Boulevard (State Road 40) and Pine Avenue (U.S. 441). Officers from Marion County Sheriff's Office and Ocala Police Department will be participating as well.

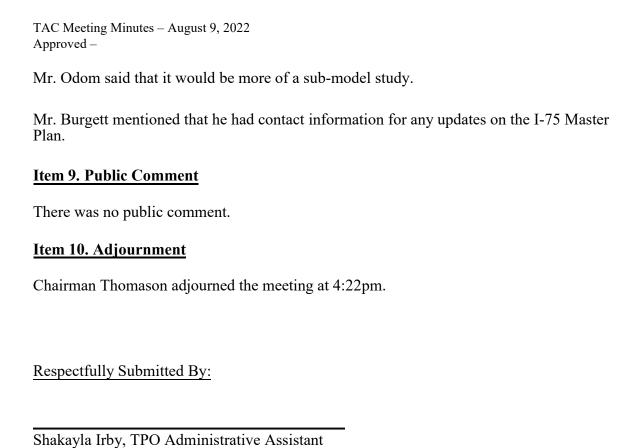
There would be a press conference held from 9:00a.m.to 9:15 a.m. with media presence at the Marion County Clerk of Courts parking lot. Our TPO Chairman Ire Bethea would say a few words on behalf of the TPO during that time and highlighting our Vision Zero efforts at the TPO.

Item 8. Comments by TAC Members

Mr. Odom talked about how the proposed future I-75 Flyover connecting with SW 49th Avenue Road needed to be part of future planning considerations and conversations.

Mr. Holland said he believed that a study would be completed within the I-75 Master Plan framework.

Mr. Balmes asked if Mr. Odom was referring to a sub-area study.



District Five Functional Classification and Urban Boundary Update Process

August 9, 2022



Why this presentation?

- Provide initial information about upcoming process for updating:
 - ✓ Functional Classifications
 - ✓ Urban Boundaries
- Initiate multi-year coordination effort between D5 and MPOs



Presentation At-a-Glance

Background

- Census Update
- Functional Classification
- Urban Boundary

General Schedule

- Key Timeframes
- Current Status

Update Process

- Key Players
- MPO Point of Contact
- Key Considerations





- Urban Areas are revised every 10 years based on population counts from decennial census
- Functional Classifications are reviewed and updated during the same timeframe as urban boundary adjustments
- Urban Boundaries are adjusted by Census Bureau and can be refined further if desired by FHWA and FDOT



Functional Classification

- Method to assign public roadways into classifications according to the character of service they provide in relation to the total roadway network
- Hierarchy of classifications

Roadway purpose can range from **neighborhood streets** serving local trips to **interstates** that support long-distance movement of people and goods

Access and Mobility are central considerations



Functional Classification Categories

URBAN OR RURAL

Principal Arterial - Interstate

Principal Arterial - Other Freeways & Expressways

Principal Arterial - Other

Minor Arterial

Major Collector

Minor Collector

Local

EXAMPLES

I-75

FL Turnpike

Silver Springs Blvd., SW College Rd.

SW 17th St., SE 31st St.

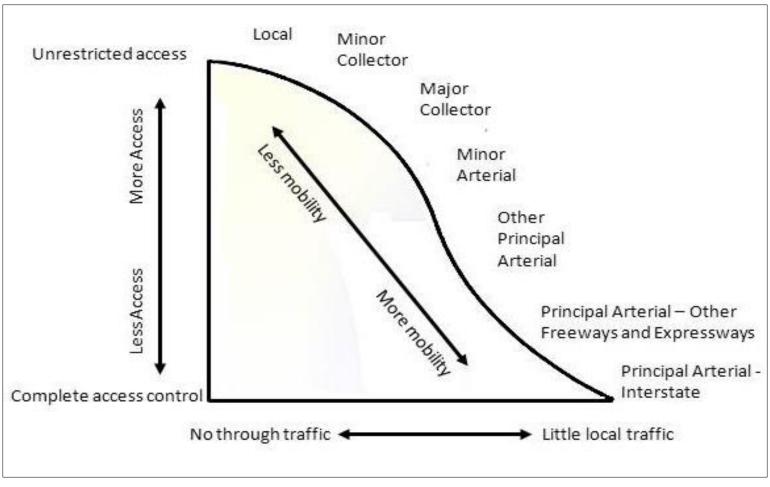
E Ft. King St., NE 35th St.

N Magnolia Ave., SE 24th St.

SE 5th St, SW 23rd Ave.



Functional Classification: Mobility vs. Accessibility



Source: FHWA

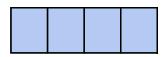


Comparing to FHWA Ranges

Percent Mileage by Urban Classification

		0	1 2	3	4	5	6	7	8 9	9 10	0 11	12	13	14	15	16	17	18	19	20	60	61	62	63 (64 6	65 6	6 6	7 68	69	70	71	72	73	74	<i>75</i>	76	77 7	78	79	80 8	1 82	2 83	3 84	85
Principal Arterial Inter	state		X																																									
Principal Arterial Expr	essway		X																																									
Other Principal Arteria	al					X																																						
Minor Arterial						X																																						
Major Collector								X																																				
Minor Collector					X																																							
Local																																					X							

FHWA Range for Urban States



District Percentage X

Observations:

- Low Minor Arterials
- **Low Minor Collectors**
- High Locals



Application of Functional Classification (FC)

- FC can be considered in prioritization
- FC can be considered in roadway design along with other considerations like context classification
- FC defines data collected for performance management
- FC determines **funding eligibility** from certain sources
 - Example FEMA emergency response funding



Urban Boundaries


The line distinguishing defined urban areas from rural areas

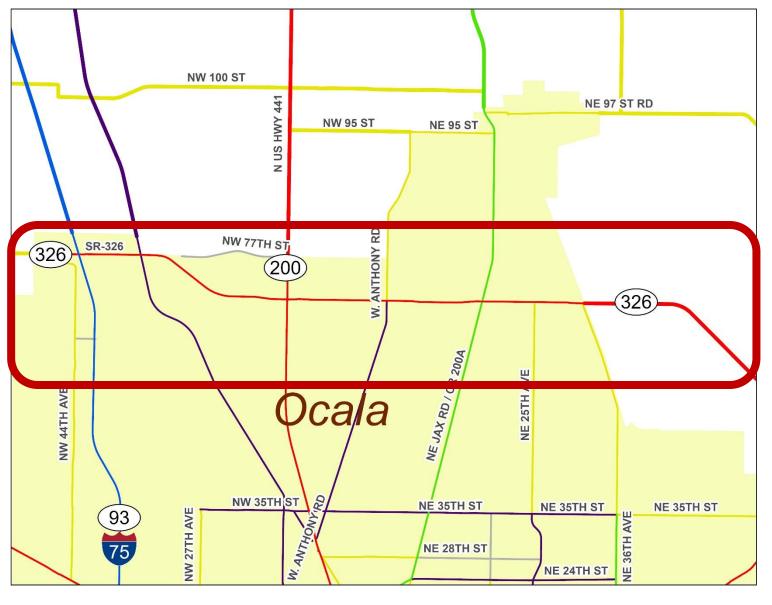
Approach is evolving with new 2020 Census Bureau criteria

Moving from census tract and block population density to housing unit and development density



Urban Boundaries and Functional Classification





Urban Boundaries

Federal-Aid Highway System Funding

Yes	Yes
Yes	Yes
Yes	No
No	No
	Yes Yes Yes Yes Yes



2022-2025: Coordinate D5 Functional Classification review and 2020 Urban Boundary adjustments

Winter 2022: US Census Bureau releases finalized 2020 Urban Areas

Winter 2022/Spring 2023: USDOT designates Transportation Management Area (TMAs)



2022-2025: Coordinate D5 Functional Classification review and 2020 Urban Boundary adjustments

- Functional Classification Update
 - MPO/TPO Presentations
 - Outreach to Local Governments
 - MPO/TPO Presentations for Board Approval
- Urban Boundary Update
 - MPO/TPO Outreach
 - MPO/TPO Presentations for Board Approval



Current Activities

Initial Presentations to MPO Committees

Ocala Marion TPO August 9

Lake~Sumter MPO August 10

River to Sea TPO August 16

MetroPlan Orlando August 24, 26, September 8

Space Coast TPO September 6

- Quality Control (QC) review of Functional Classification data
 - New roadways
 - Modifications
 - Other changes



Key Players in Approval Process

- FHWA
 - Signatory
- FDOT Transportation Data and Analytics (TDA) Office
 - Coordinate between districts and FHWA
- FDOT D5
 - Signatory
- MPOs/TPOs
 - Signatory



FDOT D5 Contact

Alice Giuliani, Planning Project Manager

386-943-5247

Alice.Giuliani@dot.state.fl.us

MPO Contact

Rob Balmes, Director

352-438-2630

Rob.Balmes@marionfl.org



Final Considerations

- This is the initial outreach
- These are important processes
- Your participation will be important





RON DESANTIS GOVERNOR

719 S. Woodland Boulevard DeLand, Florida 32720-6834

JARED W. PERDUE, P.E. SECRETARY

Ocala/Marion County Project Status Update as of August 31, 2022

The following is a brief status update on major FDOT road construction projects in Marion County as of the August 31, 2022, cutoff. The next cutoff date is September 30, 2022. Information is also available on www.cflroads.com. For questions, please contact Anna Taylor at 386-943-5499 or via email at Anna.Taylor@dot.state.fl.us.

MARION COUNTY

Upcoming Projects:

C.R. 484 and I-75 Interchange and Roadway Improvements (FDOT Financial Information Numbers 443170-1 & 433651-1)

- Contract: T5597
- Contractor: Anderson Columbia Co., Inc.
- Estimated Start: Originally September 2022 but has been moved to January 2022
- Preconstruction conference was August 9, 2022, at 11:00 A.M. via Microsoft Teams.
- Contract amount: 41.3 million
- Estimated Completion: Winter 2024
- Outreach began the week of August 1, 2022
- The purpose of this project is to resurface I-75 from the Sumter County line to S.R. 200.and improve safety and traffic flow. Improvements include additional turn lanes and turn lane extensions at both the County Road (C.R.) 484 and Interstate 75 (I-75) interchange and the C.R. 484 and C.R. 475A intersection, reconstruction of the westbound through lanes, and modification of the existing I-75 bridge to accommodate the widening.

I-75 at NW 49th Street Interchange (FDOT Financial Information Numbers 435209-1)

- Contract: Not assigned yet
- Contractor:
- Public meeting held August 25, 2022
- Contract amount: 59.3 million
- Estimated start: Fall 2024
- Estimated completion: Winter 2027
- The project proposes to construct a Diverging Diamond Interchange. This innovative
 design helps to enhance safety and improve efficiency at the interchange by removing
 the need for traffic to make left turns in front of oncoming traffic.

Marion County ITS Operational Improvements (FDOT Financial information number 436361-1)

- Contract E59A4
- Contractor:
- Preconstruction meeting held August 18, 2022
- Contract amount: 27 million
 Estimated start: Summer 2022
 Estimated completion: Fall 2023
- The operational improvements consist of ITS network upgrades—including wireless communication equipment, fiber optic cable, and fiber optic communication equipment to enhance Marion County's regional ITS network.

S.R. 40 Intersection Improvements (FDOT Financial Information Numbers 433661-1 & 445800-1)

- Contract: T5747
- Contractor: CW Roberts Contracting, Inc.
- Received Notice to Proceed July 29, 2022/Estimated Start: Fall 2022
- Contract amount:
- Estimated Completion: Winter 2022
- The traffic signals at the intersections will be upgraded and the roadway will be repaved. Adding a 7-foot-wide buffered bike lane and new pedestrian crosswalk will be added.
- Waiting to receive a preconstruction conference invite. The email list is currently being put
 together for the meeting. If outreach is needed for this project, I will let the businesses and
 public know what to expect. This is estimated to be a 90-day project.

SE Abshire Boulevard (U.S. 27/U.S. 301/U.S. 441) and Hames Road (FDOT Financial Information Number 445701-1)

- Contract: Unknown
- Contractor:
- Contract amount:
- Estimated start: Winter 2022
- Estimated completion: Fall 2023
- Letting date: September 28, 2022
- The project proposes to create left turn lanes in each direction on SE Abshier Boulevard west of Hames Road with a raised concrete traffic separator in the middle. The free flow right turn lane from westbound SE Hames Road to northbound SE Abshier Boulevard will also be replaced with a new right turn lane that will be controlled by the traffic signal. The traffic signals will be reconstructed and upgraded with new signal poles. Other planned safety improvements include adding buffered bicycle lanes along SE Abshier Boulevard, realigning the crosswalks, upgrading intersection lighting, constructing a new sidewalk to fill in gaps, and reconstructing curb ramps to comply with current Americans with Disabilities (ADA) standards.

Current Projects:

Mill and resurface U.S. 441 from County Road 25A in Ocala north 8.8 miles to the U.S. 441/301 split. (FDOT Financial Information Number 441136-1)

• Contract: T5705

• Contractor: Anderson Columbia Inc.

Construction cost: \$15.4 million

• Estimated Start: Fall 2021

• Estimated Completion: Fall 2022

• Project Cost: \$15.4 million

- Lane closures: daytime -L1 & L2 grouting sink hole -between 100th ST and 117th ST southbound nighttime-R1 & L1(NB & SB inside Lanes) median drainage improvements, median grade work, and undercutting.
- · Four crews working actively at night.
- A stakeholder concern has been rectified. Horse trailers were unable to make the turn on NW 117th Street. To mitigate the concern for the side street on NW 117th street, it has been approved to make changes to the original plans and add a 4 ft widening with OBG 03 (type B-12.5 @ 4.00") and 1-1/2" of SP Structural Course TL-D PG 76-22. We will also be resurfacing the driveway with 1-1/2" SP TL-D PG 76-22 and add 2x "no parking signs" in the outside RT grassed shoulder. Stakeholder is very pleased.

Resurface U.S. 441 from State Road 35 (SE Baseline Road) to State Road 200 (FDOT Financial Information Number 439238-1)

Contract: T5675

Contractor: C.W. Roberts Contracting, Inc.

Construction cost: \$15.7 millionEstimated Start: Winter 2021

• Estimated Completion: Winter 2022

• Lane closure: Outside lanes at CSX bridge for guardrail. Anticipated completion/removal of wall by 9/2/22

Bridge Rehabilitation SR 200 and SR 40 (FDOT Financial Information Number 447137-1)

Contract: E58A8

Contractor: M&J Construction Company

Estimated Start: Summer 2022Estimated Completion: Fall 2022

 This is a maintenance project that includes bridge epoxy overlay and joint rehabilitation for SR 200, Bridges 360059 & 360044 and SR 40, Bridge 360055.



TO: Committee Members

FROM: Rob Balmes, Director

RE: Commitment to Zero Update – Draft Safety Action Plan

Summary

The draft of the Commitment to Zero Safety Action Plan will be released for a 30-day public review on September 20, 2022. A presentation of the draft Action Plan will be provided by the TPO's consultant Benesch to the TPO Board on September 27.

A formal presentation will be provided by Benesch to the TAC and CAC at the November 8 meetings. The TPO Board will then be requested to adopt the Safety Action Plan at the regularly scheduled meeting on November 29.

A notification will be sent to all committee members on September 20. The Action Plan will available on the project website: https://ocalamariontpo.org/safety-plan

If you have any questions, please contact me at: 438-2631.